Wirral Council Empty Homes Task 2 Report

Issue | 9 January 2020

This report takes into account the particular instructions and requirements of our client.

It is not intended for and should not be relied upon by any third party and no responsibility is undertaken to any third party.

Job number 270539-03

Ove Arup & Partners Ltd 6th Floor 3 Piccadilly Place Manchester M1 3BN United Kingdom www.arup.com

ARUP

Document verification

ARUP

		nes		Job number
				270539-03
Document title		Task 2 Report		File reference
ef				
Date	Filename			
Draft 1 4 Sep De 2019		First draft		
		Prepared by	Checked by	Approved by
	Name	Emilly Kitching		
	Signature	Emily hitching.		
4 th October	Filename Description			
		Prepared by	Checked by	Approved by
	Name	Emilly Kitching	Marc Watterson	
	Signature	Emily hitchig	MWat	
7 th Nov	Filename		•	•
	Description	Third Draft		
		Prepared by	Checked by	Approved by
	Name	Emilly Kitching	Marc Watterson	Jane Healey Brown
	Signature	Emily kitching.	MWat	Frugh
9 th Jan	Filename			
	Description	Issue		
		Prepared by	Checked by	Approved by
	Name	Emilly Kitching	Marc Watterson	Jane Healey Brown
	Signature	Emily hitching.	MiDat	Fhurth
	4 Sep 2019 4 th October 7 th Nov	ef Date Filename A Sep 2019 A Sep 2019 Description Signature Ath October Filename Description Signature Ath Name Description Filename Description Aname Description Filename Description Aname Description Filename Description Aname Description	f Image Date Filename 4 Sep Description First draft 2019 Image Prepared by Image Emilly Kitching Image Emily Kitching Image Signature Image Prepared by Image Emily Kitching Image Image Image Image <td>f Image: state in the s</td>	f Image: state in the s

| Issue | 9 January 2020

Contents

			Page
1	Overv	iew	1
	1.1	Introduction	1
	1.2	Report Structure	2
	1.3	Key Findings	3
2	Introd	uction	4
3	Policy	r, Guidance and Case Law	6
	3.2	National Planning Policy Framework	6
	3.3	National Planning Policy Guidance	9
	3.4	Precedents	10
	3.5	Case Study 1 – Royal Borough of Kensington and Chelsea	10
	3.6	Case Study 2 – Borough of Barrow in Furness	13
	3.7	Case Study 3 – East Lindsey Council	16
	3.8	Case Study 4 – Birmingham City Council	17
	3.9	Additional Case Studies	20
	3.10	Case Law	21
	3.11	Summary of Findings	21
4		sis of Past Monitoring of Empty Homes, Windfalls II Housing Delivery Rates in Wirral	and 23
	4.2	Empty Homes within Wirral	23
	4.3	Potential for Double Counting in Existing Record	
		Keeping	25
	4.4	Summary of Findings	28
5	Empty	Homes as part of the Housing Supply in Wirral	30
	5.1	Justification	30
	5.2	Methodology	31
	5.3	Recommendation	35
	5.4	Local Plan Policy	36
	5.5	Summary of Findings	38
6	Implic	ations for Regulation 18 Consultation	39

Appendices

Appendix A

Empty homes brought back into use 2011/12 to 2018/19

Appendix B

Past Housing Delivery Potential for Double Counting Analysis 2011/12 to 2018/19

Appendix C

Past Windfall Delivery Potential for Double Counting Analysis 2011/12 to 2018/19

Appendix D

Past Demolitions Potential for Double Counting Analysis 2011/12 to 2018/19

Appendix E

Future Housing Trajectory Potential for Double Counting Analysis 2020 to 2035

1 Overview

1.1 Introduction

- 1.1.1 Ove Arup and Partners (Arup) has been appointed to provide planning policy support for Wirral Council in relation to their Regulation 18 consultation. This paper has been prepared in support of Task 2 'Empty Homes Housing Supply Methodology'.
- 1.1.2 The Task 1 report explored the Council's current strategies in place to bring back homes into active residential use and analysed the Council's draft 2017 SHLAA methodology, consultation responses from the 2016 SHMA and SHLAA as well as the 2018 Development Options Review, the Council's current housing trajectory and windfall approach. The report also examined the surrounding local authorities' approaches to reducing the number of empty homes. The report concluded that there is precedent to include empty homes within housing trajectories but that further work is required to outline a robust methodology for doing so for Wirral Council.
- 1.1.3 The Task 2 report builds on the research within the Task 1 report. This Task 2 report sets out a review of current policy and develops the precedent for including empty homes as part of housing supplies with supporting case studies.
- 1.1.4 The report also analyses Wirral's current position in terms of empty homes, windfall and overall housing delivery, in addition to addressing the issue of the potential for double counting within existing delivery records, which are currently held for different monitoring purposes and if an allowance for empty homes was also to be included in the emerging Local Plan. The report then outlines the justification and proposed methodology for including empty homes within the housing supply within the Wirral Local Plan.
- 1.1.5 This paper will be published for public comment alongside the Regulation 18 Local Plan.

1.2 Report Structure

- 1.2.1 This paper comprises 6 sections to outline a methodology to include empty homes within the Council's overall housing supply:
- 1.2.2 Section 2 introduces the topic of empty homes, building on the Task 1 report, to outline their potential role in contributing to the Council's overall housing supply within the Plan period
- 1.2.3 Section 3 reviews national policy, guidance, case law and the current precedent for including empty homes within housing supplies
- 1.2.4 Section 4 analyses Wirral's current delivery rates of bringing empty homes back into use and overall housing delivery over the past 10 years. It also reports on the issue of the potential for double counting within existing monitoring records, if an allowance for empty homes was to be included in the emerging Local Plan.
- 1.2.5 Section 5 outlines the potential justification for including empty homes as part of the land supply in the emerging Local Plan and a proposed methodology for doing so
- 1.2.6 Section 6 outlines the implications for the upcoming Regulation 18 consultation and the potential role of empty homes within the Local Plan's future housing supply

1.3 Key Findings

- 1.3.1 There has been substantial progress to reduce the number of total empty homes and long-term empty homes within Wirral over the past decade. There is justification for including empty homes as part of the Local Plan's housing supply, with consistent evidence in the delivery of empty homes brought back into use over the past 10 years. This excellent past delivery has shown to be key in the case studies explored within this report.
- 1.3.2 Three potential options have been proposed with the potential to contribute between 1,125 and 1,425 empty homes brought back into use across the Plan period which we advise could be added to the overall housing supply in the emerging Local Plan (Table 1).

Table 1:	Proposed Options for Empty Homes to be included within the Local
Plan Hous	sing Trajectory

Option	2020 - 2025	2025 – 2030	2030 – 2035	Total Number of Empty Homes Brought Back into Use
1 Consistent Number (Low)	375 homes 75 homes per annum	375 homes 75 homes per annum	375 homes 75 homes per annum	1,125 homes
2 Consistent Number (High)	475 homes 95 homes per annum	475 homes 95 homes per annum	475 homes 95 homes per annum	1,425 homes
3 Phased Approach (Reducing)	500 homes 100 homes per annum	450 homes 90 homes per annum	400 homes 80 homes per annum	1,350 homes

2 Introduction

- 2.1.1 A contribution from empty homes is not currently included in Wirral Council's calculations of its future housing land supply but the Council wishes to know whether it can now do so, on the basis of national policy and guidance and seeks advice on how best this can be achieved.
- 2.1.2 This report builds on the work which was conducted earlier in the year in the Task 1 report, which explored the current extent of empty homes within Wirral and the Council's current proactive approach to addressing the number of empty homes, which currently includes empty homes premiums, empty property grants and initiatives funded as part their corporate Housing Strategy.
- 2.1.3 The Task 1 report then explored consultation responses to the 2017 Strategic Housing Land Availability Assessment (SHLAA) draft methodology consultation; on the 2016 SHLAA and Strategic Housing Market Assessment (SHMA); and on the 2018 Development Options Review consultation. The report also reviewed the Council's current windfall approach and examined the surrounding local authorities' approaches to the management of empty homes.
- 2.1.4 This Task 2 report has found that with the support of national policy and guidance and the precedent set in other recently adopted Local Plans, that empty homes can be included within a local plan housing supply. Different approaches have been taken in case studies, with specific Local Plan policies or inclusion in a SHLAA and a clear source of supply required to justify their inclusion. The issue of empty homes must, however, be addressed in compliance with NPPG.
- 2.1.5 There has been substantial progress to reduce the total number of empty homes and long-term empty homes within Wirral over the past decade. Existing records of past delivery including windfalls and past and future housing delivery have therefore been analysed and checked. It was found that in some cases dwellings had been included in more than one set of records

held by different sections in the Council, particularly where their reuse had also required planning permission to be granted.

- 2.1.6 To avoid the future potential risk of double counting, we advise that more rigorous cross-referencing needs to be undertaken if the contribution from empty homes is to be consistently and robustly recorded as the basis for future policy and monitoring. The Council must also ensure that empty homes are kept separate from and not duplicated by normal completions records and are clearly treated separately in future SHLAA and land supply calculations. The total number of long term empty homes will also need to be separated from Wirral's overall dwelling count.
- 2.1.7 Overall, we have found that there is a justification for including a contribution from empty homes as part of the Local Plan housing supply, based on both consistent evidence in the delivery of empty homes brought back into use over the past 10 years and on a future commitment in both policy and practice in future years.
- 2.1.8 The methodology we propose sets out three potential options with the potential to contribute between 1,125 and 1,425 empty homes to the overall housing supply over the Plan period. While a local plan policy is proposed, we have found that its inclusion is not mandatory and that an appropriate strategy can alone be sufficient, as demonstrated by the different approaches identified in the case studies explored.

3 Policy, Guidance and Case Law

3.1.1 An analysis of current policy, guidance and precedent within the planning system has been undertaken to provide a breakdown of the current role of empty homes within housing supplies.

3.2 National Planning Policy Framework

3.2.1 A review of the National Planning Policy Framework (NPPF) has been undertaken to ensure the proposed methodology is policy compliant. The most relevant paragraphs of the NPPF¹ are outlined below (Table 2).

Para	Policy text	Summary
67	Strategic policy-making authorities should have a clear understanding of the land available in their area through the preparation of a strategic housing land availability assessment. From this, planning policies should identify a sufficient supply and mix of sites, taking into account their availability, suitability and likely economic viability. Planning policies should identify a supply of: a) specific, deliverable sites for years one to five of the plan period and b) specific, developable sites or broad locations for growth, for years 6-10 and, where possible, for years 11-15 of the plan.	Describes the requirement for a SHLAA to set out specific, deliverable sites for a range of plan periods between one and 15 years
68	Small and medium sized sites can make an important contribution to meeting the housing requirement of an area, and are often built-out relatively quickly. To promote the development of a good mix of sites local planning authorities should: a) identify, through the development plan and brownfield registers, land to accommodate at least 10% of their housing requirement on sites no larger than one hectare; unless it can be shown,	Describes the importance of a diverse mix of sites. Para 68 states a preferred percentage of small site sizes.

¹NPPF.Source:<u>https://assets.publishing.service.gov.uk/government/uploads/system/uploa</u> <u>ds/attachment_data/file/810197/NPPF_Feb_2019_revised.pdf</u>

| Issue | 9 January 2020 VIGLOBALEUROPEMANCHESTERUGBS/27000/270539-00 WIRRAL PLANNING POLICY SUPPORT/03 EMPTY HOMES/TASK 2/REPORT/TASK 2 REPORT DRAFT FOR ISSUE WITH APPENDICES ISSUE DOCX

	through the preparation of relevant plan policies, that there are strong reasons why this 10% target cannot be achieved;	
70	Where an allowance is to be made for windfall sites as part of anticipated supply, there should be compelling evidence that they will provide a reliable source of supply. Any allowance should be realistic having regard to the strategic housing land availability assessment, historic windfall delivery rates and expected future trends. Plans should consider the case for setting out policies to resist inappropriate development of residential gardens, for example where development would cause harm to the local area.	Seeks to achieve clarity on windfall sites and reliable evidence for the allowance made.
117	Planning policies and decisions should promote an effective use of land in meeting the need for homes and other uses, while safeguarding and improving the environment and ensuring safe and healthy living conditions. Strategic policies should set out a clear strategy for accommodating objectively assessed needs, in a way that makes as much use as possible of previously-developed or 'brownfield' land.	Seeks to promote the effective use of land whilst safeguarding the environment and public health. Promotes the use of previously developed land.
118	d) promote and support the development of under-utilised land and buildings, especially if this would help to meet identified needs for housing where land supply is constrained and available sites could be used more effectively (for example converting space above shops, and building on or above service yards, car parks, lock-ups and railway infrastructure) ⁴⁵ ; and	Promotes the use of underutilised land and buildings in areas of poor land supply. Seeks to identify and bring empty homes back into use.
	Footnote 45: 45 As part of this approach, <u>plans and</u> <u>decisions should support efforts to</u> <u>identify and bring back into residential</u> <u>use empty homes</u> and other buildings, supported by the use of compulsory purchase powers where appropriate.	

119	Local planning authorities, and other plan-making bodies, should take a proactive role in identifying and helping to bring forward land that may be suitable for meeting development needs, including suitable sites on brownfield registers or held in public ownership, using the full range of powers available to them. This should include identifying opportunities to facilitate land assembly, supported where necessary by compulsory purchase powers, where this can help to bring more land forward for meeting development needs and/or secure better development outcomes."	Promotes a range of measures to bring forward land to meet development needs, including compulsory purchase.
137	 Before concluding that exceptional circumstances exist to justify changes to Green Belt boundaries, the strategic policy-making authority should be able to demonstrate that it has examined fully all other reasonable options for meeting its identified need for development. This will be assessed through the examination of its strategic policies, which will take into account the preceding paragraph, and whether the strategy: a) makes as much use as possible of suitable brownfield sites and underutilised land; b) optimises the density of development in line with the policies in chapter 11 of this Framework, including whether policies promote a significant uplift in minimum density standards in town and city centres and other locations well served by public transport; and 	To justify any changes to the Green Belt, exceptional circumstances need to exist with the local authority demonstrating they have considered all other reasonable options for meeting its identified need for development. Therefore, all options of using brownfield sites, underutilised land and optimising density in areas well served by public transport need to be taken into account and fully utilised in the housing supply.

National Planning Policy Guidance 3.3

The National Planning Policy Guidance (NPPG)² has also been 3.3.1 reviewed to ensure the proposed methodology is compliant with national guidance. The most relevant paragraphs of the NPPG are outlined below (Table 3).

nts as a completion? rposes of calculating 5 supply, housing ns include new build conversions, changes I demolitions and ments. Completions <u>net figures</u> , so should	Completions include new build dwellings, conversions, changes of use, demolitions and redevelopments.
demolitions. late: 22 July 2019	
uded as a contribution tions it would be for the o ensure that empty d not already been	To include empty homes as completions, the proposed methodology needs to be ensure that dwellings have not been double counted within the existing dwelling stock.
(o ensure that empty d not already been s part of the existing wellings to avoid double

Table 3: **NPPG Review**

² NPPG. Source: <u>https://www.gov.uk/government/collections/planning-practice-guidance</u> | Issue | 9 January 2020

3.4 **Precedents**

3.4.1 A variety of case studies have been explored to understand the current precedents for including the reuse of empty homes in the future housing supply across England. These case studies include approaches which have recently been consulted on, found sound or adopted within the past two years across England.

3.5 Case Study 1 – Royal Borough of Kensington and Chelsea

- 3.5.1 Kensington and Chelsea's Local Plan was found sound in July 2019 and was adopted on the 11th September 2019 with an allowance of 46 dwellings per year from long term vacant units returning to use, forming part of the Council's five-year housing land supply. This approach was outlined in London's 2013 SHLAA, supporting the London Plan.
- 3.5.2 The 2013 SHLAA states that "The London Plan aims to reduce the number of long term empty properties down to 1% of the housing stock. Previous SHLAAs have been based on the premise that London will aim to reduce private sector long term vacants to 1% of the private sector stock in each borough over ten years" ³ continuing to state that London has an "on-going commitment to bring empty properties back into use."⁴
- 3.5.3 It should however be noted that the next London Plan will not be including long term empty homes within the housing trajectory;

"Since 2004 the overall number of long-term vacant homes in London has reduced by half and now accounts for only 0.6% of the total housing stock, with variations at a borough level. Data on long-term vacancy suggests that this is now a local issue for a number of boroughs and not necessarily a strategic issue for the SHLAA to consider in detail, with only 8 boroughs below the previous benchmark

³ The London Strategic Housing Land Availability Assessment. Source: <u>https://www.london.gov.uk/file/15569/download?token=M9dckY12</u>. Pg 39

⁴ The London Strategic Housing Land Availability Assessment. Source: <u>https://www.london.gov.uk/file/15569/download?token=M9dckY12</u>. Pg 41

[|] Issue | 9 January 2020 %LOBALEUROPEMANCHESTERUBS/270000/270539-00 WIRRAL PLANNING POLICY SUPPORT/03 EMPTY HOMES/TASK 2/REPORT/TASK 2 REPORT DRAFT FOR ISSUE WITH APPENDICES ISSUE DOCX

(0.75%) used in the previous SHLAA and all but three boroughs below the current London Plan target of 1%.

To inform the methodology for the new SHLAA study, GLA officers have run two tests – one assumes that the number of long-term vacant homes would return to 0.5% of the current housing stock; and another based on the 0.75% figure used in the previous SHLAA. These findings are presented in Appendix B. Following the same methodology as the 2013 SHLAA would result in targets only being applied to 8 boroughs. Using an alternative benchmark of 0.5% would result in targets being applied in 15 boroughs.

There are also a number of other issues to consider:

- Whilst long-term vacant homes returning to use have made an important contribution to overall housing completions over the past 10 years, data returns show lumpy and unpredictable patterns which have resulted in negative returns for three of the last 10 years, which can have significant monitoring impacts locally
- The extent that this can be counted as new supply is questionable
- The data used to monitor vacant homes relies on Council tax records, so trends may illustrate how homes are being classified for Council tax purposes, rather than whether or not homes are actually occupied and the same home could be reclassified a number of times.

Whilst the number of empty homes will continue to be a key Mayoral priority and addressed by policies in the London Plan and Housing Strategy, as well as targeted local interventions, it is recommended that this issue is not considered in the next SHLAA or in terms of monitoring forthcoming targets in the next London Plan.

As part of consultation on the SHLAA the GLA officers are keen to hear from boroughs on how the Mayor's strong commitment to reducing and bringing back into use the number of long-term vacant homes should be addressed through the London Plan and other non-planning initiatives.

- 3.5.4 For the reasons outlined in the draft methodology, assumptions about the number of vacant homes returning to use will now not be included in the SHLAA study."5
- 3.5.5 However, Kensington and Chelsea's Local Plan used the currently adopted SHLAA from 2013 to justify the inclusion of long term empty homes within their housing trajectory and fiveyear housing land supply (Table 4). It is unclear if long term empty homes will be included in the remaining Local Plan period.

Year	Projected Completions	Small Sites Estimate	Vacant Units	Total
2017-18	461	0	46	507
2018-19	389	0	46	435
2019-20	1,083	0	46	1,129
2020-21	1,003	152	46	1,201
2021-22	940	152	46	1,138
Total	3,876	304	230	<u>4,410</u>

Table 4: Kensington and Chelsea's approved five-year housing land supply⁶

Inspectors Comments

3.5.6 The Kensington and Chelsea Inspector did not question in written evidence adding empty homes to the housing supply or question the 46 homes planned to be brought back into use each year for the first 5 years of the Local Plan. The Inspectors letter support's the Council's approach, stating that "...The remainder of the supply will largely come from the annual windfall allowances for small sites and vacant units coming back into use ... "7. The Inspector continued to agree with long term empty homes being included as part of the five-year housing land supply; "finally the allowances for small sites (152) dpa) and vacant homes brought back into use (46 dpa) are

https://www.london.gov.uk/sites/default/files/shlaa methodology 6 feb 2017.pdf. Pg 23 ⁶RBKC Five Year Housing Land Supply and Housing Trajectory Supplementary Statement https://planningconsult.rbkc.gov.uk/consult.ti/LPPRexam Pg 11 ⁷ Inspectors Letter. Source: <u>https://www.rbkc.gov.uk/planning-and-building-</u> control/planning-policy/local-plan/local-plan. Pg 20. | Issue | 9 January 2020

⁵ London SHLAA Methodology. Source:

^{\\}GLOBAL\EUROPEMANCHESTERJOBS\270000!270539-00 WIRRAL PLANNING POLICY SUPPORT\03 EMPTY HOMES\TASK 2\REPORT\TASK 2 REPORT DRAFT FOR ISSUE WITH APPENDICES ISSUE.DOCX

based on reliable SHLAA evidence of consistent historic delivery from these sources which informed the London Plan."⁸

Implications for Wirral Borough Council

- The basis of including long term empty homes within this Local Plan was the inclusion within the London SHLAA from 2013.
- An ongoing commitment to reduce the amount of long term empty homes was shown since 2004 up until 2019 when the Local Plan was adopted.
- You can include long term empty homes within the five-year housing trajectory and this has been supported by a Planning Inspector
- There is a warning based on the Greater London Authority no longer including long term empty homes within their SHLAA

3.6 Case Study 2 – Borough of Barrow in Furness

- 3.6.1 The Borough of Barrow in Furness's Local Plan was found sound on the 20th March 2019 and was adopted on the 4th June 2019. The Local Plan identified empty homes as a key issue within the Borough. However, it was decided not to include a policy to encourage their reuse or an allowance within the Local Plan housing trajectory because the Borough did not have an Empty Homes Strategy which identifies how many long term empty homes could be brought back into use across the Plan period. The accompanying housing topic paper also notes that many of the homes are in a poor condition and may not meet modern requirements therefore needing significant additional work to bring forward.
- 3.6.2 An extract from the Local Plan is reproduced below;⁹
 "There were 1,613 vacant dwellings in the Borough in October 2016, representing a vacancy rate of 5% of the Borough's

⁹ Borough of Burrow in Furness Local Plan. Page 138. Source: <u>https://www.barrowbc.gov.uk/residents/planning/planning-policy/local-plan/</u> Issue | 9 January 2020

⁸ Inspectors Letter. Source: <u>https://www.rbkc.gov.uk/planning-and-building-control/planning-policy/local-plan/local-plan</u>. Pg 23.

[\]GLOBALEUROPEMANCHESTERJOBS\270000\270539-00 WIRRAL PLANNING POLICY SUPPORT\03 EMPTY HOMES\TASK 2\REPORT\TASK 2 REPORT DRAFT FOR ISSUE WITH APPENDICES ISSUE.DOCX

dwelling stock. As this figure is derived from council tax records it excludes exempt properties, such as properties that are the subject of mortgage possession (i.e. the owner has been declared bankrupt). There are a number of such properties on Barrow Island. The SHMA recommends that that the Council should continue to consider identifying reasons why properties are empty and to identify mechanisms for bringing them back into use.

In 2012 the Council was allocated £3.4 million from the Clusters of Empty Homes Fund to help bring empty properties back into use. Most of the funding was used to work with the owners of the largest two property portfolios on Barrow Island, which together contain around 750 flats. A successful bid was submitted to bring 229 flats back into residential use. The funds were used to provide better quality accommodation and accelerate the programme of refurbishment, to date 200 flats have been completed and brought back into use. Around a third of the fund was used to carry out a programme of improvements to the surrounding environment, which addressed some of the streetscape issues raised in the Conservation Area Appraisal for the area.

As the Council does not have a strategy document for bringing empty homes back into beneficial use at present (e.g. which sets out a methodology and financing for such projects across the Borough), Local Plan examinations elsewhere indicate that the housing requirement should not be reduced to take into account such stock (reducing the need for additional new housing). Policy H10 sets out how the Council will seek to increase the number of empty homes being brought back into use."

Inspectors Comments

3.6.3 The Barrow Local Plan Inspector included a specific paragraph dedicated to empty homes. The Inspector noted the high number of empty homes, as outlined above, within the borough and therefore included an empty homes policy as a suggested main modification within the Local Plan. The Inspector stated that not having a strategy for bringing back empty homes, as described above, *"is not consistent with objectives in the NPPF*

which seek to bring back empty homes and buildings into residential use.^{"10}

3.6.4 Main Modification 34 provided the supporting text to the new policy with the commitment "*to explore mechanisms for bringing empty homes back into use*."¹¹ Therefore, the inspector could not progress the Local Plan without this additional policy, to ensure the Local Plan was compliant with the NPPF. This policy is reproduced below:

Policy H10 – Empty Homes¹²

"Empty property can blight otherwise attractive neighbourhoods, and can attract antisocial behaviour, such as fly tipping and drug taking. Empty properties are also a wasted resource that could in other circumstances be providing homes for people who need them. Bringing empty homes back into use is a sustainable way of increasing the overall supply of housing and reducing blight on neighbourhoods.

The production of an Empty Homes Strategy would set a clear direction for empty homes work in the Borough. The Council will explore mechanisms for increasing the number of empty homes being brought back into use, including maximising innovative funding opportunities; directing resources to multi-agency groups whose remit includes tackling empty properties; and utilising enforcement options.

The Council will maximise the use of the existing housing stock by working with developers and partners through the production of an Empty Homes Strategy to increase the number of empty homes being brought back into use."

¹⁰ Inspectors Report to Barrow Borough Council. Page 13. Source:

https://www.barrowbc.gov.uk/residents/planning/planning-policy/examination-of-local-plan/

¹¹ Inspectors Report to Barrow Borough Council. Page 13. Source:

https://www.barrowbc.gov.uk/residents/planning/planning-policy/examination-of-localplan/

¹² Borough of Burrow in Furness Local Plan. Pages 156 – 157. Source:

https://www.barrowbc.gov.uk/residents/planning/planning-policy/local-plan/ | Issue | 9 January 2020

NGLOBAL/EUROPE/MANCHESTERJOBS/270000/270539-00 WIRRAL PLANNING POLICY SUPPORT/03 EMPTY HOMES/ITASK 2/REPORT/TASK 2 REPORT DRAFT FOR ISSUE WITH APPENDICES ISSUE.DOCX

3.6.5 As a result, without a Strategy to provide a clear supply, empty homes were not included within the housing numbers, but a policy was still required to be included to ensure compliance with the NPPG.

Implications for Wirral Borough Council

- The Council did not have an empty homes strategy therefore they did not have a clearly identified source to include within the Local Plan's trajectory.
- The Council originally did not address empty homes within the Local Plan, but the Inspector included an empty homes policy as a main modification to ensure the Local Plan was compliant with the NPPG.
- The inspector outlined that other Local Plan examinations showed that the council's housing requirements should not be reduced to the amount of empty housing stock.

3.7 Case Study 3 – East Lindsey Council

3.7.1 East Lindsey Council's Local Plan was found sound and was adopted on the 18th July 2018. The Local Plan identified long term empty homes as a problem which "can blight a community"¹³. The Local Plan included a target for 15 empty homes per annum to be brought back into use through their Housing Strategy¹⁴. The text of the Local Plan policy is reproduced below;

"Empty houses can blight a community and are an additional source of housing. The Council is committed to bringing empty houses back into use and has a target in its Housing Strategy of 15 such properties a year. The Council will if necessary support this commitment through the planning process."¹⁵

¹³ East Lindsey Local Plan Core Strategy 2018. Source: <u>https://www.e-lindsey.gov.uk/localplan2018</u>

¹⁴ East Lindsey Housing Strategy 2013 – 2018. Source: <u>https://www.e-lindsey.gov.uk/media/5292/East-Lindsey-Housing-Strategy-2013-2018/pdf/East Lindsey Housing Strategy 2013-18_FINAL_VERSION.pdf?m=636401978803370000</u>

¹⁵ East Lindsey Local Plan Core Strategy 2018. Pg 31. Source: <u>https://www.e-lindsey.gov.uk/localplan2018</u>

VIGLOBALE UROPE MANCHESTER JOBS/270000/270539-00 WIRRAL PLANNING POLICY SUPPORT/03 EMPTY HOMES/TASK 2/REPORT/TASK 2/REPORT DRAFT FOR ISSUE WITH APPENDICES ISSUE DOCX

Implications for Wirral Borough Council

• East Lindsey Council had a clear housing strategy target which the Local Plan could use as evidence of a reliable supply.

3.8 Case Study 4 – Birmingham City Council

3.8.1 Birmingham City Council's Development Plan was found sound on the 11th March 2016 and was adopted on the 10th January 2017. The Local Plan identified long term empty homes as a key issue and they were included in their overall housing supply across the Plan period. The 2014 SHLAA identifies 800 dwellings (Table 5) adding to the plan's housing capacity and supply by "bringing back vacant properties back into use" through an empty property register and strategy which focuses long term empty dwellings. The 800 dwellings were planned to be brought back between 2014 and 2018. Due to funding running out in 2018, long term empty homes were only included within the first period of the Local Plan.

Category	Dwellings
Under Construction	4,471
Detailed Planning Permission (Not Started)	5,971
Outline Planning Permission	5,028
Permitted Development (B1a-C3)	332
Allocation in Adopted Plan	2,825
Allocation in Draft Plan	7,726
Other Opportunity within a BDP Growth Area	6,682
Other Opportunity outside the BDP Growth Areas	5,360
Sub Total – Identified Sites	38,395
Bringing vacant properties back into use	800
Windfalls Below the SHLAA survey threshold (<0.06ha)	935
Windfalls Above the SHLAA survey threshold (>=0.06ha)	6,700
Broad Areas for Growth	0
Sub Total – Unidentified Sites	8,435
Total SHLAA	46,830

Birmingham City Council's SHLAA¹⁶ Table 5:

3.8.2 The Birmingham SHLAA stated that;

"The 2014 SHLAA consists of 1,312 identified sites with a capacity of 38,395 dwellings. An additional unidentified capacity of 7,635 windfall dwellings together with 800 currently long term empty dwellings which will be brought back into use brings the total SHLAA capacity to 46,830 dwellings."17

3.8.3 The Local Plan also has a policy which includes empty homes supporting bringing them back into use. The Local Plan policy is reproduced below:

¹⁶ Strategic Housing Land Availability Assessment (SHLAA) 2014. Page 4. Source: https://www.birmingham.gov.uk/downloads/file/1172/strategic_housing_land_availability_ assessment report 2014pdf ¹⁷ Strategic Housing Land Availability Assessment (SHLAA) 2014. Page 4. Source:

https://www.birmingham.gov.uk/downloads/file/1172/strategic_housing_land_availability_ assessment_report_2014pdf | Issue | 9 January 2020

^{\\}GLOBAL\EUROPEMANCHESTERJOBS\270000!270539-00 WIRRAL PLANNING POLICY SUPPORT\03 EMPTY HOMES\TASK 2\REPORT\TASK 2 REPORT DRAFT FOR ISSUE WITH APPENDICES ISSUE.DOCX

Policy TP35 – The Existing Housing Stock¹⁸

"Best use will be made of the existing dwelling stock and the City Council will seek to:

• Develop and implement initiatives which will improve the condition of both the older private sector stock and the City Council's own dwellings. Many of these initiatives involve the City Council working with public and private sector partners.

• Prevent the loss to other uses (through conversion or redevelopment) of housing which is in good condition or could be restored to good condition at reasonable cost. Such loss of residential accommodation will only be permitted if there are good planning justifications or an identified social need for the proposed use.

• Bring vacant residential properties back into use. Whilst vacancies are highest in the private sector, the City Council will seek, through implementation of its Empty Homes Strategy, to encourage the physical improvement and occupation of vacant homes of all tenures including where necessary the use of its compulsory purchase powers.

The City Council will also encourage retrofitting of the existing dwelling stock to achieve the sustainability standards set out in other planning policies."

Inspectors Comments

3.8.4 The Birmingham Local Plan Inspector noted the level of long term empty homes contributing to the housing supply, describing it as a "modest allowance of 800 additional dwellings from the Council's Empty Homes Strategy."¹⁹ The Inspector continues to state that "there is clear evidence that the Strategy has succeeded in bringing well over 200 long-term empty homes back into use each year since 2011. The allowance of 800 assumes that 200 more will have been brought back into use each year until 2018, when current funding for the Strategy runs out. That is a realistic assumption."

¹⁸ Birmingham Development Plan. Page 119. Source:

https://www.birmingham.gov.uk/info/20054/planning_strategies_and_policies/78/birmingh_am_development_plan

¹⁹ Inspectors Report to Birmingham City Council. Page 15. Source:

https://www.birmingham.gov.uk/downloads/file/2626/bdp_inspectors_reportpdf | Issue | 9 January 2020

NGLOBAL/EUROPE/MANCHESTERU/OBS/270000/270539-00 WIRRAL PLANNING POLICY SUPPORT/03 EMPTY HOMES/TASK 2/REPORT/TASK 2 REPORT DRAFT FOR ISSUE WITH APPENDICES ISSUE.DOCX

Implications for Wirral Borough Council

- Birmingham City Council included long term empty homes within their housing trajectory across the Local Plan period and empty homes were also included within the Council's SHLAA, providing sufficient long-term evidence since 2011.
- The Council also had a Local Plan policy, encouraging bringing empty homes back into active residential use.
- The Inspector supported this approach with evidence of the Council bringing back over 200 long term empty homes since 2011 and concluded that this allowance was a realistic assumption based their track record and committed funding.

3.9 Additional Case Studies

3.9.1 There are other additional case studies where empty homes have been included within authorities' housing trajectories but where no final resolution has yet been obtained (Table 6). Only Northumberland County Council have included a policy but no allowance for empty homes within their housing trajectory. As these approaches have not yet been through their Local Plan examinations, they have not been relied upon within the methodology that we are recommending is applied in Wirral.

Council	Status	Inclusion of Empty Homes
Durham County Council	Local Plan submitted to Secretary of State on 28 th June 2019. The examination is expected later this year.	The Council have included empty homes as a component of their housing need with 50pa with 850 across the plan period. The Council average ~100 homes a year gross but offset by those that move from short to long term empty during that time.
City of Westminster	The Regulation 19 Consultation was held in Summer 2019	Empty homes are included in the Council's housing trajectory which has a non- self-contained and vacant homes allowance with 440 over the plan period with

Table 6: Additional Case Studies

Sevenoaks District Council	The Local Plan has been submitted to Secretary of State to the in summer 2019	vacant units forming 10 units a year. The Council has a policy to encourage bringing empty homes back into use and inclusion in the housing trajectory with 55 empty homes planned to be brought back over the five-year period, with 11 being the average brought back each year currently.
Northumberland County Council	The Local Plan was submitted to the Secretary of State on 29 th May 2019 and Phase 1 of the hearing sessions began in October	The Council has a policy to encourage bringing empty homes back into use but no set number within their housing trajectories.

3.10 Case Law

3.10.1 A search was undertaken using the search term "empty homes" and twenty-seven results were found which predominantly referred to case law in connection with CPO properties. References to Case Law in other Planning Authority reports (SHLAA, etc) were reviewed and found not to be directly relevant to this report.

3.11 Summary of Findings

3.11.1 Overall, there is policy, guidance and practice to support the inclusion of empty homes within a council's Local Plan housing trajectory. The case studies explored above are not considered to be directly comparable to Wirral due to each local authority having their own local circumstances. Key findings include:

- National policy promotes the use of underutilised land and buildings in areas of poor land supply, including identifying and bringing empty homes back into use.
- Any Local Plan approach must be compliant with the NPPF and NPPG.
- Only long term empty homes are considered to be an appropriate source of supply within housing trajectories.
- To ensure compliance with national guidance, long term empty homes need to be removed from the total dwelling stock to allow long term empty homes to be part of the overall housing supply within the Local Plan.
- The case studies support the inclusion of a Local Plan policy encouraging the re-use of long term empty homes into active residential use with national policy and guidance.
- Past and consistent delivery is the evidence required to justify the quantity of long term empty homes within housing trajectories, though it is noted that assumptions need to be realistic.
- Different approaches have been taken to include empty homes within overall housing supplies and five-year housing trajectories, with specific Local Plan policies or inclusion in a SHLAA and a clear source of ongoing supply is required to justify their inclusion.

4 Analysis of Past Monitoring of Empty Homes, Windfalls and Overall Housing Delivery Rates in Wirral

4.1.1 An analysis of Wirral's current delivery rates for bringing empty homes back into use, for the generation of windfall sites and overall housing delivery over the past 10 years has been undertaken to provide a greater understanding of the role empty homes could have within the Wirral Local Plan housing supply. We have also completed a checking process against local housing trajectory information, to ensure future compliance with the NPPG.

4.2 Empty Homes within Wirral

- 4.2.1 The scale of empty homes in Wirral was previously explored in the Task 1 report.
- 4.2.2 Only long term empty dwellings were considered appropriate to use within housing trajectories within the case studies explored in section 3.
- 4.2.3 The Government defines long term empty homes as "dwellings which have been unoccupied and substantially unfurnished for over six months"²⁰. Short term empty homes are considered a part of normal market turnover. Therefore, this report will focus only on long term empty homes.

The Current Role of Empty Homes in Housing Supply

4.2.4 Empty homes are currently only partially included in the Borough's housing supply as a secondary by-product of the monitoring of demolitions and completions through redevelopment and conversion that require planning permission. This is through annual monitoring and the Strategic Housing Land Availability Assessment.

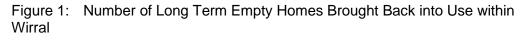
²⁰ Table 615 – Vacant Dwellings by Local Authority District: England, from 2004. Source: <u>https://www.gov.uk/government/statistical-data-sets/live-tables-on-dwelling-stock-including-vacants</u>

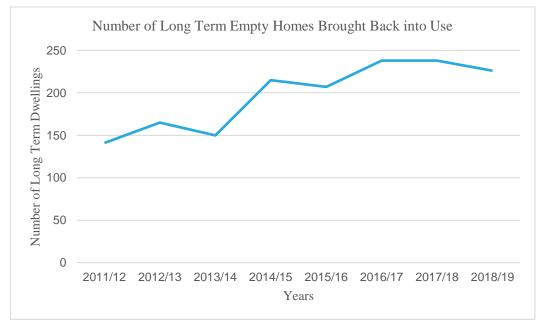
[|] Issue | 9 January 2020 VGLOBALEUROPEMANCHESTERUOBS/270000270539-00 WIRRAL PLANNING POLICY SUPPORT/03 EMPTY HOMES/TASK 2/REPORT/TASK 2 REPORT DRAFT FOR ISSUE WITH APPENDICES ISSUE LOCX

4.2.5 While the Wirral Council website, acknowledges, in a recent FAQ, that "the Council can take account of the reuse of empty properties where it can demonstrate that an active programme is in place in accordance with average past performance. This is included in the allowance for 'windfall' sites over the plan period."21, it has not yet done so in any of its published calculations.

Analysis of Long Term Empty Homes Being Brought Back into Use

4.2.6 There has been a continual upward trend of long term empty homes being brought back into active residential use within Wirral (Appendix A). Overall, Wirral Council has a consistent and reliable supply of empty homes being brought back into use each year (Figure 1). This will be needed to justify including long term empty homes within the overall housing trajectory, as explored in section 3 of this Task 2 report.





https://www.wirral.gov.uk/sites/default/files/all/planning%20and%20building/Local%20pla ns%20and%20planning%20policy/Local%20plans/Core%20strategy%20local%20plan/De velopment%20Options%20Review/September%202018%20consultation/Local%20Plan% 20FAQs%207%20September%202018.pdf. Pg 4 | Issue | 9 January 2020

²¹Local Plan: FAQ document. Source:

^{\\}GLOBAL\EUROPEMANCHESTERJOBS\270000!270539-00 WIRRAL PLANNING POLICY SUPPORT\03 EMPTY HOMES\TASK 2\REPORT\TASK 2 REPORT DRAFT FOR ISSUE WITH APPENDICES ISSUE.DOCX

4.3 Potential for Double Counting in Existing **Record Keeping**

- 4.3.1 To avoid the risk of double counting in future land supply calculations, windfalls and empty homes have been analysed alongside the future housing trajectory for the Local Plan.
- 4.3.2 At present, some empty homes are included within the housing supply through annual allowances for conversions and demolitions, some as a part of redevelopment proposals and potentially as windfalls but only where an empty home is to be replaced by new development²². As the Council's records of empty homes are held by different departments and for different purposes, cross referencing was undertaken to check for the potential for the future double counting of long term empty homes.
- 4.3.3 Future cross-referencing will also need to be undertaken to avoid any potential double counting of empty properties in the future. Long term empty homes also need to be separated from the Council's overall recorded dwelling stock. Long term empty homes should also not be included as part of any separate recording of windfalls, demolitions, redevelopments or conversions. This is to ensure the proposed methodology is compliant with policy and guidance and will not result in inaccurate housing delivery figures. This was highlighted in Section 0.
- 4.2.1 4.3.4 to 4.3.9 outlines the checks that have been made with any past double counting highlighted.

Past Delivery

4.3.4 Past delivery data has been examined to check for the potential to count the same long term empty homes in separate records of different aspects of housing delivery. This has been done by analysing the addresses of long term empty homes that have already been recorded as having been brought back into use, as part of the Council's Housing Strategy monitoring and

\\GLOBAL\EUROPEMANCHESTERJOBS\270000!270539-00 WIRRAL PLANNING POLICY SUPPORT\03 EMPTY HOMES\TASK 2\REPORT\TASK 2 REPORT DRAFT FOR ISSUE WITH APPENDICES ISSUE.DOCX

²² Because of the use of an annual allowance of net gain from conversions and changes of use, the Council only records the contribution of new build windfalls as part of its land supply calculations | Issue | 9 January 2020

against the completions recorded by the Planning Service in the Council's statutory Annual Monitoring Report (Appendix B)²³.

4.3.5 It was found that forty-two properties over the period between 2011/12 and 2018/19 had appeared within both sets of Council records (Table 7). Three dwellings were also identified as potentially having been duplicated due to similar addresses which are marked with a '*' in Table 7 below.

Table 7: Double Counted Properties in Past Housing Delivery and Empty Homes Records

Monitoring Period	Address
2011/12	Flat 2, 32 Elm Grove, Tranmere*
2014/15	211a Seaview Road, Liscard*
2017/18	7 Woodchurch Lane, Prenton*
2011/12	8 Woodburn Drive, Gayton
2011/12	15 Mulberry Road, Rock Ferry
2011/12	Flat 1, 13 Queens Road, Rock Ferry
2012/13	Flat 2, 5 Stanley Road, New Ferry
2012/13	Flat 4, 5 Stanley Road, New Ferry
2012/13	Flat 3, 4 Devonshire Place, Oxton
2012/13	Flat 4, 4 Devonshire Place, Oxton
2012/13	Flat 5, 4 Devonshire Place, Oxton
2012/13	Flat 1, 5 Stanley Road, New Ferry
2012/13	51 Lymington Road, Liscard
2012/13	Flat 14, 140 Reeds Lane, Leasowe
2012/13	Flat 6, 5 Stanley Road, New Ferry
2012/13	Flat 5, 5 Stanley Road, New Ferry
2012/13	Flat 3, 5 Stanley Road, New Ferry
2012/13	Flat 8, 4 Devonshire Place, Oxton
2012/13	Flat 6, 4 Devonshire Place, Oxton
2012/13	Flat 1, 4 Devonshire Place, Oxton
2012/13	Flat 2, 4 Devonshire Place, Oxton
2013/14	Flat 9, 1 Demesne Street, Seacombe
2013/14	Flat 8, 1 Demesne Street, Seacombe
2013/14	Flat 7, 1 Demesne Street, Seacombe
2013/14	Flat 6, 1 Demesne Street, Seacombe
2013/14	Flat 5, 1 Demesne Street, Seacombe
2013/14	Flat 4, 1 Demesne Street, Seacombe
2013/14	Flat 3, 1 Demesne Street, Seacombe
2015/16	Flat 1, Cygnet Court, Watson Street, Birkenhead
2015/16	Flat 2, Cygnet Court, Watson Street, Birkenhead
2015/16	Flat 3, Cygnet Court, Watson Street, Birkenhead

²³ Empty homes that do not require planning permission to return into use are only recorded within the delivery data held for the purpose of monitoring against the targets for delivery set out in the Council's corporate plan Wirral: A 2020 Vision. Only empty homes that require planning permission to bring back into use are currently recorded as completions within the Council's statutory monitoring reports required to be published under the Town and Country Planning Acts | Issue | 9 January 2020

Monitoring Period	Address
2015/16	Flat 4, Cygnet Court, Watson Street, Birkenhead
2015/16	Flat 5, Cygnet Court, Watson Street, Birkenhead
2015/16	Flat 6, Cygnet Court, Watson Street, Birkenhead
2015/16	Flat 7, Cygnet Court, Watson Street, Birkenhead
2015/16	Flat 8, Cygnet Court, Watson Street, Birkenhead
2015/16	Flat 9, Cygnet Court, Watson Street, Birkenhead
2015/16	Flat 10, Cygnet Court, Watson Street, Birkenhead
2015/16	Flat 11, Cygnet Court, Watson Street, Birkenhead
2015/16	Flat 12, Cygnet Court, Watson Street, Birkenhead
2015/16	Flat 13, Cygnet Court, Watson Street, Birkenhead
2015/16	Flat 14, Cygnet Court, Watson Street, Birkenhead
2015/16	Flat 15, Cygnet Court, Watson Street, Birkenhead
2017/18	1 Torrington Road, Liscard
2017/18	4 Springfield Avenue, Newton

Windfalls

- 4.3.6 Past windfall delivery data has been examined to again check for the potential for duplicate record keeping. This has been done by analysing the addresses of long term empty homes brought back into us against completions data for the 2011/12 to 2018/19 monitoring periods (Appendix C). It was found that two properties over that time period appeared to have been recorded in both sets of monitoring records (Table 8). This is, again, because windfall data only records data for development that requires planning permission.
- Table 8:
 Double Counted Properties in Windfalls and Empty Homes Records

Monitoring Period	Address
2011/12	8 Woodburn Drive, Gayton
2015/16	46 Well Lane, Gayton

Demolitions

4.3.7 Past demolitions data has also been examined. This has been done by analysing the records for long term empty homes brought back into use against completions data from the Council's annual demolition schedule (Appendix D). It was found that four properties over that time period had been included as both demolished and brought back into use as an empty home within the same monitoring period (Table 9). This is probably because the number of empty properties had been recorded as having been reduced in one set of records and that

change had been recorded as a demolition in the other set of records.

Monitoring Period	Address
2011/12	8 Woodburn Drive, Gayton
2011/12	11 Rochester Road, Rock Ferry
2011/12	17 Rochchester Road, Rock Ferry
2015/16	46 Well Lane, Gayton

 Table 9:
 Double Counted Properties in Demolitions and Empty Homes Records

Housing Trajectory

- 4.3.8 The emerging housing trajectory for the Local Plan has also been examined for any further potential for double counting over the Plan period.
- 4.3.9 As no specific long term empty homes addresses could be cross checked against the sites identified within the housing trajectory, we have only highlighted that there could still be a potential risk of double counting, to highlight where checks will need to be made to ensure long term empty housing is not being counted twice in any future calculations (Appendix E).

4.4 Summary of Findings

- 4.4.1 Overall, analysis of past and future housing delivery has been analysed to check the potential for future double counting, to support the robust and reliable use of empty homes data within the Local Plan's housing supply.
- 4.4.2 Key findings include:
 - There has been substantial progress to reduce the number of long-term empty homes within Wirral over the past decade.
 - Long term empty homes will need to be carefully separated from the Council's existing monitoring records to avoid the potential for double counting, to ensure accurate housing delivery figures.
 - A current potential has already been identified, as 48 dwellings, plus 3 potential additional dwellings, had appeared in more than one set of previous records, where

the reuse of an empty property had required a grant of planning permission.

 Additional steps will need to be taken to avoid any further duplicate records when monitoring housing completions, demolitions, allowances for conversions and changes of use and windfalls, and future land allocations, if an allowance for empty homes is to be included in the future Local Plan housing trajectory.

5 Empty Homes as part of the Housing **Supply in Wirral**

5.1 **Justification**

- 5.1.1 To ensure a robust methodology for now including long term empty homes within Wirral's future housing supply, we need to consider the implications from policy (3.2), guidance (0) and practice (0). As a baseline, we need to ensure compliance with the NPPF and NPPG. Having a dedicated Local Plan policy has been supported to encourage bringing back empty homes into use. Several consultation responses also supported prioritising and including empty homes within the Council's housing trajectory, as explored within the Task 1 report.
- 5.1.2 There is a need to demonstrate an ongoing commitment and progress on reducing long term empty homes to provide evidence of a consistent supply. Wirral Council have clear evidence of reductions over the past 10 years with targets set and monitored through their corporate Housing Strategy. There has been continual evidence of vacant homes being brought back into use over a period of 10 years with 2,097 long term empty homes remaining in 2018 (Task 1, Table 1 refers).
- 5.1.3 In addition to the consistently high delivery, a target to reduce empty homes by 1,250 by 2020 was included within the Wirral Plan²⁴. The was achieved during 2019, ahead of the March 2020 deadline. Therefore, Wirral are in a strong position with an excellent track record of bringing back empty homes into use with Council targets being met. This is shown by all case studies explored in 3.4 to be vital evidence for including empty homes as part of their housing supply.
- 5.1.4 Following on from this research, including an analysis of the Council's past housing delivery, future trajectory and our analysis of the potential for double counting, our conclusion is that long term empty homes can form part of Wirral Local Plan

²⁴ The Wirral Plan: A 2020 Vision Wirral's Housing Strategy July 2016. Source: https://www.wirral.gov.uk/sites/default/files/all/About%20the%20council/Wirral%20Plan/H ousing%20Strategy.pdf | Issue | 9 January 2020

period's housing supply provided a robust methodology can be secured.

5.2 Methodology

- 5.2.1 To include empty homes as part of the Local Plan's housing supply, a robust and policy compliant methodology needs to be implemented.
- 5.2.2 The Government defines long term empty homes as "dwellings which have been unoccupied and substantially unfurnished for over six months"²⁵. Homes that have been vacant for up to 6 months are considered to be part of normal market turnover. However, long term empty properties could be considered as having left the market (equivalent to having been 'abandoned' or 'demolished') after 6 months and therefore could be considered as re-entering the supply. Only long term empty dwellings were considered as appropriate to use within housing trajectories within the case studies explored in section 3. Our recommended method will, therefore, similarly, focus only on long term empty homes.
- 5.2.3 To include long term empty homes as part of the housing supply, we need to take the existing level of long term empty homes and separate them from the overall dwelling stock in Wirral to avoid double counting, allowing them to then be readded to the supply of homes when they are brought back into use (Figure 2). This reflects national guidance previously explored (Section 3.3).
- 5.2.4 Double counting checks will also need to be undertaken each monitoring year to ensure the Council are not including any short or long term empty homes within the overall housing supply to ensure compliance with the NPPG (Section 4).

²⁵ Table 615 – Vacant Dwellings by Local Authority District: England, from 2004. Source: <u>https://www.gov.uk/government/statistical-data-sets/live-tables-on-dwelling-stock-including-vacants</u>

[|] ISSUE | 9 January 2020 \scioballeuropemanchesteruobs\270000\270539-00 Wirral Planning Policy Support\03 Empty Homes\task 2\report\task 2\report draft for issue With APPENDICES ISSUE.DOCX

141

165

150

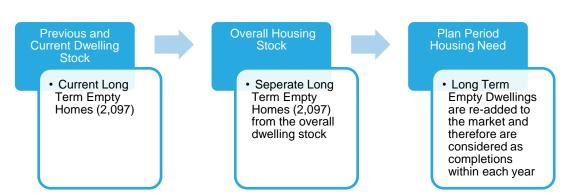


Figure 2: Empty Homes Contribution to the overall housing supply

- 5.2.5 The inclusion of long term empty homes within the Council's housing trajectory would then be considered like windfalls, with an allowance averaged out over each year of the Plan period and within the five-year housing supply based on past delivery within the Borough.
- 5.2.6 The calculated long-term average allowance across the past 8 years is 189.5 long term empty homes brought back into active residential use per annum, through Council intervention and support. This has been calculated by considering the number of long term empty homes brought back into use, less those that may have been double counted, divided by the number of years that a Council funded programme has been in place (Table 10 and Table 11).

		Ŭ		•	0			
2011/	2012/	2013/	2014/	2015/	2016/	2017/	2018/	
12	13	14	15	16	17	18	19	

215

Table 11:	Number of Long Term Empty Properties That May Have Been Double	
Counted		

207

238

238

226

2011/12	2012/13	2013/14	2014/15	2015/16	2017/18	2018/19
6	15	7	1	16	0	3

5.2.7 The past return of empty properties has benefited from Government grants and Council led schemes, in addition to mortgage and fiscal tax changes such as the Long Term Empty Premiums introduced in 2013. It is planned to make additional increases to Council Tax in 2020 and 2021 but further increases are not currently expected, as outlined in the Task 1 report.

- 5.2.8 Other Council led programs are set to continue but cannot necessarily be guaranteed over the lifetime of the Local Plan. There may be potential impacts from any future changes in national policy, the overall policy landscape and market conditions which may have the potential to significantly impact on the number of long term empty homes. Consequently, predicting future supply can be difficult.
- 5.2.9 There is a need to have evidence of a realistic and deliverable supply for the future. Therefore, the Council's chosen option to including empty homes within their housing supply will be reviewed at the Regulation 19 stage, subject to the confirmation of the Council's short, medium and long-term funding programmes.
- 5.2.10 We recommend having a clear target and funding programme set by the Council in place to provide a clear source of supply for long term empty homes allowance in the Local Plan housing trajectory.

Proposed Options

- 5.2.11 We have identified three options where empty homes could form part of the future housing supply, which could provide between 1,125 and 1,425 homes over the Plan period (Table 12).
- 5.2.12 We recommend that due to future unknowns and with the case studies explored in section 3.4, that having a cautious target below the Borough's long term average allowance of 189 would be appropriate and that this would also take account of any net flows, with new empty homes entering the system, offsetting the homes brought back into use over the Plan period. These options are based on the strong track record of Wirral brining back long term empty homes into use over the past 10 years.
 - Option 1: A static figure of 75 long term empty homes per annum brought back into use from year 1 to 15. This option

has the potential to deliver 1,125 dwellings over the Plan period.

- Option 2: A static figure of 95 long term empty homes per annum brought back into use from year 1 to 15, which has the potential to deliver 1,425 dwellings over the Plan period.
- Option 3: Introduce a phased delivery starting at 100 long term empty homes per annum in Year 1 which is slowly decreased over the Plan period to 80 at year 11 to 15. This option has the potential to deliver 1,350 dwellings over the Plan period.

Table 12: Options 1, 2 and 3 Empty Homes Contribution to OverallHousing Supply across the Plan Period (by financial year 1)

Year	Date	Option 1 Vacant Units	Option 2 Vacant Units	Option 3 Vacant Units
1	2020/21	75	95	100
2	2021/22	75	95	100
3	2022/23	75	95	100
4	2023/24	75	95	100
5	2024/25	75	95	100
6	2025/26	75	95	90
7	2026/27	75	95	90
8	2027/28	75	95	90
9	2028/29	75	95	90
10	2029/30	75	95	90
11	2030/31	75	95	80
12	2031/32	75	95	80
13	2032/33	75	95	80
14	2033/34	75	95	80
15	2034/35	75	95	80
	Total	1,125	1,425	1,350

Options Justification

- 5.2.13 The basis for the numbers outlined above within the three options is based on the precedence set in the case studies explored in section 3.4, whereby you need to have a strong history of delivery. Inspectors have accepted Councils that have had successful programs and strong past delivery rates to prove their future delivery to ensure a robust and reliable supply across the Plan period.
- 5.2.14 Option 1: The figure of 75 per annum was Wirral Council's initial proposed best-case scenario, based on a high degree of short |Issue | 9 January 2020 Page 34 VGLOBALLEUROPEMAINCHESTERIJOBS/27000/270539-00 WIRRAL PLANNING POLICY SUPPORTO3 EMPTY HOMESITASK 2 REPORT DRAFT FOR ISSUE

term confidence that empty homes can be delivered. However, it was considered that this was rather pessimistic and did not reflect the work that has been undertaken to date, the momentum gained and the potential for continued work through the Plan period.

- 5.2.15 Option 2: The figure of 95 per annum was half of 189.5, explained in 5.2.6, to take account of future potential impacts and funding programs, explained in 5.2.8 and 5.2.10. However, there is no guarantee that a higher figure could be maintained long-term with a risk of Wirral Council not meeting their target over the full Plan period, so a middle ground was sought.
- 5.2.16 Option 3: The figure of 100 dwellings in years 1 to 5 is above half of the average previous supply delivered by Wirral to take account of calculating the number of dwellings returned to the market each year offset by the number of dwellings becoming empty over a 10-year period as base, then progressively reducing the allowance of 90 and 80 dwellings (Table 12) representing a worst case scenario based on past delivery rates (based upon precedents set out above).
- 5.2.17 The combination of Options 1 and 2 gave rise to Option 3 which is also based on Wirral Council's higher degree of confidence in short term delivery. The reducing allowance, over years 6-10 and 11-15, seeks to offset any long-term risks.

5.3 Recommendation

- 5.3.1 Our recommendation is that Option 3 should be included within the Local Plan. This is because;
 - We need to ensure the allowance is reasonable and based on realistic assumptions, as shown in the case studies.
 - Future funding streams and current Council led projects on a local, regional and national scale are currently unknown. This will depend on a future Council funding program, as discussed above. This will need to be reviewed at the Regulation 19 stage of the Local Plan.

- Increases in Council Tax may reduce the number of homes being held vacant over the longer term in future years through other means.
- A recommended Local Plan empty homes policy should continue to support efforts to bring long term empty homes back into active residential use, but we do not know the long-term effect of the policy due to Wirral never previously having a dedicated empty homes policy.
- The Local Plan has significant allocations which are only planned to be brought forward in the later years of the Plan period. The phased approach has the opportunity to 'overdeliver' in the first five years when funding is more certain, while fewer allocated sites are coming forward, reducing in the last five years when a number of larger sites will begin to be delivered, offsetting any potential future risk.
- The frontloading of empty homes could also serve to reduce any immediate pressure to release land within the Green Belt by further increasing the brownfield urban land supply in line with national policy, early in the Plan period.
- 5.3.2 Any figure can be adjusted in subsequent years in line with annual monitoring.
- 5.3.3 Should the delivery of long term empty homes exceed these expectations, this can be addressed in future housing assessments and added into annual calculations as an amended allowance as part of a future Local Plan review.

5.4 Local Plan Policy

- 5.4.1 There is potential for a specific policy to be included in the Wirral Local Plan.
- 5.4.2 While the case study from Kensington and Chelsea demonstrates that it is not necessary to have a specific Local Plan policy, the Birmingham case study shows that they can also be supported. The Local Plan Inspector in Barrow in Furness included a policy as a main modification to ensure the plan was compliant with the NPPG. A Local Plan policy is therefore recommended to be included in the Wirral Local Plan,

to support the Council's wider objectives for reducing the number of empty homes within Wirral.

5.4.3 It is recommended that potential policy wording in included in the Local Plan, the detail of which will be addressed in detail at Regulation 19 stage, with Regulation 18 used to allow a wider range of views to be considered and a proposed draft policy wording is set out below:

> "Bringing empty homes back into use is a key priority for the Council. The Council will build on their past performance of actively bringing empty homes back into use, with a trajectory of **XX** empty homes predicted each year.

The Council will support proposals for bringing empty homes back into residential use. Where changes require planning permission to bring the property back into residential use, the Council will work proactively with applicants to progress applications."

5.5 Summary of Findings

5.5.1 The implications for the upcoming Regulation 18 consultation and the potential role of empty homes within the Local Plan's housing supply has been outlined, with a potential policy approach, justification and methodology set out.

Key findings include:

- 5.5.2 There is a justification for including empty homes as part of the overall housing supply in Wirral, with consistent evidence in the delivery of empty homes brought back into use over the past 10 years. This has proved a successful method in the case studies explored in 3.4.
- 5.5.3 The methodology suggests three potential options with the potential to deliver between 1,125 and 1,425 empty homes across the Plan period which could add to the overall housing supply.
- 5.5.4 A local plan policy is proposed on the basis of the success of the case studies explored in 3.4.

6 Implications for Regulation 18 Consultation

- 6.1.1 The approach set out in this report has the potential to provide an additional source of housing supply across the Local Plan period for Wirral.
- 6.1.2 It is proposed to include an empty homes section within the Regulation 18 Consultation Document with a question asking for feedback on how empty homes should be included within the Local Plan's housing supply. All three options would be proposed with our recommendation for option 3 as the Council's preferred approach, as explored in sections 5.2 and 5.4.

Appendix A

Empty homes brought back into use 2011/12 to 2018/19

A1 Empty homes brought back into use

2011/12	2012/13	2013/14	2014/15	2015/16	2016/17
Empty Homes	Empty Homes	Empty Homes	Empty Homes	Empty Homes	Empty Homes
11 Liversidge Road, Tranmere	Flat 2 176 Poulton	36 Kings Court Hoylake	50 Crofton Road Tranmere	80 Withens Lane Liscard	13 Stonehouse Road Wallasey Village
Flat 1 55 Liscard Road, Egremont	65 Big Meadow Road Woodchurch	71A Market Street Hoylake	10 Beverley Road New Ferry	14 Eleanor Court Withens Lane Liscard	28 Craven Street Birkenhead
94 Curlew Way , Moreton	Flat 2 5 Stanley Road New Ferry	168 Bolton Road East New Ferry	Larton China Farm Lane Newton	8 Briardale Road Oxton	9 Galtres Court Galtres Park High BebingtonCH63
Rimmer East 4 King George Drive, Egremont	Flat 4 5 Stanley Road New Ferry	55 Allport Lane Bromborough	Flat 1 70 Park Road SoAu1th Birkenhead	13 Shrewsbury Road Oxton	26 Craven Street Birkenhead
11 Allerton Grove, Tranmere	58 Clover Drive Bidston	16 Coniston Avenue Noctorum	Flat 5 14 Slatey Road Oxton	57 Victoria Road Tranmere	Grange Hill Cottage Grange Old Road West Kirby
7 Finstall Road , Spital	Flat 3 4 Devonshire Place Oxton	219A Hoylake Road Moreton	Social Services Res Home 96 Manor Road Liscard	Flat 2 102 Victoria RoaAd1 Tranmere	12 Morley Avenue Birkenhead
72 Rock Lane West, Rock Ferry	Flat 4 4 Devonshire Place Oxton	11 Larch Road Tranmere	114 Manor Road Liscard	Flat 3 102 Victoria RoaAd1 Tranmere	11 Thorstone Drive Irby
50 Clover Drive , Bidston	Flat 5 4 Devonshire Place Oxton	10 Willow Court Grosvenor RoadNew Brighton	25 Ashford Road Oxton	Flat 5 102 Victoria RoaAd1 Tranmere	34 Larch Road Tranmere
37 Rake Lane , Liscard	85 St David Road Eastham	27 Harcourt Street Birkenhead	6 Tudor Road Tranmere	1A Cleveland Street Birkenhead	4 Town Road Tranmere
	87 Harrowby Road Tranmere	46 Buccleuch Street Birkenhead	10 Patten Street Birkenhead	8 Daffodil Road Claughton	20 Lycett Road Wallasey Village
Flat 5 38 Kingsland Road, Oxton					
Flat 2 20 King Street, Egremont	88 Market Street Hoylake	16 Patten Street Birkenhead	4 Marfords Avenue Bromborough	18A St Anne Street Birkenhead	122 Derby Road Tranmere
609 Woodchurch Road, Prenton	7 Ambleside Avenue Moreton	60 Moorland Road Tranmere	7 Rockville Street Rock Ferry	75 Mount Road Tranmere	2 Rake Lane Liscard
42 Hinderton Road, Tranmere	2A Alpha Drive Rock Ferry	47 Cross Hey Avenue Noctorum	34 Demesne Street Seacombe	28 Greenville Close Bebington	193 Pensby Road Heswall
10 Column Chroat Dirloghand	Flat 2 21 Kingsland Road Oxton	9 Belmont Road New Brighton	Flat 28, The Grange 506 Old Chester	95 Pensby Road Heswall	Flat 9 1 Stanley Road New Ferry
16 Solway Street , Birkenhead	1 Thorburn Court Thorburn Road	Flat 3 97 Westbourne RAo1ad	Road Rock Ferry 3 Cedar Street Tranmere	Flat 2 7 Queens Road Rock Ferry	49 Rappart Road Egremont
153 Paterson Street, Birkenhead	New Ferry	Birkenhead	S Cedal Street Hallmere	Flat 27 Queens Road Rock Ferry	49 Rappart Road Egremont
91 Victoria Road , Tranmere	34 Elderwood Road Tranmere	Flat 3 9 Allerton Road Tranmere	136A Seabank Road New Brighton	Flat 6 292 Laird Street Birkenhead	29 Wright Street Egremont
7 Oakdale Road , Seacombe	Flat 1 5 Stanley Road New Ferry	596A New Chester Road Rock Ferry	1 Wilton Road Rock Ferry	2 Brentwood Street Poulton	22 Fearnley Road Tranmere
	1A Yelverton Road Tranmere	22 Castle Street Birkenhead	211a Seaview Road Liscard	23 Birchwood Avenue Birkenhead	8 Devon Avenue Liscard
3 Arnold Street , Liscard	99 Palm Grove Oxton	18 Patten Street Birkenhead	14 St Marks Court Devonshire Road	65 Sumner Road Claughton	34 Westbourne Road Birkenhead
5 Hill View Drive , Upton			Oxton	C	
2 Solway Street , Birkenhead	51 Lymington Road Liscard	61 Bridle Road Eastham	13 Cecil Road Liscard	7 Mather Road Oxton	4 Riversdale Court Meols Drive West Kirby
47 Guildford Street,Egremont	88A Bedford Road Rock Ferry	6 Melloncroft Drive Caldy	3 Clarence Road Seacombe	261 Leasowe Road Leasowe	23 Ingleby Road New Ferry
12 Boulton Avenue , New Ferry	Talbot Ridge 7A Fairclough Lane Oxton	Flat 6 12 Forest Road Claughton	21 Wright Street Egremont	Flat 7 Roselee Court New Chester RoaAd1 Rock Ferry	8A St Anne Street Birkenhead
29 York Road , Poulton	24 Tudor Road Tranmere	59 Park Road East Birkenhead	Flat 3 70 Park Road SoAu1th Birkenhead	63 Holt Road Tranmere	27 Dundonald Street Birkenhead
10 Newling Street, Birkenhead	2A Alpha Drive Rock Ferry	10 Birket Close Leasowe	5 Kinglake Road Egremont	26 Orchard Road Moreton	17B Beresford Road Oxton
Flat 2 108 Victoria Road, New Brighton	2 Alpha Drive Rock Ferry	20 Pool Bank Port Sunlight	34 Parkstone Road Tranmere	Flat 4 19 Kingsland RoaAd1 Oxton	54 Moorland Road Tranmere
1 Middlewood Noctorum Road, Noctorum	10 Shepherd Close Greasby	Home Farm 16 Mill Lane Greasby	10 Seymour Street Tranmere	5 Cheverton Close Woodchurch	Flat 2 26 Rudgrave Square Egremont
8 Vulcan Close, Claughton	92 New Ferry Road New Ferry	9 Winstanley Road New Ferry	49 Wethersfield Road Noctorum	62 Westbank Road Tranmere	83 Hinderton Road Tranmere
Flat 2 32 Elm Grove, Tranmere	Third Floor Flat 24 Hamilton Square Birkenhead	25 Ivydale Road Tranmere	5 Hartismere Road Seacombe	12 St Marks Court Devonshire Road Oxton	4 Sycamore Avenue Upton
27 Brackendale New Hey Road, Woodchurch	40 Liscard Road Egremont	9 Arrowe Avenue Moreton	10 Allerton Grove Tranmere	14 Compass Court North Drive	28 Demesne Street Seacombe

| Issue | 9 January 2020

	2017/18
	Empty Homes
asey	19 Manor Road Hoylake
ad	23 Bridge Road West Kirby
k Higher	5 Victoria Gardens Shrewsbury RoaAd1 Oxton
ad	22 Shackleton Road Leasowe
e Old	23 Harvey Avenue Greasby
ead	22 Woodburn Boulevard Higher Bebington
	8 Mossy Bank Road Egremont 9 Devon Avenue Liscard
	22 Seaview Avenue Eastham
llage	8 Alexandra Appartments 41 Victoria Road Tranmere
	7 Salacre Terrace Upton
	13 Wellington Road Oxton
	32 Demesne Street Seacombe
Ferry	96 Serpentine Road Liscard
:	78A Trafalgar Road Egremont
:	7 Heywood Boulevard Thingwall
е	65 Grove Road Wallasey Village
	2 Charlesville Court Charlesville Oxton
nhead	74 Davenham Avenue Oxton
rive	2 St Johns Road Eastham
	76 East Float Quay Dock Road Seacombe
ad	87 Prenton Road East Tranmere
nhead	113 Market Street Hoylake
	11A Grosvenor Street Liscard
re	7 Palatine Road Seacombe
	41 Macdona Drive West Kirby
ere	47 Albemarle Road Seacombe
	5 Lambeth Court Queens Road
	Hoylake
nbe	17 Whiteside Close Upton

48 Clover Drive, Bidston	21 Napier Road New Ferry	24 Lucerne Road Seacombe	54 Poulton Road Seacombe	2 Woodhey Road Higher Bebington	9 Albemarle Road Seacombe
8 Woodburn Drive , Gayton	7 Dee View Road Heswall	523 Price Street Birkenhead	1 Castleway North Leasowe	23 Hamlet Road Liscard	Flat 68 Oxton Road Birkenhead
15 Mulberry Road, Rock Ferry	Flat 1 56-58 Market StrAee1t Birkenhead	7 Liege House Manorside Close Upton	7 The Creek Wallasey Village	6 Molyneux Drive New Brighton	17 The Woodlands Upton
39 Howson Street , Rock Ferry	19 Hampden Road Tranmere	4 Carrow Close Moreton	3 Rosedale Road Tranmere	5 Grange Place Birkenhead	54 Harrowby Road Tranmere
,	50 Craven Street Birkenhead	Flat 2, 123 - 125 Grange Road	46 Patricia Avenue Bidston	73 Cliff Road Liscard	2 Prices Lane Oxton
27 Onslow Road, New Ferry		Birkenhead			
	14 King Street Egremont	Ground Floor Flat 7 Lincoln Drive	120 Elmswood Road Tranmere	7 The Summit Liscard	100 Kings Road Higher Bebingtor
575 Price Street, Birkenhead	Flat 14 140 Boods Long Longowa	Egremont	4 Harrowby Road South Tranmere	07 Fishers Long Danshy	Flat 5 12 Alexandra Road
Flat 3 631 Borough Road, Oxton	Flat 14 140 Reeds Lane Leasowe	Flat 5 123 - 125 Grange Road West	4 Harrowby Road South Tranmere	97 Fishers Lane Pensby	Birkenhead
1 Highfield Grove , Rock Ferry	1 Graham Road West Kirby	20 Whitfield Street Tranmere	2 Valerian Road Claughton	79 Victoria Road Tranmere	36 Curlender Close Bidston
Flat 1 83 Egerton Street, New	Flat 1 69 Poulton Road Seacombe	3 Sandringham Close New Ferry	42 Exeter Road Liscard	62 Brassey Street Birkenhead	26 Mount Grove Oxton
Brighton					
	553 New Chester Road Rock	160 Belvidere Road Liscard	19 Lingham Lane Moreton	Ground Floor Flat, 165 Poulton	17 Elmtree Court Birkenhead Ro
4 Wellington Road, Oxton	Ferry 96 Hillburn Drive Bidston	23 Larchwood Drive Higher	54 Fender View Road Moreton	RPoaudIton 49 Storeton Road Oxton	Hoylake 54 Fairbrook Drive Bidston
82 Wheatland Lane, Seacombe	96 HIIDUITI DITVE BIUSTOIT	Bebington	54 Fender view Road Moreton		54 Failbrook Drive Bluston
377-385 Borough Road (379) ,	48 Shore Drive New Ferry	9 Walby Close Woodchurch	39 Bennetts Hill Oxton	22 Harland Road Tranmere	39 Manor Road Liscard
Oxton					
15 Curlender Close, Bidston	Flat 14 Rosscourt View Rock Park	101 Beaconsfield Road New Ferry	6 Victoria Parade New Brighton	9 Paterson Street Birkenhead	67 The Dell Rock Ferry
298 Old Chester Road , Rock	Flat 7 4 Devonshire PlaAc1e	The Jade Garden 75 Market	28 Buxton Road Rock Ferry	56 Craven Street Birkenhead	73 Seymour Street Tranmere
Ferry	Oxton	Street Hoylake	140 Cappour Moadow Road	55 Rodney Street Tranmere	24a Hoylako Boad Bidston
33 Parkside Road, Tranmere	First Floor Flat 6 King Street Egremont	40 Stuart Avenue Moreton	140 Ganneys Meadow Road Woodchurch	55 Rouney Street Hannere	24a Hoylake Road Bidston
	Flat 6 5 Stanley Road New Ferry	36 Kingsville Road Higher	1 Clydesdale Road Egremont	40 Lucerne Road Seacombe	3 Patten Street Birkenhead
41 Howson Street, Rock Ferry		Bebington			
	28 Craven Street Birkenhead	5 Dee View Road Heswall	Flat 15, Wepre Court 43778 Caroline	29 Woodville Road Oxton	50 Frodsham Street Tranmere
21 Rodney Street , Tranmere	FC Fairway North Bromborough	70 Weedshursh Read Outer	PlaAc1e Oxton	17 Wellesley Read Lissard	9 Snowdon Dood Moraton
29 Hampden Road , Tranmere 377-385 Borough Road (385) ,	56 Fairway North Bromborough 89 Harrowby Road Tranmere	70 Woodchurch Road Oxton 17 Oakridge Road Bromborough	7 Warrender Drive Birkenhead 39 Wentworth Avenue New Brighton	17 Wellesley Road Liscard 87 The Woodlands Tranmere	8 Snowden Road Moreton 89 Harrowby Road Tranmere
Oxton	89 Harrowby Road Harmere	17 Oakhage Koad Bromborough	35 Wentworth Avenue New Brighton	or the woodlands trainiere	as harowby hoad mannere
	11 Mulberry Road Rock Ferry	6 Harrowby Road Egremont	20 Lancelyn Court Mobberley Way	21 Falkland Street Birkenhead	28 Newling Street Birkenhead
23 Valentia Road, Hoylake			Spital		
Flat 1 19 Westbank Road,	33 Paignton Road Wallasey	81 Easton Road New Ferry	23 Rappart Road Egremont	49 Shamrock Road Claughton	10 Melbourne Street New Bright
Tranmere	Village Flat 5 5 Stanley Road New Ferry	28 St James Road New Brighton	Jay Myers 15 Larch Road Tranmere	28 Croxteth Avenue Liscard	Flat 2 12 Alexandra Road
14 Ascot Grove, Bebington	Flat 5 5 Stalley Road New Ferry	20 St James Road New Brighton	Jay Myers 13 Larch Road Traimere	28 Clotterin Avenue Listaru	Birkenhead
58 King Street , Egremont	Flat 3 5 Stanley Road New Ferry	6 Wheatland Lane Seacombe	Flat 4 38 Kingsland RoaAd1 Oxton	85 Beresford Road Oxton	270 Claughton Road Birkenhead
200 Cleveland Street ,	Flat 3 10 Rock Lane West Rock	6 Wilton Road Rock Ferry	9 Lowwood Road Tranmere	40 Laird Street Birkenhead	21 Ambleside Close Thingwall
Birkenhead	Ferry				
45 Charles II Lana Davitan	551 New Chester Road Rock	28 Water Street Birkenhead	9 Ripon Street Tranmere	Bedsit 1 40 Laird Street Birkenhead	Top Flat 8 Silverdale Road Oxton
45 Sherlock Lane , Poulton Railway 67 St Pauls Road, Rock	Ferry 547 New Chester Road Rock	Flat 5 38 Kingsland RoaAd1 Oxton	24 Glover Street Oxton	Bedsit 2 40 Laird Street Birkenhead	32 Cavendish Drive Rock Ferry
Ferry	Ferry			Beasit 2 40 Eana Street Birkenneda	SZ cavenaish brive Noek reny
	21 Bethany Court Moss Hey	3 Perrin Road Wallasey Village	119 Manor Road Liscard	6 Sycamore Road Tranmere	41 Groveland Avenue Hoylake
105C Church Road, Tranmere	Spital				
	541 New Chester Road Rock	9 Gorsebank Street Poulton	41 Mossley Road Tranmere	Flat 1 Cygnet Court Watson Street	6A Grange Mount Birkenhead
54 Poulton Road , Seacombe	Ferry Flat 1 176 Poulton RoaAd1	25 South Parade West Kirby	4 Rudgrave Place Egremont	Birkenhead Flat 2 Cygnet Court Watson Street	27 Harrowby Road Tranmere
72 Craven Street, Birkenhead	Poulton	25 South Falade West Kirby		Birkenhead	27 Harrowby Road Hanmere
48 Argyle Street South ,	66 Singleton Avenue Prenton	30 Poole Road Egremont	16 Exeter Road Liscard	Flat 3 Cygnet Court Watson Street	Middle Flat 9 Eaton Road
Tranmere	-	2		Birkenhead	Birkenhead
30 Argyle Street South ,	63 Whetstone Lane Tranmere	30 Clifton Road Tranmere	Flat 11 Somerset House New Chester	Flat 4 Cygnet Court Watson Street	20 Easton Road New Ferry
Tranmere	E40 Now Chaster Boad Book	19 Nicola Court Paskatt Paad	RoaAd1 Rock Ferry Flat 12 Somerset House New Chester	Birkenhead	EQ Bodford Drive Book Form
441 Old Chester Road , Rock Ferry	549 New Chester Road Rock Ferry	18 Nicola Court Penkett Road Liscard	RoaAd1 Rock Ferry	Flat 5 Cygnet Court Watson Street Birkenhead	58 Bedford Drive Rock Ferry
,	1				

ad	37 Walker Street Hoylake 17B Park Road West Kirby 3 Fieldway Higher Bebington
	21 Stevenson Drive Spital 84 Parkside Road Tranmere
gton	26 Bayswater Road Wallasey Village 9 Albert Road Oxton
	3 Heather Brow Claughton 4 Alwyn Gardens Moreton
Road	2 Parkside Road Tranmere
	10 Grenville Drive Pensby
	27 Cheverton Close Woodchurch
	9 Norman Road Seacombe 4 Falkland Street Birkenhead
	Flat 66 New Chester AR1oad New Ferry 25 Victoria Road Tranmere
e	16 Ash Grove New Brighton
	4 Violet Road Claughton 24 Harcourt Avenue Seacombe
ł	42 Grassville Road Tranmere
ighton	8 Wrenbury Close Prenton
	19 Thornton Street Birkenhead
ead I	5 Barker Road Irby Wyle Cop 126 Caldy Road Caldy
ton	Newholme 33 Thurstaston RAo1ad
у	Irby Flat C 70 Balls Road Oxton
e	57A Osmaston Road Prenton
ł	14 Cecil Road New Ferry
	21 Seaton Road Tranmere
	1 Paterson Street Birkenhead
	4 Cambridge Road Prenton
	14 The Beeches Highfield South Rock Ferry

48 Hinderton Road, Tranmere	29 Allerton Road Tranmere	31 Northbrook Road Poulton	50 Malvern Road Wallasey Village	Flat 6 Cygnet Court Watson Street Birkenhead	10 Bramble Avenue Claughton	81 Aspinall Street Birkenhead
	53 Chesnut Grove Tranmere	33 Sunfield Road Moreton	4 Withington Road Poulton	Flat 7 Cygnet Court Watson Street	13 Percy Road Seacombe	96 Kingsway Liscard
127 Seaview Road, Liscard				Birkenhead		
62 Brackendale New Hey Road, Woodchurch	70 Holt Road Tranmere	114 Harrowby Road Tranmere	Flat 214 Bebington RAo d Rock Ferry	Flat 8 Cygnet Court Watson Street Birkenhead	Rooklands Thornton Common Road Thornton Hough	76 Rodney Street Tranmere
103A Church Road, Tranmere	82 Buchanan Road Egremont	12 The Beeches Highfield South Rock Ferry	33 Upper Brassey Street Birkenhead	Flat 9 Cygnet Court Watson Street Birkenhead	24 Lea Road Egremont	5 Walsingham Court Liscard Road Egremont
	18 Holmwood Avenue Thingwall	Flat 4 7 Salisbury Road New	Flat 2 70 Park Road SoAu1th Birkenhead	Flat 10 Cygnet Court Watson Street Birkenhead	6 Well Lane Rock Ferry	20 Leasowe Road Wallasey Village
Flat 3 34 King Street, Egremont	543 New Chester Road Rock	Brighton 42 Port Causeway Bromborough	19 Pelham Road Liscard	Flat 11 Cygnet Court Watson Street	First Floor Flat 8 Sefton Road New	4 Walsingham Court Liscard Road
54 Holt Hill , Tranmere	Ferry	25.0		Birkenhead	Ferry	Egremont
20 Barncroft Latchwood Close, Pensby	545 New Chester Road Rock Ferry	35 Greenwood Lane Egremont	30 Clee Hill Road Prenton	Flat 12 Cygnet Court Watson Street Birkenhead	20 Knaresborough Road Liscard	7 Walsingham Court Liscard Road Egremont
92B Market Street , Hoylake	8 St Marys Street Liscard	Flat 9 1 Demesne StreeAt1 Seacombe	49 Newling Street Birkenhead	Flat 14 Cygnet Court Watson Street Birkenhead	4a Shrewsbury Road West Kirby	9 Walsingham Court Liscard Road Egremont
	Flat 3 32 Elm Grove Tranmere	Flat 8 1 Demesne StreeAt1	Flat 8 Royal Court Rock Lane West	Flat 15 Cygnet Court Watson Street	37 Rudgrave Square Egremont	65 Lea Road Egremont
80 Shrewsbury Road , Oxton	22 Mount Crows Outon	Seacombe	Rock Ferry	Birkenhead	12 Diston Class Outon	E Haddan Driva Danshu
34 Buxton Road, Rock Ferry	33 Mount Grove Oxton	Flat 7 1 Demesne StreeAt1 Seacombe	1B Britannia Road Liscard	37 Ackers Road Woodchurch	13 Picton Close Oxton	5 Haddon Drive Pensby
10 Olive Mount, Tranmere	36 Patten Street Birkenhead	Flat 6 1 Demesne StreeAt1 Seacombe	34 Millhouse Close Moreton	58 Laird Street Birkenhead	100 Willmer Road Tranmere	25A Bennetts Hill Oxton
Middle Flat 671 Borough Road,	18 Craven Street Birkenhead	Flat 5 1 Demesne StreeAt1	152 Argyle Street South Tranmere	Bedsit 3 40 Laird Street Birkenhead	364 Laird Street Birkenhead	21 Charlotte Road Egremont
Tranmere	32 Stanley Road New Ferry	Seacombe Flat 4 1 Demesne StreeAt1	92 Harrowby Road Tranmere	Flat 2 The Village Bebington	31 Challis Street Bidston	67 Cliff Road Liscard
26 Paterson Street, Birkenhead	52 Stanley Road New Ferry	Seacombe	52 Harrowby Road Harrinere	Flat 2 The village bebington	SI Chan's Street Buston	
34 Vincent Naughton Court	151 Paterson Street Birkenhead	Flat 3 1 Demesne StreeAt1	1B Addington Street Seacombe	58 Norman Street Birkenhead	9 Larch Road Tranmere	23 Wallacre Road Wallasey Village
Rodney Street, Tranmere	44 Worcester Road Bidston	Seacombe Kilburn House 33 Penkett Road	31 Tancred Road Liscard	324 Park Road North Birkenhead	11 Percy Road Seacombe	8 Fearnley Hall The Woodlands
25 Ilchester Road , Seacombe		Liscard		524 Fark Road North Dirkennead	II Fercy Road Seacombe	Tranmere
	Flat 1 10 Rock Lane West Rock	168 Rodney Street Tranmere	157a Laird Street Birkenhead	139 Withens Lane Liscard	19 Napier Road New Ferry	62 Frodsham Street Tranmere
53 Liscard Road, Egremont	Ferry	·			. ,	
3 Warrington Street, Tranmere	8A Curzon Road Hoylake	Flat 1 33 Penkett Road Liscard	41 Mount Road Tranmere	69 Oakdale Avenue Seacombe	168a Borough Road Seacombe	48 Frodsham Street Tranmere
	Flat 1 72 Park Road South	Flat 2 33 Penkett Road Liscard	8 Manor Road Liscard	6 The Beeches Highfield South Rock	10 Dundonald Street Birkenhead	25 Harland Road Tranmere
32 Parkside Road , Tranmere	Birkenhead			Ferry		
Flat 1 13 Queens Road, Rock	23 Gulls Way Heswall	18 Thingwall Drive Irby	12 Gresford Avenue Newton	35 Wakefield Drive Leasowe	9 Percy Road Seacombe	49 Annesley Road Poulton
Ferry	14 Heathfield Road Oxton	28 The Summit Liscard	Flat 7 Regency Court Rock Lane West	40 Newling Street Birkenhead	Hamelin 7 Pipers Lane Heswall	8 Walsingham Court Liscard Road
Flat 3 38 Kingsland Road, Oxton			Rock Ferry	to newing street birkennedd	Hamelin / Hpers Lane Heswan	Egremont
C ,	Flat 1 9 Allerton Road Tranmere	2 Mount Grove Oxton	22 St Marks Court Devonshire Road	24 Newling Street Birkenhead	Flat 70 Martins Lane Liscard	Flat 2 3 Lorne Road Oxton
51 A Column Road, Newton			Oxton			
55 Albemarle Road, Seacombe	Flat 8 4 Devonshire Place Oxton	27 Westdale Road Rock Ferry	39 Maybank Road Tranmere	Flat 5 Toronto Court Toronto Mews	14 Cavendish Street Birkenhead	30 Boundary Road Newton
44 Priory Wharf, Birkenhead	Flat 6 4 Devonshire Place Oxton	43 Maybank Road Tranmere	25 Ilford Avenue Poulton	119A Poulton Road Poulton	44 Hinderton Road Tranmere	79 Tern Way Moreton
115 Priory Wharf, Birkenhead	Flat 2 154 Falkland Road Egremont	7 Sullivan Avenue Upton	5 Yew Tree Court Highfield South Rock Ferry	15 Howbeck Court Bidston Road Oxton	88 Grassville Road Tranmere	60 Withens Lane Liscard
24 Norwood Road , Poulton	23 Devonshire Road Liscard	21 Clifford Street Birkenhead	35 Ivy Lane Moreton	7 Hoyle Court Trinity Road Hoylake	30A New Ferry Road New Ferry	60 Mill Lane Liscard
	3 Kinross Road Wallasey Village	3 Holt Avenue Moreton	64 Albemarle Road Seacombe	14 Litherland Avenue Moreton	Elm Tree Cottage 12A Rocky Lane	25 Sandy Lane West Kirby
179 Poulton Road, Poulton	Flat 2 9 Allerton Road Tranmere	Flat 3 7 Queens Road Rock Ferry	11 St Marks Court Devonshire Road	55A Woodchurch Road Oxton	Heswall 312 Upton Road Noctorum	62 Mill Lane Liscard
14 Adelaide Street , Poulton	That 2.5 Allerton Road Trailmere	hat 57 Queens hoad hock reny	Oxton			
26 Prospect Vale , Liscard	Flat 1 4 Devonshire Place Oxton	77 Craven Street Birkenhead	54 Church Street Birkenhead	12 Silverburn Avenue Moreton	17 Valerian Road Claughton	30 St Peters Mews Rock Ferry
157 Price Street, Birkenhead	26 St Peters Mews Rock Ferry	8 Morley Road Poulton	8 Sidney Avenue New Brighton	447 Old Chester Road Rock Ferry	37 Alderley Road Hoylake	16 Clive Road Oxton
37 Wentworth Drive ,	124 Elmswood Road Tranmere	40 Riviera Drive Rock Ferry	60 Wright Street Egremont	35 Grove Street New Ferry	4 Alton Court Alton Road Oxton	101 Albany Road Rock Ferry
Bromborough						
3 Thorburn Court Thorburn Road, New Ferry	39 Cross Hey Avenue Noctorum	1 Lloyd Avenue Birkenhead	94 Harrowby Road Tranmere	71 Bermuda Road Moreton	30 New Ferry Road New Ferry	7 Woodchurch Lane Prenton
4 Thorburn Court Thorburn Road, New Ferry	52A Liscard Road Egremont	Redcroft 18 Meols Drive Hoylake	11 Manor Hill Claughton	20 Newland Drive Liscard	33 Grove Road Hoylake	Flat 7 32 Christchurch RAo1ad Oxton
- •						

5 Thorburn Court Thorburn Road, New Ferry	Flat 2 10 Rock Lane West Rock Ferry	10 Rufford Road Poulton	73 Northbrook Road Poulton	2B Deveraux Drive Poulton	143 Home Farm Road Woodchurch	Flat D 70 Balls Road Oxton
6 Thorburn Court Thorburn	8 Seabank Avenue Egremont	6 Castlerigg Court Prospect Road	12 Wheatland Lane Seacombe	Flat B 68 Balls Road Oxton	12 Mereheath Moreton Wirral	24 Rice Lane Egremont
Road, New Ferry 9 Thorburn Court Thorburn Road, New Ferry	Flat 2 72 Park Road South Birkenhead	Prenton 22 Kings Court Hoylake	36 Westbourne Road Birkenhead	11 Somerville Close Bromborough	General Trading Store 90 Bidston	56 Birkenhead Road Seacombe
10 Thorburn Court Thorburn	24 Leominster Road Liscard	21 Seabank Road Egremont	10 Lever Avenue Seacombe	11 Salisbury Drive New Ferry	Avenue Claughton 8 The Groves Beresford Road Oxton	Brockenhurst Dale End Road
Road, New Ferry Apartment 22 Pier House Tower	107 New Chester Road New Ferry	Ground Floor 69 Woodchurch LA ne Prenton	43A Arrowe Park Road Upton	2 Brotherton Close Bromborough	9 Bankville Road Tranmere	Barnston Flat 7, Somerset House New Chester Road Rock Ferry
Promenade, New Brighton	98 Whitfield Lane Barnston	First Floor 69 Woodchurch LA ne	31 Woodville Road Oxton	15 Hilton Grove West Kirby	10 Challis Street Bidston	7 Brockley Avenue New Brighton
1 Mumsford Grove, Meols 6 Egan Court Price Street,	14A Market Street Hoylake	Prenton 39 Saltburn Road Wallasey	1 Connaught Way Birkenhead	2 Richmond Way Thingwall	30 Patricia Avenue Bidston	14 Larcombe Avenue Upton
Birkenhead	50 Laird Street Birkenhead	Village 35 Brentwood Street Poulton	3 Woodville Road Oxton	52 Westbourne Road West Kirby	North Star Public House 294 Laird	3 Westwood Court Waterford Road
152 Rodney Street, Tranmere 3 Egan Court Price Street,	24 Sherlock Lane Poulton	8 Hinderton Road Tranmere	Flat 3 10 King Street Egremont	98 Thorns Drive Greasby	Street Birkenhead 38 Hornby Avenue Bromborough	Oxton 12 Windsor Street New Brighton
Birkenhead	58 Westbank Road Tranmere	2 Rice Hey Road Egremont	9 Kingsway Higher Bebington	Apartment 7 Pier House Tower	29 Portland Street Birkenhead	5A Tynwald Road West Kirby
257 A Poulton Road, Poulton	49 Grove Road Hoylake	Top Flat 161 Laird Street	82 Rock Lane East Rock Ferry	PromenadeCH45 11 Liddell Court Cross Lane Wallasey	6 Duncan Drive Greasby	5 Oakland Vale New Brighton
51 The Meadow , Woodchurch Willow Farm Thornton Common	73 Paterson Street Birkenhead	Birkenhead Flat 167 Laird Street Birkenhead	84 Rock Lane East Rock Ferry	Village 1 Lichfield Street New Brighton	83 Inglemere Road Rock Ferry	49 Parkside Road Tranmere
Road, Thornton Hough 34 Lancelyn Court Mobberley	46 Woodville Road Oxton	FLAT 2 Flat 2 Grosvenor Road	86 Rock Lane East Rock Ferry	4 22 Oak Bank Church Road	129 Priory Wharf Birkenhead	5 Meadway Liscard
Way, Spital	Flat 3 72 Park Road South	86 Raffles Road Tranmere	88 Rock Lane East Rock Ferry	38 Osborne Court Central Road Port	32 Sandbrook Court Sandbrook	65 Cleveley Road Meols
77 Alderley Road, Hoylake	Birkenhead Flat 6 72 Park Road South	Flat 3 3 Grosvenor RoaAd1	90 Rock Lane East Rock Ferry	Sunlight 5 Flowermead Close Meols	Lane Moreton 53 Priory Wharf Birkenhead	1 Torrington Road Liscard
21 Rochester Road , Rock Ferry	Birkenhead 72 Poulton Road Seacombe	Birkenhead 25 Oakmere Close Leasowe	92 Rock Lane East Rock Ferry	The Coach House 4 Blakeley Dell Raby	Flat 2 98 Oakdale Road Seacombe	14 Royden House Park Road North
17 Rochester Road , Rock Ferry				Mere		Birkenhead
11 Rochester Road , Rock Ferry	Flat 1 3 Grosvenor Road Birkenhead	32 Briardale Road Higher Bebington	94 Rock Lane East Rock Ferry	Flat 7 52 Talbot House Mather Road	15 Rectory Close Tranmere	Flat A 70 Balls Road Oxton
7 Thorburn Court Thorburn Road, New Ferry	Flat 5 72 Park Road South Birkenhead	53A Eltham Green Woodchurch	96 Rock Lane East Rock Ferry	Manor Farm Barnston Road Barnston	14 Westbourne Road Birkenhead	33 Guildford Street Egremont
26 Grosvenor Road, Birkenhead	20 Patten Street Birkenhead	51A Eltham Green Woodchurch	581 Old Chester Road Higher Bebington	3 Wroxham Close Upton	62 Manor Drive Upton	23 Fender Court New Hey Road
7 Gautby Road, Bidston	21 Gainsborough Road Upton	82 Holt Road Tranmere	583 Old Chester Road Higher Bebington	Flat, 217 Seabank Road New Brighton	8 Riverside West Kirby	180 Birkenhead Road Meols
45A Arrowe Park Road, Upton	Flat 2 97 Westbourne Road Birkenhead	Flat 3 15 Douglas StreeEtP01 Birkenhead	10 Fairfield Road Tranmere	33 Rowson Street New Brighton	51 Prenton Road East Tranmere	46 Heathbank Avenue Irby
Flat A 34 Liscard Road, Egremont	364 Park Road North Birkenhead	Flat 1 123 - 125 Grange Road West	5 Brinsworth House Grosvenor Road Claughton	1 Homebank House Bidston Road Oxton	22 Townsend Street Bidston	7 Birket Close Leasowe
49 Merton Road, Liscard	24 Patten Street Birkenhead	7 Harrington View Seabank Road	24/26 King Street Egremont	Flat 15 The Pavilions Talbot Road	Flat 1, Ground Floor Flat 24 Village Road Heswall	16 Lower Green Woodchurch
63 Albany Road (First Floor Flat) , Rock Ferry	30 Patten Street Birkenhead	Egremont 28 Lucerne Road Seacombe	374 Old Chester Road Rock Ferry	Flat 8 The Pavilions Talbot Road	46 Albemarle Road Seacombe	100 Claughton Road Birkenhead
47 Poulton Road , Seacombe	41 Claughton Drive Poulton	52 Church Street Birkenhead	Flat 1 18 Queens Road Rock Ferry	15 Swan Court Woodchurch RoaAd1	2C Queens Court Queens Road Hoylake	63 Forest Road Meols
12 Cumberland Road (Flat 4),	Flat 2 56 Saughall Road Saughall	4 Grange Mount Birkenhead	16 Dinmore Road Liscard	Prenton 101 Buchanan Road Egremont	Sylvandale 191 Spital Road	35 Kale Close West Kirby
New Brighton 8 Thorburn Court Thorburn Road New Ferry	Massie 19 Lathom Avenue Liscard	128 Price Street Birkenhead	22 Cotswold Road Prenton	84 Littledale Road Egremont	Bromborough 17 Boswell Road Prenton	65 Parkside Road Bebington
Road, New Ferry	43A Poulton Road Seacombe	15 Harrowby Road Tranmere	75 Woodchurch Lane Prenton	2 Rosebery Court Rosebery Avenue	146 New Hey Road Woodchurch	33 Mulberry Road Rock Ferry
9 Maybank Road , Tranmere	Flat 4 72 Park Road South Birkenhead	75 Harrowby Road Tranmere	26 Quigley Street Tranmere	Liscard 4 Woburn Road Liscard	Flat 2 1 Virginia Road New Brighton	96 Slingsby Drive Upton
34 King Street (Flat 1), Egremont	טווגכוווכמע					

8 Crosfield Road, Poulton	64 Rodney Street Tranmere	Flat, 50 Liscard Road Egremont	32 Patten Street Birkenhead	Flat 3 2 Ash Road Tranmere	2 Sandhey Road Meols	19 Dawson Avenue Birkenhead
16 Hawthorn Lane , Bromborough	4 Sussex Close Pensby	2 Kingsmead Road South Oxton	48 Westbourne Road Birkenhead	14 Mallaby Street Birkenhead	61 Lea Road Egremont	5 Poplar Terrace New Brighton
Flat 3 Sandbanks The Kings Gap , Hoylake	77 Pasture Avenue Moreton	65 Brassey Street Birkenhead	60 Littledale Road Egremont	40 Oakwood Drive Bidston	18 Richmond Street New Brighton	Flat B 1 Grange Mount Birkenhead
, 43 Elmswood Road, Tranmere	56 Gorsefield Road Oxton	12 Patten Street Birkenhead	163 East Float Quay Dock Road Seacombe	12 Mulberry Road Rock Ferry	33 Raffles Road Tranmere	3 Linden Grove New Brighton
3 Moorland Road, Tranmere	111 Craven Street Birkenhead	242 Claughton Road Birkenhead	89 Grasswood Road Woodchurch	41 Town Lane Higher Bebington	First Floor Flat 55 Malpas Road Liscard	16 Victoria Road Tranmere
Shop 47A Arrowe Park Road , Upton	8 Exeter Road Liscard	Flat 2 15 Douglas StreeEtP03 Birkenhead	Flat 4 292 Laird Street Birkenhead	2 Orchard Place Bromborough	22 Rose Mount Park Rose Mount Close Oxton	94-94A Bidston Avenue Claughton
4 Merseyview , Higher Bebington	53 Willmer Road Tranmere	Flat 1 31 Devonshire REoaPd03 Oxton	78 Town Road Tranmere	4 Bexley Court Chetwynd Road Oxton	Flat B 101 Rowson Street New Brighton	The Wilderness 32 Quarry Road AE1ast Heswall
31 Tudor Road, Tranmere	Flat 1 34 Sandstone Drive Newton	29 Brunswick Mews Birkenhead	Flat 2 292 Laird Street Birkenhead	11 Dawpool Cottages Telegraph Road Caldy	1 Roxburgh Avenue Tranmere	3 Kingsdale Avenue Rock Ferry
Flat 2 34 King Street, Egremont	18 Haydock Road Egremont	539 Price Street Birkenhead	Flat 1 97 Westbourne RAo1ad Birkenhead	5 Dunraven Road West Kirby	3 Victoria Drive West Kirby	4 Springfield Avenue Newton
11 Seafield Road, New Ferry	13 The Wiend Tranmere	89 Bedford Road Rock Ferry	40 Clarence Road Seacombe	7A Hilbre Road West Kirby	1 Darmonds Green West Kirby	10 Norton Road West Kirby
Flat 1A 18 Bidston Road, Oxton	301 Spital Road Bromborough	17 Holt Hill Terrace Tranmere	Flat 2 3 Waterloo Road New Brighton	91 Arrowe Park Road Upton	30 Rufford Road Poulton	Flat B 70 Balls Road Oxton
2 Thorburn Court Thorburn Road, New Ferry	Flat 2 4 Devonshire Place Oxton	91 Bedford Road Rock Ferry	34 Belmont Drive Pensby	11 The Beacons South Drive Gayton	171 Seabank Road New Brighton	48 Burford Avenue Liscard
GFF 63 albany Road, Rock Ferry	28 Patten Street Birkenhead	93 Bedford Road Rock Ferry	Greenacre Court Residential Ho8m Meeols Drive Hoylake	2 The Village Bebington	38 Charlotte Road Egremont	66 Durley Drive Prenton
2 Glyn Road, Liscard	7 Mossy Bank Road Egremont	4 Cresson Bidston Road Oxton	52 Broadway Greasby	2 The Village Bebington	239 Leasowe Road Leasowe	89 Cheviot Road Prenton
77 Grove Road, Rock Ferry	199 Beckwith Street Birkenhead	58 Faversham Way Rock Ferry	26 Rappart Road Egremont	2 The Village Bebington	Flat 3 15 Lawrence Court Highfield South	30 Radley Road Liscard
13 Victoria Road, Tranmere	Flat 2 12 Alexandra Road Birkenhead	60 Faversham Way Rock Ferry	74 Derby Road Tranmere	2 The Village Bebington	Flat 15A Broadway Higher Bebington	184 Tollemache Road Birkenhead
12 Thorburn Court Thorburn Road, New Ferry	Flat 9 137 Borough Road Seacombe	34 Windsor Street New Brighton	Flat 8 Somerset House New Chester RoaAd1 Rock Ferry	2 The Village Bebington	7C Holland Road Egremont	6 Edenhurst Avenue Egremont
17 Queenswood Avenue , Higher Bebington	2B Briardale Road Seacombe	240 Claughton Road Birkenhead	34 Bishop Road Poulton	11 Banff Avenue Eastham	107 Liscard Road Liscard	47 Gilroy Road Newton
539 New Chester Road , Bromborough	51B Poulton Road Seacombe	39 Edith Road Seacombe	6 Lever Avenue Seacombe	55 Wheatland Lane Seacombe	7 Seaview Avenue Liscard	33 Ridgemere Road Pensby
	Flat 1 15 Douglas Street Birkenhead	3 Clifton Road Tranmere	83 Grosvenor Road Claughton	3 Witley Close Moreton	42 Cedar Avenue Higher Bebington	Flat 3 53 Grange MounAt 1 Birkenhead
	108A Argyle Street Birkenhead	35 Hinderton Road Tranmere	40 Harrowby Road Tranmere	Ground Floor Flat, 5 Meols DriveHoylake	70 Royden Road Upton	129 Brimstage Road Barnston
	Flat A, 23 Hamilton Square Birkenhead	15 Kings Court Kings Mount Oxton	25 Brentwood Street Poulton	26 Crofton Road Tranmere	105 Fishers Lane Pensby	68 Church Road Tranmere
	Flat 4 15 Douglas Street Birkenhead	Flat 2 43 Brougham Road Seacombe	Flat 1 82 Birkenhead RAo d Seacombe	15 Charlotte Road Egremont	2 Sandridge Road Pensby	73 Brookhurst Avenue Bromborough
	Flat D 23 Hamilton Square Birkenhead	3 Richmond Street New Brighton	Ballynanty Court Residential Ho1m Heertford Drive Egremont	Premier Care Ltd 43683 Clifton Crescent	Ground Floor Flat 2 5 Euston Grove Birkenhead	9 Tilston Road Liscard
	204 Cleveland Street Birkenhead	495 Old Chester Road Rock Ferry	58 Bridle Road Eastham	10 Gordon Road New Brighton	206 Cleveland Street Birkenhead	9 Heys Avenue Bromborough
	34 The Grove Poulton	Flat 46 King Street HMS1 Egremont	10 Paterson Street Birkenhead	30 Portland Street Birkenhead	9 Frankby Road Meols	7 Grampian Avenue Moreton
	26 Harrowby Road Tranmere	20 Sherlock Lane Poulton HMS1	41A Arrowe Park Road Upton	24 Aylsham Drive Upton	5 Stonehill Avenue Bebington	5 Spencer Avenue Moreton
	First Floor Flat 8 Lorne Road Oxton	19 Frodsham Street Tranmere	Flat 15 Somerset House New Chester RoaAd1 Rock Ferry	37 West Knowe Bidston Road Oxton	30 Rocklands Avenue Higher Bebington	Flat 3 Broadway Higher BebingtonCH63
	27 Buccleuch Street Birkenhead		38 Larch Road Tranmere	Gayton House 46 Well Lane Gayton	Stone Court Ingestre Road Oxton	28A Bebington Road Tranmere
	18 Avon Street Birkenhead		10 Churchill Avenue Birkenhead	34 Nursery Close Oxton	20 Alfred Road Oxton	12 Newling Street Birkenhead
	43 Menai Street Birkenhead		103 Harrowby Road Tranmere	Flat 1 2 Ash Road Tranmere	7 Alexandra Road Birkenhead	61A Seaview Road Liscard
	30 Paterson Street Birkenhead		10 Mersey Walk Tranmere	2 Rose Mount Park Rose Mount ClosAe1 Oxton	37 Rivington Road Poulton	8E North Drive New Brighton
	38 Lincoln Street Birkenhead		Flat 1 292 Laird Street Birkenhead	Flat 4 6 Hamilton SquaEreP03 Birkenhead	Flat 3 132 Mill Lane Liscard	53 Oakleigh Grove Bebington

208 Cleveland Street Birkenhead	48 Gautby Road Bidston	14 Willmer Road Tranmere EP03	21 Prospect Vale Liscard	155 Leasowe Road Wallasey Village
14 Kenilworth Road Egremont	16 Malvern Road Wallasey Village	34 Gothic Street Rock Ferry EP03	57 Murrayfield Drive Leasowe	40 Kirkland Avenue Tranmere
53 Wright Street Egremont	Flat 4 8 Caroline Place Oxton	Flat 4 11 Ashville RoadEP03 Birkenhead	Underhill Hill Top Lane Gayton	76 New Ferry Road New Ferry
40 Kenilworth Road Egremont	10 Grosvenor Place Claughton	Flat 3 83 Egerton StreeEt P03 New Brighton	72 Derby Road Tranmere	69 Corniche Road Port Sunlight
2 Kinglake Road Egremont	75 Holt Hill Tranmere	Flat 1 59 Wright StreetEP03 Egremont	Flat 3 26 Park Road South Birkenhead	3 Shaw Street Hoylake
80 Greenwood Lane Egremont	Flat 1 102 Victoria RoaAd1 Tranmere	47 Whitford Road Tranmere EP03	19 Carlton Road Oxton	6 Anstey Close Moreton
Top Floor Flat 20 Crescent Road Egremont	148 East Float Quay Dock Road Seacombe	53 Whitford Road Tranmere EP03	18 Albemarle Road Seacombe	22 Kingsmead Road South Oxton
6 Ripon Street Tranmere	138 East Float Quay Dock Road Seacombe	54 Fountain Street Tranmere EP03	Flat 20 Royal Court Rock Lane West Rock Ferry	109 Mark Rake Bromborough
38 Hampden Road Tranmere	41 Priory Wharf Birkenhead	8 Alvanley Place Birkenhead EP03	91 Briardale Road Oxton	Flat 12 Village Court Village Road
17 Westbank Road Tranmere	9 Ilchester Road Seacombe	1 Clarence Road Seacombe EP03	The Shieling 60 Pipers Lane Heswall	13B Kings Mount Oxton
	97 Paterson Street Birkenhead	Flat 4, 140 Whetstone LaneEP03 Tranmere	The Porch Raby Road Thornton Hough	7 Sandcliffe Road Wallasey Village
	143 East Float Quay Dock Road Seacombe	Flat 4 5 Cearns Road EP03 Oxton	Flat 2 18 Queens Road Rock Ferry	Flat B 7 Alpha Drive Rock
	23 Kenilworth Road Egremont	62 Westbourne Road Birkenhead EP04	44 Harrowby Road Tranmere	84A Seabank Road Egremont
	Flat, 102 Vittoria Street Birkenhead	Flat 2 37 Grange MounEt P04 Birkenhead	105 St David Road Eastham	14 Felicity Grove Moreton
	71 Poulton Road Seacombe	35 Edith Road Seacombe EP04	32 Berwick Avenue Eastham	16c Cumberland Road New Brighton
	Flat 5 Royal Court Rock Lane WestEP02 Rock Ferry	63A Poulton Road Seacombe EP04	32 Rowson Street New Brighton	12 Oakridge Road Bromborough
	20 Sunfield Road Moreton	380 Laird Street Birkenhead EP05	Flat 6 45 Bidston Road Oxton	First Floor Flat 2 Beresford Road Oxton
	62 Faversham Way Rock Ferry	Flat 5 22 Tapestry GardEePn0s5 Birkenhead	Flat 11 The Kings Gap Hoylake	33 Highfield Grove Rock Ferry
	Flat 4 43 Brougham RoEaPd03 Seacombe	130 Conway Street Birkenhead EP05	151 New Chester Road New Ferry	1 Longfield Close Greasby
	Top Flat, 14 Wellington RoadEP03 Oxton	Bedsit 1 130 Conway StreEePt 5 Birkenhead	52 Frobisher Road Leasowe	8 Ferndale Avenue Frankby
	6 Brinsworth House Grosvenor RoadEP03 Claughton	Bedsit 2 130 Conway StreEePt 5 Birkenhead	13 Elm Terrace Hoylake	89 Briardale Road Oxton
	Flat A 22 King Street Egremont	Bedsit 3 130 Conway StreEePt 5 Birkenhead	36 Elm Avenue Upton	25 Priory Road Seacombe
	34 Rudgrave Square Egremont	Bedsit 4 130 Conway StreEePt 5 Birkenhead	26 Arkwood Close Bromborough	34 Guildford Street Egremont
	115 Priory Wharf Birkenhead	Bedsit 5 130 Conway StreEePt 5 Birkenhead	7 Priory Wharf Birkenhead	3 Hilton Grove West Kirby
	9 Lever Avenue Seacombe	128 Hinderton Road Tranmere EP05	18 School Lane Meols	16 Victoria Gardens Shrewsbury RoadCH43 1TH
	319 Wheatland Lane Seacombe	174 Rodney Street Tranmere EP05	14 Dawson Avenue Birkenhead	95 Beaconsfield Road New Ferry
	26 Patten Street Birkenhead	12 Napier Road New Ferry EP05	52 Sandridge Road New Brighton	4 Acuba Grove Tranmere
	Flat 1 43 Brougham RoEaPd03 Seacombe	Flat 3 33 Hamilton SquEarPe05 Birkenhead	120 Norwood Road Poulton	Flat 3, The Grange, 506 Old Chester Road, Rock Ferry
	17 Alwen Street Birkenhead	30 Larch Grove Bidston EP05	13 Cambridge Road Bromborough	Ganilly 9 Gayton ParkwaAy1 Gayton
	Flat 2 1 John Street Birkenhead	1 Bedford Avenue Rock Ferry EP05	Barnston Towers Mansion Flat 5 10 Barnston ToweCrsH	Bergblick Cottage Drive EaAs1t Gayton
	First Floor Flat, 14 Wellington RoOaxdton	Flat 2 175 Bedford RoaEdP05 Rock Ferry	50 Derwent Road Higher Bebington	1 The Beeches Highfield South Rock
	Flat 3 7 Euston Grove Birkenhead	5 Watson Court Argyle Street EP05 Birkenhead	91 Quarry Avenue Bebington	839 Borough Road Tranmere
	62 Priory Wharf Birkenhead	56 Holt Road Tranmere EP05	56 Dalmorton Road New Brighton	40 Heathdale Manor Heath Road Bebington

10 Brimstage Street Oxton 42 Mulberry Road Rock Ferry	13 Lever Terrace Tranmere EP05 23 Park Road Poulton HMP1	30 Vicarage Grove Egremont 53 Lea Road Egremont	170 Leasowe Road Wallasey Village 457 Woodchurch Road Prenton
Flat 3 44 Waterloo RoaEdP03 New	St Margarets Sisters Of Charity	Flat 1 1B Sandon Road Egremont	4 Crosfield Road Poulton
Brighton	MCoenrsveeyn tLane SouHtMh R1	C	
Flat 2 44 Waterloo RoaEdPO3 New Brighton	29 Liversidge Road Tranmere HMT1	Flat 3 18 Queens Road Rock Ferry	52 Geneva Road Seacombe
Flat 1 44 Waterloo RoaEdPO3 New Brighton	18a Grange Mount Birkenhead SL01	52 King Street Egremont	103 Paterson Street Birkenhead
Ground Floor Front, 14 Wellington Road Oxton	20 Shaw Street Tranmere SL01	9 Parkbridge Road Tranmere	4 Claughton Place Birkenhead
Ground Floor Rear, 14 Wellington Road Oxton	6 The Lindens Alfred Road SL01 Oxton	73 Circular Drive Greasby	Flat 184 Borough RoaEdPO4 Seacombe
9 St Elmo Road Egremont	117 Grange Road West Birkenhead SL01	Ground Floor Flat 1 South Road West Kirby	57 Harrowby Road Tranmere
36C Liscard Road Egremont	Flat 5 3 Alexandra RoaSdL01 Birkenhead	First Floor Flat 1 South Road West Kirby	52 Harrowby Road Tranmere
Flat 1 2 Hinderton RoadEP03 Tranmere	82 Westbourne Road Birkenhead SL01	72 Acre Lane Bromborough	5 Dundonald Street Birkenhead
Flat 3 2 Hinderton RoadEP03 Tranmere	Flat 7, 140 Whetstone Lane Tranmere SL01	142 Rodney Street Tranmere	34 Water Street Birkenhead
29 Townsend Street Bidston	71 Whitford Road Tranmere SL02	141 Hinderton Road Tranmere	44 Argyle Street South Tranmere
58 Bidston Road Oxton	6 Harrowby Road Tranmere SL02	3 Aigburth Grove Moreton	Flat 4 56-58 Market StrEeePt05 Birkenhead
Flat 4 31 Devonshire REoaPd03 Oxton	7 Hood Street Poulton SL03	Flat 3 6 Salisbury Road New Brighton	54 Holt Hill Tranmere
17 Ethel Road Seacombe	14 Liscard Road Seacombe SL03	4b Shrewsbury Road West Kirby	Flat 3 56-58 Market StrEeePt05 Birkenhead
17 Cole Street Birkenhead	Flat 1 18 King Street SL04 Egremont	Flat 20, The Links Howbeck Road Oxton	16 Water Street Birkenhead
Flat 3 43 Brougham RoEaPdO3 Seacombe	7 St Elmo Road Egremont SL04	12 Lea Road Egremont	1 Water Street Birkenhead
34 Patten Street Birkenhead	22 Church Gardens Egremont SL04	27A Egremont Promenade Egremont	37 Napier Road New Ferry
19 Wycliffe Street Rock Ferry	9 St Lucia Road Egremont SL04	Flat 4 17 Alexandra Road Birkenhead	22 Caerwys Grove Tranmere
25 Jessamine Road Tranmere		Flat 6 17 Alexandra Road Birkenhead	12 Hawarden Avenue Birkenhead
Vacant Shop 63 Brassey StreeHtMB1 Birkenhead		20 Elmswood Road Tranmere	11 Radnor Place Birkenhead
94 Craven Street Birkenhead		19 Brownlow Road New Ferry	Flat 122 Oxton RoadSL01 Birkenhead
25 Morley Avenue Birkenhead		8 Osborne Road New Brighton	43 Grange Mount Birkenhead
18 Trentham Road Poulton		169 Berkeley Court Childwall Green	Flat 1 17 Alexandra RoSadL01
		Woodchurch	Birkenhead
57 Palatine Road Seacombe		28 Rockville Street Rock Ferry	Flat 11 Grange MounSt Birkenhea
12A King Street Egremont 1 Holborn Hill Tranmere		376 Laird Street Birkenhead 29 Bayswater Road Wallasey	104 Harrowby Road Tranmere 31 Walker Place Tranmere
		Village 539 Price Street Birkenhead	106 Harrowby Road Tranmere
		9 Harlech Street Seacombe	115 Elmswood Road Tranmere
		4 Carr House Lane Moreton	41 Fountain Street Tranmere
		2A Grove Road Hoylake	142 Harrowby Road Tranmere
		3 Mostyn Street Poulton	58 Harrowby Road Tranmere
		Flat 15, Dures Court 8 Park Road West Claughton	43 Whitford Road Tranmere
		2 Compass Court North Drive	70 Harrowby Road Tranmere
		14A Claughton Firs Oxton	116 Harrowby Road Tranmere

Wirral Council

56 Birch Road Oxton 126 Harrowby Road Tranmere 69 Gotham Road Spital Flat 5 17 Alexandra Road Birkenhead 38 Nursery Close Oxton 26 Anderson Close Irby Flat 1 Dures Court Park Road 23 Bertram Drive Meols 263 Spital Road Bromborough 42 St Andrews Road Bebington 41 Lower Green Woodchurch 73 Harrowby Road Tranmere 47 Talbot Court Village Road C Flat 11 15 Lawrence Court Hig South

| ISSUE | 9 January 2020

	124 Derby Road Tranmere
e	56 Harrowby Road Tranmere
	20 Florence Road Seacombe
	65A Poulton Road Seacombe
	Flat 1 1 Hood Street Poulton
	33 Florence Road Seacombe
West	41 Edith Road Seacombe
	49A Poulton Road Seacombe
า	75 Brougham Road Seacombe
n	36 Ilchester Road Seacombe
	35 Mainwaring Road Seacombe
	78 Trafalgar Road Egremont
Oxton	Flat 1 70 King Street Egremont
ghfield	24 Wright Street Egremont

Appendix B

Past Housing Delivery Potential for Double Counting Analysis

2011/12 to 2018/19

B1 Double Counting Analysis on Past Housing Delivery

Note - These timings may not be from the Note - General Housing Figures are from the AMR housing completions spreadsheets. Source: same and are from different points of the https://www.wirral.gov.uk/planning-and-building/local-plans-and-planning-policy/developmentmonitoring year 2011/12 2012/13 2013/14 2014/15 2015/16 2016/17 2017/ General Empty Homes Gener Housing Housing Housing Housing Housing Housing Housi 80 Withens Lane 21, Willmer 18 Earlswood Flat 2 176 1 Trafalgar Flat 3, 9 Palmer 11 Liversidge 36 Kings 4a The 50 Crofton 19 Heath 13 Housing Village, Road. Poulton Deliverv Close, Mews Court Road Liscard Stonehouse Dunra Close. Road. Road. Noctorum Tranmere Bromborough Bebington Bebington Bebington Road Wallasey Moreton Hoylake Tranmere West Road, Village Bromborough Redstones Flat 1 55 20 Earlswood 65 Big 1 The 71A Market 35 Plumer 10 Beverley 31A Acres 14 Eleanor Court 5A, Frrancon 28 Craven Flat 2, Liscard Road, Road New Farm, Arrowe Close, Meadow Hawthornes, Street Drive, Road, Withens Lane Drive, Higher Street Dunra Brook Lane, Egremont Moreton Road Rock Ferry Hoylake Birkenhead Ferry Bebington Liscard Bebington Birkenhead West Irby Woodchurch 58a Rock 10 The 168 Bolton Redstones 94 Curlew Flat 2 5 Apartment 5, Larton China 31B Acres 8 Briardale Road Hadleigh 9 Galtres Court 67A, S Farm, Arrowe Way, Lane West, Stanley Road Hawthornes, Road East Wirral House, Farm Lane Road, Oxton House, 1 Galtres Park Road, Higher Brook Lane, Moreton Rock Ferry **New Ferry** Rock Ferry New Ferry 292 Laird Newton Bebington Woodend Seaco BebingtonCH63 Street, Stables, Irby Birkenhead Marsh Lane, Bebington 11 The 5E Morello Rimmer East 58b Rock Flat 4 5 55 Allport Apartment 6. Flat 1 70 Park 1A Toleman 13 Shrewsbury Miller House. 26 Craven 16A. D Drive, Spital 4 King Lane West, Stanley Road Hawthornes, Lane Wirral House, Road Avenue, Road Oxton Apartment 1, Street Road, George Drive, Rock Ferry New Ferry Rock Ferry Bromborough 292 Laird SoAu1th Bebington 2A Church Birkenhead Tranm Birkenhead Egremont Street, Road, Birkenhead Bebington 6 Castlefields, 11 Allerton 58c Rock 58 Clover 12 The 16 Coniston Apartment 1, Flat 5 14 101 Beckwith 57 Victoria Road Miller House, Grange Hill 16B, C Leasowe Grove, Lane West, Drive Bidston Hawthornes, Avenue Wirral House, Slatey Road Street, Tranmere Apartment 2, Cottage Road, Tranmere Rock Ferry Rock Ferry Noctorum 292 Laird Oxton Birkenhead 2A Church Grange Old Trann Street, Road, Road West Birkenhead Bebington Kirby 6 Chapel 7 Finstall 58d Rock Flat 3 4 14 The 219A Hoylake Flat 2 102 12 Morley Apartment 2, Social 93 Beckwith Miller House, 26A Devonshire Wirral House, Hawthornes, Services Res Victoria RoaAd1 Edinb View Road, Spital Lane West, Road Street Apartment 3, Avenue Eastham Rock Ferry Place Oxton Rock Ferrv Moreton 292 Laird Home 96 Birkenhead Tranmere 2A Church Birkenhead Drive. Street, Manor Road Road, Prento Birkenhead Liscard Bebington 8 Chapel 72 Rock Lane 71 Flat 4 4 15 The 11 Larch Apartment 3, 114 Manor 95 Beckwith Flat 3 102 Miller House, 11 Thorstone 2, St A Hawthornes, View, West, Rock Bromborough Devonshire Road Wirral House, Road Liscard Street, Victoria RoaAd1 Apartment 4, Drive Irby Place, Eastham Ferry Road, Place Oxton Rock Ferry Tranmere 292 Laird Birkenhead Tranmere 2A Church Birker Bromborough Street, Road, Birkenhead Bebington 50 Clover 34 Larch Road 10 Chapel 73 Flat 5 4 16 The 10 Willow 25 Ashford 97 Beckwith Flat 5 102 Miller House, 4, St A Apartment 4. View, Drive, Bromborough Hawthornes, Court Wirral House. Road Oxton Street. Victoria RoaAd1 Apartment 5, Tranmere Place, Devonshire 2A Church Eastham Bidston Road. Place Oxton Rock Ferry Grosvenor 292 Laird Birkenhead Tranmere Birker Bromborough RoadNew Street. Road. Brighton Birkenhead Bebington 12 Chapel 37 Rake Lane 75 85 St David 17 Morecroft 27 Harcourt 5 Milner 6 Tudor Road 99 Beckwith 1A Cleveland Miller House, 4 Town Road 6, St A View, , Liscard Bromborough Road Road, Rock Street Avenue, Tranmere Street, Street Apartment 6, Tranmere Place, Eastham Birkenhead Birkenhead Birkenhead Birkenhead 2A Church Birker Road, Eastham Ferry Bromborough Road,

Bebington

| Issue | 9 January 2020

/18	
ral ing , 25, aven, Kirby	Empty Homes 19 Manor Road Hoylake
, 25, aven, Kirby	23 Bridge Road West Kirby
St Pauls ombe	5 Victoria Gardens Shrewsbury RoaAd1 Oxton
Dingle , nere	22 Shackleton Road Leasowe
Dingle , nere	23 Harvey Avenue Greasby
urgh , on	22 Woodburn Boulevard Higher Bebington
Anne's , nhead	8 Mossy Bank Road Egremont
Anne's , nhead	9 Devon Avenue Liscard
Anne's , nhead	22 Seaview Avenue Eastham

14 Chapel View, Eastham	Flat 5 38 Kingsland Road, Oxton	77 Bromborough Road, Bromborough	87 Harrowby Road Tranmere	17 The Hawthornes, Rock Ferry	46 Buccleuch Street Birkenhead	7 Milner Avenue, Birkenhead	10 Patten Street Birkenhead	1 Albert Laver Close, Birkenhead	8 Daffodil Road Claughton	Toms Lodge, 3 Woodend Stables, Marsh Lane, Bebington	20 Lycett Road Wallasey Village	8, St Anne's Place, Birkenhead	8 Alexandra Appartments 41 Victoria Road Tranmere
26 Sandy Lane, Irby	Flat 2 20 King Street, Egremont	Leverhulme Court 4 Quarry Road East, Bebington	88 Market Street Hoylake	18 The Hawthornes, Rock Ferry	16 Patten Street Birkenhead	38 Plumer Drive, Birkenhead	4 Marfords Avenue Bromborough	10 Albert Laver Close, Birkenhead	18A St Anne Street Birkenhead	181, Laird Street, Birkenhead	122 Derby Road Tranmere	10, St Anne's Place, Birkenhead	7 Salacre Terrace Upton
9 Colbert Close, Upton	609 Woodchurch Road , Prenton	33 Farr Hall Drive, Heswall	7 Ambleside Avenue Moreton	19 Morecroft Road, Rock Ferry	60 Moorland Road Tranmere	36 Plumer Drive, Birkenhead	7 Rockville Street Rock Ferry	11 Albert Laver Close, Birkenhead	75 Mount Road Tranmere	33, Bidston Green Drive, Beechwood	2 Rake Lane Liscard	12, St Anne's Place, Birkenhead	13 Wellington Road Oxton
3 Proudman Drive, Beechwood 7 Proudman Drive, Beechwood	42 Hinderton Road , Tranmere 16 Solway Street , Birkenhead	Flat 1 Maurice Jones Court, Moreton Flat 2 Maurice Jones Court, Moreton	2A Alpha Drive Rock Ferry Flat 2 21 Kingsland Road Oxton	2 The Hawthornes, Rock Ferry 21 Morecroft Road, Rock Ferry	47 Cross Hey Avenue Noctorum 9 Belmont Road New Brighton	Flat, 330 St Annes Street, Birkenhead Flat 1, 41 Old Bidston Road, Birkenhead	34 Demesne Street Seacombe Flat 28, The Grange 506 Old Chester Road Rock Ferry	12 Albert Laver Close, Birkenhead 2 Albert Laver Close, Birkenhead	28 Greenville Close Bebington 95 Pensby Road Heswall	35, Bidston Green Drive, Beechwood 37, Bidston Green Drive, Beechwood	193 Pensby Road Heswall Flat 9 1 Stanley Road New Ferry	11, Mersey Walk, Tranmere 9, Mersey Walk, Tranmere	32 Demesne Street Seacombe 96 Serpentine Road Liscard
5 Proudman Drive, Beechwood	153 Paterson Street , Birkenhead	11a Plymyard Avenue, Bromborough	1 Thorburn Court Thorburn Road New Ferry	23 Morecroft Road, Rock Ferry	Flat 3 97 Westbourne RAo1ad Birkenhead	Flat 2, 41 Old Bidston Road, Birkenhead	3 Cedar Street Tranmere	3 Albert Laver Close, Birkenhead	Flat 2 7 Queens Road Rock Ferry	39, Bidston Green Drive, Beechwood	49 Rappart Road Egremont	7, Mersey Walk, Tranmere	78A Trafalgar Road Egremont
9 Proudman	91 Victoria	44 Stanley	34 Elderwood Road	25 Morecroft Road, Rock	Flat 3 9	Flat 3, 41 Old Bidston Road,	136A Saabaak	4 Albert Laver	Flat 6 292 Laird Street	41, Bidston	29 Wright Street	5, Mersey Walk,	7 Heywood Boulevard
Drive, Beechwood	Road <i>,</i> Tranmere	Road, Bebington	Tranmere	Ferry	Allerton Road Tranmere	Birkenhead	Seabank Road New	Close, Birkenhead	Birkenhead	Green Drive, Beechwood	Egremont	Tranmere	Thingwall
11 Proudman Drive, Beechwood 28 Proudman Drive, Beechwood	7 Oakdale Road , Seacombe 3 Arnold Street , Liscard	23 Carpenters Lane, West Kirby 11 Kirket Close, Bebington	Flat 1 5 Stanley Road New Ferry 1A Yelverton Road Tranmere	27 Morecroft Road, Rock Ferry 29 Morecroft Road, Rock Ferry	596A New Chester Road Rock Ferry 22 Castle Street Birkenhead	Flat 4, 41 Old Bidston Road, Birkenhead Flat 5, 41 Old Bidston Road, Birkenhead	Brighton 1 Wilton Road Rock Ferry 211a Seaview Road Liscard	5 Albert Laver Close, Birkenhead 6 Albert Laver Close, Birkenhead	2 Brentwood Street Poulton 23 Birchwood Avenue Birkenhead	43, Bidston Green Drive, Beechwood 45, Bidston Green Drive, Beechwood	22 Fearnley Road Tranmere 8 Devon Avenue Liscard	3, Mersey Walk, Tranmere 4, Mersey Walk, Tranmere	65 Grove Road Wallasey Village 2 Charlesville Court Charlesville Oxton
32 Proudman Drive, Beechwood	5 Hill View Drive , Upton	1 Riverview , Tranmere	99 Palm Grove Oxton	3 The Hawthornes, Rock Ferry	18 Patten Street Birkenhead	Flat 6, 41 Old Bidston Road, Birkenhead	14 St Marks Court Devonshire Road Oxton	7 Albert Laver Close, Birkenhead	65 Sumner Road Claughton	47, Bidston Green Drive, Beechwood	34 Westbourne Road Birkenhead	6, Mersey Walk, Tranmere	74 Davenham Avenue Oxton
30 Proudman Drive, Beechwood	2 Solway Street , Birkenhead	1 Riverview , Tranmere	51 Lymington Road Liscard	31 Morecroft Road, Rock Ferry	61 Bridle Road Eastham	Flat 6, 41 Old Bidston Road, Birkenhead	13 Cecil Road Liscard	8 Albert Laver Close, Birkenhead	7 Mather Road Oxton	49, Bidston Green Drive, Beechwood	4 Riversdale Court Meols Drive West Kirby	8, Mersey Walk, Tranmere	2 St Johns Road Eastham
15 Proudman Drive, Beechwood	47 Guildford Street , Egremont	2 Riverview , Tranmere	88A Bedford Road Rock Ferry	33 Morecroft Road, Rock Ferry	6 Melloncroft Drive Caldy	49 School Lane, Bidston	3 Clarence Road Seacombe	9 Albert Laver Close, Birkenhead	261 Leasowe Road Leasowe	81A, Duke Street, Birkenhead	23 Ingleby Road New Ferry	10, Mersey Walk, Tranmere	76 East Float Quay Dock Road Seacombe
24 Proudman Drive, Beechwood	12 Boulton Avenue , New Ferry	2 Riverview , Tranmere	Talbot Ridge 7A Fairclough Lane Oxton	35 Morecroft Road, Rock Ferry	Flat 6 12 Forest Road Claughton	51 School Lane, Bidston	21 Wright Street Egremont	128 Laird Street, Birkenhead	Flat 7 Roselee Court New Chester RoaAd1 Rock Ferry	Annexe, 30 Westwood Road, Bidston	8A St Anne Street Birkenhead	12, Mersey Walk, Tranmere	87 Prenton Road East Tranmere
26 Proudman Drive, Beechwood	29 York Road ,Poulton	3 Riverview , Tranmere	24 Tudor Road Tranmere	37 Morecroft Road, Rock Ferry	59 Park Road East Birkenhead	52 Farmfield Drive, Beechwood	Flat 3 70 Park Road SoAu1th Birkenhead	130 Laird Street, Birkenhead	63 Holt Road Tranmere	1B, Willmer Road, Tranmere	27 Dundonald Street Birkenhead	14, Mersey Walk, Tranmere	113 Market Street Hoylake

22 Proudman Drive, Beechwood 20 Proudman	10 Newling Street , Birkenhead Flat 2 108	3 Riverview , Tranmere 4 Riverview ,	2A Alpha Drive Rock Ferry 2 Alpha Drive	39 Morecroft Road, Rock Ferry 4 The	10 Birket Close Leasowe 20 Pool Bank	54 Farmfield Drive, Beechwood 56 Farmfield	5 Kinglake Road Egremont 34 Parkstone	1 Milner Avenue, Birkenhead 10 Milner	26 Orchard Road Moreton Flat 4 19	2, Lorn Street, Birkenhead 38A, Grange	17B Beresford Road Oxton 54 Moorland	16, Merse Walk, Tranmere 18, Merse
Drive, Beechwood	Victoria Road, New Brighton	Tranmere	Rock Ferry	Hawthornes, Rock Ferry	Port Sunlight	Drive, Beechwood	Road Tranmere	Avenue, Birkenhead	Kingsland RoaAd1 Oxton	Road West, Birkenhead	Road Tranmere	Walk, Tranmere
18 Proudman Drive, Beechwood	1 Middlewood Noctorum Road, Noctorum	5 Riverview , Tranmere	10 Shepherd Close Greasby	41 Morecroft Road, Rock Ferry	Home Farm 16 Mill Lane Greasby	58 Farmfield Drive, Beechwood	10 Seymour Street Tranmere	12 Milner Avenue, Birkenhead	5 Cheverton Close Woodchurch	38B, Grange Road West, Birkenhead	Flat 2 26 Rudgrave Square Egremont	20, Merse Walk, Tranmere
16 Proudman Drive, Beechwood	8 Vulcan Close , Claughton	6 Riverview , Tranmere	92 New Ferry Road New Ferry	43 Morecroft Road, Rock Ferry	9 Winstanley Road New Ferry	60 Farmfield Drive, Beechwood	49 Wethersfield Road Noctorum	14 Milner Avenue, Birkenhead	62 Westbank Road Tranmere	87B, Park Road East, Birkenhead	83 Hinderton Road Tranmere	22, Merse Walk, Tranmere
14 Proudman Drive, Beechwood	Flat 2 32 Elm Grove, Tranmere	7 Riverview , Tranmere	Third Floor Flat 24 Hamilton Square Birkenhead	45 Morecroft Road, Rock Ferry	25 Ivydale Road Tranmere	62 Farmfield Drive, Beechwood	5 Hartismere Road Seacombe	16 Milner Avenue, Birkenhead	12 St Marks Court Devonshire Road Oxton	Apartment 1, 25 Hamilton Square, Birkenhead	4 Sycamore Avenue Upton	24, Merse Walk, Tranmere
10 Proudman Drive, Beechwood	27 Brackendale New Hey Road, Woodchurch	8 Riverview , Tranmere	40 Liscard Road Egremont	5 The Hawthornes, Rock Ferry	9 Arrowe Avenue Moreton	64 Farmfield Drive, Beechwood	10 Allerton Grove Tranmere	17 Milner Avenue, Birkenhead	14 Compass Court North Drive	Apartment 1, 37 Hamilton Square, Birkenhead	28 Demesne Street Seacombe	Flat 1, 60, Chester Road, Tranmere
8 Proudman Drive, Beechwood	48 Clover Drive , Bidston	9 Riverview , Tranmere	21 Napier Road New Ferry	539 New Chester Road, Rock Ferry	24 Lucerne Road Seacombe	66 Farmfield Drive, Beechwood	54 Poulton Road Seacombe	18 Milner Avenue, Birkenhead	2 Woodhey Road Higher Bebington	Apartment 1, 38 Hamilton Square, Birkenhead	9 Albemarle Road Seacombe	Flat 2, 60, Chester Road, Tranmere
1 Proudman Drive, Beechwood	8 Woodburn Drive , Gayton	10 Riverview , Tranmere	7 Dee View Road Heswall	541 New Chester Road, Rock Ferry	523 Price Street Birkenhead	68 Farmfield Drive, Beechwood	1 Castleway North Leasowe	22 Milner Avenue, Birkenhead	23 Hamlet Road Liscard	Apartment 2, 25 Hamilton Square, Birkenhead	Flat 68 Oxton Road Birkenhead	Flat 3, 60, Chester Road, Tranmere
10 Dorchester Way, Noctorum	15 Mulberry Road , Rock Ferry	11 Riverview , Tranmere	Flat 1 56-58 Market StrAee1t Birkenhead	543 New Chester Road, Rock Ferry	7 Liege House Manorside Close Upton	70 Farmfield Drive, Beechwood	7 The Creek Wallasey Village	23 Milner Avenue, Birkenhead	6 Molyneux Drive New Brighton	Apartment 2, 37 Hamilton Square, Birkenhead	17 The Woodlands Upton	Flat 4, 60, Chester Road, Tranmere
8 Dorchester Way, Noctorum	39 Howson Street , Rock Ferry	12 Riverview , Tranmere	19 Hampden Road Tranmere	545 New Chester Road, Rock Ferry	4 Carrow Close Moreton	1 Beechfield Drive, Beechwood	3 Rosedale Road Tranmere	25 Milner Avenue, Birkenhead	5 Grange Place Birkenhead	Apartment 2, 38 Hamilton Square, Birkenhead	54 Harrowby Road Tranmere	Flat 5, 60, Chester Road, Tranmere
9 Dorchester Way, Noctorum	27 Onslow Road , New Ferry	13 Riverview , Tranmere	50 Craven Street Birkenhead	547 New Chester Road, Rock Ferry	Flat 2, 123 - 125 Grange Road Birkenhead	3 Beechfield Drive, Beechwood	46 Patricia Avenue Bidston	26 Milner Avenue, Birkenhead	73 Cliff Road Liscard	Apartment 3, 25 Hamilton Square, Birkenhead	2 Prices Lane Oxton	Flat 6, 60, Chester Road, Tranmere
65 Stanley Road, New Ferry	575 Price Street , Birkenhead	14 Riverview , Tranmere	14 King Street Egremont	549 New Chester Road, Rock Ferry	Ground Floor Flat 7 Lincoln Drive Egremont	5 Beechfield Drive, Beechwood	120 Elmswood Road Tranmere	27 Milner Avenue, Birkenhead	7 The Summit Liscard	Apartment 3, 37 Hamilton Square, Birkenhead	100 Kings Road Higher Bebington	Flat 7, 60, Chester Road, Tranmere
67 Stanley Road, New Ferry	Flat 3 631 Borough Road, Oxton	15 Riverview , Tranmere	Flat 14 140 Reeds Lane Leasowe	551 New Chester Road, Rock Ferry	Flat 5 123 - 125 Grange Road West	5a Beechfield Drive, Beechwood	4 Harrowby Road South Tranmere	28 Milner Avenue, Birkenhead	97 Fishers Lane Pensby	Apartment 3, 38 Hamilton Square, Birkenhead	Flat 5 12 Alexandra Road Birkenhead	Flat 8, 60, Chester Road, Tranmere
69 Stanley Road, New Ferry	1 Highfield Grove , Rock Ferry	16 Riverview , Tranmere	1 Graham Road West Kirby	553 New Chester Road, Rock Ferry	20 Whitfield Street Tranmere	7 Beechfield Drive, Beechwood	2 Valerian Road Claughton	3 Milner Avenue, Birkenhead	79 Victoria Road Tranmere	Apartment 4, 25 Hamilton Square, Birkenhead	36 Curlender Close Bidston	Flat 9, 60, Chester Road, Tranmere

Mersey lk,	11A Grosvenor Street Liscard
nmere Mersey Ik, nmere	7 Palatine Road Seacombe
Mersey Ik, nmere	41 Macdona Drive West Kirby
Mersey Ik, nmere	47 Albemarle Road Seacombe
Mersey lk, nmere	5 Lambeth Court Queens Road Hoylake
: 1, 60, Old ester ad, nmere	17 Whiteside Close Upton
: 2, 60, Old ester ad,	37 Walker Street Hoylake
nmere 3, 60, Old ester ad,	17B Park Road West Kirby
nmere : 4, 60, Old ester ad, nmere	3 Fieldway Higher Bebington
: 5, 60, Old ester ad,	21 Stevenson Drive Spital
nmere : 6, 60, Old ester ad,	84 Parkside Road Tranmere
nmere : 7, 60, Old ester id,	26 Bayswater Road Wallasey Village
nmere : 8, 60, Old ester ad,	9 Albert Road Oxton
nmere : 9, 60, Old ester ad, nmere	3 Heather Brow Claughton

12A North	Flat 1 83	17 Riverview ,	Flat 1 69	6 The	3	9 Beechfield	42 Exeter	30 Milner	62 Brassey	Apartment 4,	26 Mount	Flat 10, 60,	4 Alwyn
Road, Tranmere	Egerton Street, New Brighton	Tranmere	Poulton Road Seacombe	Hawthornes, Rock Ferry	Sandringham Close New Ferry	Drive, Beechwood	Road Liscard	Avenue, Birkenhead	Street Birkenhead	37 Hamilton Square, Birkenhead	Grove Oxton	Old Chester Road, Tranmere	Gardens Moreton
12 North	4 Wellington	18 Riverview ,	553 New	7 The	160 Belvidere	9a Beechfield	19 Lingham	31 Milner	Ground Floor	Apartment 4,	17 Elmtree	Flat 11, 60,	2 Parkside
Road <i>,</i> Tranmere	Road, Oxton	Tranmere	Chester Road Rock Ferry	Hawthornes, Bock Form	Road Liscard	Drive, Boochwood	Lane Moreton	Avenue, Birkenhead	Flat, 165 Poulton	38 Hamilton	Court Birkenhead	Old Chester	Road Tranmere
Tranmere			ROCK FEITY	Rock Ferry		Beechwood	woreton	Birkenneau	RPoaudIton	Square, Birkenhead	Road Hoylake	Road, Tranmere	
3 Hulme	82	19 Riverview ,	96 Hillburn	8 The	23	7a Beechfield	54 Fender	32 Milner	49 Storeton	Apartment 5,	54 Fairbrook	Flat 12, 60,	10 Grenville
Close, Bromborough	Wheatland	Tranmere	Drive Bidston	Hawthornes, Rock Ferry	Larchwood Drive Higher	Drive, Beechwood	View Road Moreton	Avenue, Birkenhead	Road Oxton	25 Hamilton Square,	Drive Bidston	Old Chester Road,	Drive Pensby
Bromborougn	Lane , Seacombe			NOCKTENY	Bebington	beechwood	Worecom	birkennead		Birkenhead		Tranmere	
14 Hulme	377-385	29c Falkland	48 Shore	9 The	9 Walby	4 Warrender	39 Bennetts	33 Milner	22 Harland Road	Apartment 5,	39 Manor Road	Flat 13, 60,	27 Cheverton
Close, Bromborough	Borough Road (379) ,	Road, Wallasey	Drive New Ferry	Hawthornes, Rock Ferry	Close Woodchurch	Row, Claughton	Hill Oxton	Avenue, Birkenhead	Tranmere	37 Hamilton Square,	Liscard	Old Chester Road,	Close Woodchurch
Bromborough	Oxton	wandsey	reny	Rock reny	Woodenaren	cloopinton		Dirkenneuu		Birkenhead		Tranmere	Woodentaren
16 Hulme	15 Curlender	29 Falkland	Flat 14	23 Hogarth	101	3 Warrender	6 Victoria	35 Milner	9 Paterson	Apartment 5,	67 The Dell	Flat 14, 60,	9 Norman
Close, Bromborough	Close , Bidston	Road, Wallasey	Rosscourt View Rock	Drive, Claughton	Beaconsfield Road New	Row, Claughton	Parade New Brighton	Avenue, Birkenhead	Street Birkenhead	38 Hamilton Square,	Rock Ferry	Old Chester Road,	Road Seacombe
2.0	2.0000		Park	0.0080	Ferry	0.008.0000	28		2	Birkenhead		Tranmere	
5 Hulme	298 Old	29a Falkland	Flat 7 4	104A Deixecto e o	The Jade	2 Warrender	28 Buxton	6 Milner	56 Craven Street	Flat 1, 2	73 Seymour	Flat 15, 60,	4 Falkland
Close, Bromborough	Chester Road , Rock Ferry	Road, Wallasey	Devonshire PlaAc1e	Brimstage Road,	Garden 75 Market Street	Row, Claughton	Road Rock Ferry	Avenue, Birkenhead	Birkenhead	Cartmel Close,	Street Tranmere	Old Chester Road,	Street Birkenhead
	,,	,	Oxton	Heswall	Hoylake		- /			Birkenhead		Tranmere	
26 Bryce	33 Parkside	29b Falkland	First Floor	Castle View	40 Stuart	1 Warrender	140 Ganneys	1 Carrington	55 Rodney Street Tranmere	Flat 1, 38, Elm Grove,	24a Hoylake	Flat 16, 60, Old Chester	Flat 66 New Chester
Drive, Bromborough	Road , Tranmere	Road, Wallasey	Flat 6 King Street	Ditton Lane, Leasowe	Avenue Moreton	Row, Claughton	Meadow Road	Avenue, Birkenhead	Street manmere	Birkenhead	Road Bidston	Road,	AR1oad New
-			Egremont			-	Woodchurch					Tranmere	Ferry
19 Bryce Drive,	41 Howson Street , Rock	29d Falkland Road,	Flat 6 5 Stanley Road	1 The Mews Wethersfield	36 Kingsville Road Higher	268 Tollemache	1 Clydesdale Road	11 Carrington Avenue,	40 Lucerne Road Seacombe	Flat 1, The Chapel, 32-36	3 Patten Street Birkenhead	Flat 17, 60, Old Chester	25 Victoria Road Tranmere
Bromborough	Ferry	Wallasey	New Ferry	Road,	Bebington	Road,	Egremont	Birkenhead	Seacombe	Hampden	birkerinead	Road,	Noad Hannere
				Birkenhead		Claughton				Road,		Tranmere	
3 Bryce Drive,	21 Rodney	29e Falkland	28 Craven	1	5 Dee View	270	Flat 15,	14 Carrington	29 Woodville	Tranmere Flat 2, 2	50 Frodsham	Flat 18, 60,	16 Ash Grove
Bromborough	Street ,	Road,	Street	Wethersfield	Road	Tollemache	Wepre Court	Avenue,	Road Oxton	Cartmel	Street	Old Chester	New Brighton
	Tranmere	Wallasey	Birkenhead	House	Heswall	Road,	43778 Constinue	Birkenhead		Close,	Tranmere	Road,	
				Wethersfield Road,		Claughton	Caroline PlaAc1e			Birkenhead		Tranmere	
				Birkenhead			Oxton						
5 Bryce Drive, Bromborough	29 Hampden Road ,	Springbank The Stiles,	56 Fairway North	1 Wethersfield	70 Woodchurch	272 Tollemache	7 Warrender Drive	19 Carrington Avenue,	17 Wellesley Road Liscard	Flat 2, 38, Elm Grove,	8 Snowden Road Moreton	Flat 19, 60, Old Chester	4 Violet Road Claughton
Bromborougn	Tranmere	Frankby	Bromborough	Lodge	Road Oxton	Road,	Birkenhead	Birkenhead	Nodu Liscaru	Birkenhead	Road Moreton	Roadd,	Claughton
				Wethersfield		Claughton						Tranmere	
				Road, Birkenhead									
15 Bryce	377-385	15 Holmside	89 Harrowby	10	17 Oakridge	274	39	21 Carrington	87 The	Flat 2, The	89 Harrowby	Flat 20, 60,	24 Harcourt
Drive,	Borough	Lane, Oxton	Road	Wethersfield	Road	Tollemache	Wentworth	Avenue,	Woodlands	Chapel, 32-36	Road Tranmere	Old Chester	Avenue
Bromborough	Road (385) <i>,</i> Oxton		Tranmere	House Wethersfield	Bromborough	Road, Claughton	Avenue New Brighton	Birkenhead	Tranmere	Hampden Road,		Road, Tranmere	Seacombe
				Road,		U	0			Tranmere			
17 Bryce	23 Valentia	15a Holmside	11 Mulberry	Birkenhead 11	6 Harrowby	235	20 Lancelyn	23 Carrington	21 Falkland	Flat 3, 2	28 Newling	Flat 21, 60,	42 Grassville
Drive,	Road ,	Lane, Oxton	Road Rock	Wethersfield	Road	Lansdowne	Court	Avenue,	Street	Cartmel	Street	Old Chester	Road Tranmere
Bromborough	Hoylake		Ferry	House	Egremont	Road,	Mobberley	Birkenhead	Birkenhead	Close,	Birkenhead	Road,	
				Wethersfield Road,		Claughton	Way Spital			Birkenhead		Tranmere	
				Birkenhead									

\GLOBALEUROPE\MANCHESTER\JOBS\270000\270539-00 WIRRAL PLANNING POLICY SUPPORT\03 EMPTY HOMES\TASK 2REPORT\TASK 2 REPORT DRAFT FOR ISSUE WITH APPENDICES ISSUE DOCX

Empty Homes Task 2 Report

9 Hulme Close, Bromborough	Flat 1 19 Westbank Road, Tranmere	Farnley 3 Croft Drive West, Caldy	33 Paignton Road Wallasey Village	12 Wethersfield House Wethersfield Road, Birkenhead	81 Easton Road New Ferry	233 Lansdowne Road, Claughton	23 Rappart Road Egremont	25 Carrington Avenue, Birkenhead	49 Shamrock Road Claughton	Flat 3, 38 Elm Grove, Birkenhead	10 Melbourne Street New Brighton	Flat 22, 60 Old Chest Road, Tranmere
24 Bryce Drive, Bromborough	14 Ascot Grove , Bebington	17a Beacon Lane, Heswall	Flat 5 5 Stanley Road New Ferry	2 The Mews Wethersfield Road, Birkenhead	28 St James Road New Brighton	231 Lansdowne Road, Claughton	Jay Myers 15 Larch Road Tranmere	27 Carrington Avenue, Birkenhead	28 Croxteth Avenue Liscard	Flat 3, The Chapel, 32-36 Hampden Road, Tranmere	Flat 2 12 Alexandra Road Birkenhead	Flat 23, 6 Old Chest Road, Tranmere
25 Bryce Close, Bromborough	58 King Street , Egremont	27 Erfurt Avenue, Bebington	Flat 3 5 Stanley Road New Ferry	2 Wethersfield House Wethersfield Road, Birkenhead	6 Wheatland Lane Seacombe	229 Lansdowne Road, Claughton	Flat 4 38 Kingsland RoaAd1 Oxton	29 Milner Avenue, Birkenhead	85 Beresford Road Oxton	Flat 4, 2 Cartmel Close, Birkenhead	270 Claughton Road Birkenhead	Flat 24, 60 Old Chest Road, Tranmere
29 Bryce Close, Bromborough	200 Cleveland Street , Birkenhead	68 Oakleigh Grove, Bebington	Flat 3 10 Rock Lane West Rock Ferry	2 Wethersfield Lodge Wethersfield Road, Birkenhead	6 Wilton Road Rock Ferry	3 Mortimer Street, Birkenhead	9 Lowwood Road Tranmere	7 Carrington Avenue, Birkenhead	40 Laird Street Birkenhead	Flat 4, 38, Elm Grove, Birkenhead	21 Ambleside Close Thingwall	Flat 25, 6 Old Chest Road, Tranmere
1 Hulme Close, Bromborough	45 Sherlock Lane , Poulton	3 Manor Road, Hoylake	551 New Chester Road Rock Ferry	3 The Mews Wethersfield Road, Birkenhead	28 Water Street Birkenhead	Flat 3, 257 Grange Road, Birkenhead	9 Ripon Street Tranmere	9 Carrington Avenue, Birkenhead	Bedsit 1 40 Laird Street Birkenhead	Flat 4, The Chapel, 32-36 Hampden Road, Tranmere	Top Flat 8 Silverdale Road Oxton	Flat 26, 60 Old Chest Road, Tranmere
9 Bryce Drive, Bromborough	Railway 67 St Pauls Road, Rock Ferry	3a Manor Road, Hoylake	547 New Chester Road Rock Ferry	3 Wethersfield House Wethersfield Road, Birkenhead	Flat 5 38 Kingsland RoaAd1 Oxton	Flat 1, McKenna Building, Dock Road, Birkenhead	24 Glover Street Oxton	14 Plumer Drive, Birkenhead	Bedsit 2 40 Laird Street Birkenhead	Flat 5, 2 Cartmel Close, Birkenhead	32 Cavendish Drive Rock Ferry	Flat 27, 6 Old Chest Road, Tranmere
11 Bryce Drive, Bromborough	105C Church Road , Tranmere	Flat 1 21a Fell Street, Seacombe	21 Bethany Court Moss Hey Spital	3 Wethersfield Lodge Wethersfield Road, Birkenhead	3 Perrin Road Wallasey Village	Flat 2, McKenna Building, Dock Road, Birkenhead	119 Manor Road Liscard	22 Plumer Drive, Birkenhead	6 Sycamore Road Tranmere	Flat 5, 38 Elm Grove, Birkenhead	41 Groveland Avenue Hoylake	1, Torring Road, Lise
22 Bryce Drive, Bromborough	54 Poulton Road , Seacombe	Flat 2 21a Fell Street, Seacombe	541 New Chester Road Rock Ferry	4 Wethersfield House Wethersfield Road, Birkenhead	9 Gorsebank Street Poulton	Flat 1, 35-36 Hamilton Square, Birkenhead	41 Mossley Road Tranmere	23 Plumer Drive, Birkenhead	Flat 1 Cygnet Court Watson Street Birkenhead	Flat 5, The Chapel, 32-36 Hampden Road, Tranmere	6A Grange Mount Birkenhead	1A, Torringto Road, Liso
23 Bryce Drive, Bromborough	72 Craven Street , Birkenhead	Flat 3 21a Fell Street, Seacombe	Flat 1 176 Poulton RoaAd1 Poulton	4 Wethersfield Lodge Wethersfield Road, Birkenhead	25 South Parade West Kirby	Flat 2, 35-36 Hamilton Square, Birkenhead	4 Rudgrave Place Egremont	25 Plumer Drive, Birkenhead	Flat 2 Cygnet Court Watson Street Birkenhead	Flat 6, 2 Cartmel Close, Birkenhead	27 Harrowby Road Tranmere	Quarry House, 22 Howbeck Road, Oxt
27 Bryce Drive, Bromborough	48 Argyle Street South , Tranmere	Flat 4 21a Fell Street, Seacombe	66 Singleton Avenue Prenton	5 Wethersfield House Wethersfield Road, Birkenhead	30 Poole Road Egremont	Flat 3, 35-36 Hamilton Square, Birkenhead	16 Exeter Road Liscard	30 Plumer Drive, Birkenhead	Flat 3 Cygnet Court Watson Street Birkenhead	Flat 6, 38 Elm Grove, Birkenhead	Middle Flat 9 Eaton Road Birkenhead	Apartmer Graham House, Co Street, Birkenhea

\GLOBALEUROPE\MANCHESTER\JOBS\270000\270539-00 WIRRAL PLANNING POLICY SUPPORT\03 EMPTY HOMES\TASK 2REPORT\TASK 2 REPORT DRAFT FOR ISSUE WITH APPENDICES ISSUE DOCX

Empty Homes Task 2 Report

22, 60, Chester d, nmere	8 Wrenbury Close Prenton
23, 60, Chester d, nmere	19 Thornton Street Birkenhead
24, 60, Chester d, nmere	5 Barker Road Irby
25, 60, Chester d, nmere	Wyle Cop 126 Caldy Road Caldy
26, 60, Chester d, nmere	Newholme 33 Thurstaston RAo1ad Irby
27, 60, Chester d, nmere	Flat C 70 Balls Road Oxton
orrington d, Liscard	57A Osmaston Road Prenton
rington d, Liscard	14 Cecil Road New Ferry
arry ise, 22, vbeck d, Oxton	21 Seaton Road Tranmere
rtment 1, ham ise, Cole eet, ienhead	1 Paterson Street Birkenhead

1 Bryce Drive, Bromborough	30 Argyle Street South , Tranmere	2 Dee View Road, Heswall	63 Whetstone Lane Tranmere	6 Wethersfield House Wethersfield Road, Birkenhead	30 Clifton Road Tranmere	Flat 4, 35-36 Hamilton Square, Birkenhead	Flat 11 Somerset House New Chester RoaAd1 Rock Ferry	31 Plumer Drive, Birkenhead	Flat 4 Cygnet Court Watson Street Birkenhead	Flat 6, The Chapel, 32-36 Hampden Road, Tranmere	20 Easton Road New Ferry	Apartment 2, Graham House, Cole Street, Birkenhead	4 Cambridge Road Prenton
16B Hesketh Way, Bromborough	441 Old Chester Road , Rock Ferry	4 Dee View Road, Heswall	549 New Chester Road Rock Ferry	7 Wethersfield House Wethersfield Road, Birkenhead	18 Nicola Court Penkett Road Liscard	Flat 5, 35-36 Hamilton Square, Birkenhead	Flat 12 Somerset House New Chester RoaAd1 Rock Ferry	32 Plumer Drive, Birkenhead	Flat 5 Cygnet Court Watson Street Birkenhead	Flat 7, 2 Cartmel Close, Birkenhead	58 Bedford Drive Rock Ferry	Apartment 3, Graham House, Cole Street, Birkenhead	14 The Beeches Highfield South Rock Ferry
16A Hesketh Way, Bromborough	48 Hinderton Road , Tranmere	Flat 1 35 Tollemache Road, Claughton	29 Allerton Road Tranmere	8 Wethersfield House Wethersfield Road, Birkenhead	31 Northbrook Road Poulton	Flat 6, 35-36 Hamilton Square, Birkenhead	50 Malvern Road Wallasey Village	34 Plumer Drive, Birkenhead	Flat 6 Cygnet Court Watson Street Birkenhead	Flat 7, 38 Elm Grove, Birkenhead	10 Bramble Avenue Claughton	Apartment 4, Graham House, Cole Street, Birkenhead	81 Aspinall Street Birkenhead
16 Hesketh Way, Bromborough	127 Seaview Road , Liscard	Flat 2 36 Tollemache Road, Claughton	53 Chesnut Grove Tranmere	9 Wethersfield House Wethersfield Road, Birkenhead	33 Sunfield Road Moreton	Flat 7, 35-36 Hamilton Square, Birkenhead	4 Withington Road Poulton	42 Plumer Drive, Birkenhead	Flat 7 Cygnet Court Watson Street Birkenhead	Flat 8, 2 Cartmel Close, Birkenhead	13 Percy Road Seacombe	Apartment 5, Graham House, Cole Street, Birkenhead	96 Kingsway Liscard
3 Bryce Close, Bromborough	62 Brackendale New Hey Road, Woodchurch	Flat 3 37 Tollemache Road, Claughton	70 Holt Road Tranmere	10 Church Road, Seacombe	114 Harrowby Road Tranmere	Flat 8, 35-36 Hamilton Square, Birkenhead	Flat 214 Bebington RAo d Rock Ferry	45 Plumer Drive, Birkenhead	Flat 8 Cygnet Court Watson Street Birkenhead	Flat 8, 38, Elm Grove, Birkenhead	Rooklands Thornton Common Road Thornton Hough	Apartment 6, Graham House, Cole Street, Birkenhead	76 Rodney Street Tranmere
7 Bryce Drive, Bromborough	103A Church Road , Tranmere	Flat 4 38 Tollemache Road, Claughton	82 Buchanan Road Egremont	12 Church Road, Seacombe	12 The Beeches Highfield South Rock Ferry	Flat 9, 35-36 Hamilton Square, Birkenhead	33 Upper Brassey Street Birkenhead	47 Plumer Drive, Birkenhead	Flat 9 Cygnet Court Watson Street Birkenhead	Flat 9, 2 Cartmel Close, Birkenhead	24 Lea Road Egremont	Apartment 7, Graham House, Cole Street, Birkenhead	5 Walsingham Court Liscard Road Egremont
577A Old Chester Road, Higher Bebington	Flat 3 34 King Street, Egremont	Flat 5 39 Tollemache Road, Claughton	18 Holmwood Avenue Thingwall	14 Church Road, Seacombe	Flat 4 7 Salisbury Road New Brighton	Flat 10, 35-36 Hamilton Square, Birkenhead	Flat 2 70 Park Road SoAu1th Birkenhead	96A Statham Road, Bidston	Flat 10 Cygnet Court Watson Street Birkenhead	1, Ashton Way, Bromborough	6 Well Lane Rock Ferry	45A, New Chester Road, New Ferry	20 Leasowe Road Wallasey Village
8 Staplehurst Drive, Rock Ferry	54 Holt Hill , Tranmere	Flat 6 40 Tollemache Road, Claughton	543 New Chester Road Rock Ferry	16 Church Road, Seacombe	42 Port Causeway Bromborough	Flat 11, 35-36 Hamilton Square, Birkenhead	19 Pelham Road Liscard	126 Laird Street, Birkenhead	Flat 11 Cygnet Court Watson Street Birkenhead	1, Hesketh Way, Bromborough	First Floor Flat 8 Sefton Road New Ferry	19, Whitfield Street, Tranmere	4 Walsingham Court Liscard Road Egremont
37 Faversham Way, Rock Ferry	20 Barncroft Latchwood Close, Pensby	20 Kings Drive, Caldy	545 New Chester Road Rock Ferry	8 Church Road, Seacombe	35 Greenwood Lane Egremont	Flat 12, 35-36 Hamilton Square, Birkenhead	30 Clee Hill Road Prenton	11 Milner Avenue, Birkenhead	Flat 12 Cygnet Court Watson Street Birkenhead	1, Highdale Green, Beverley Road, New Ferry	20 Knaresborough Road Liscard	21, Whitfield Street, Tranmere	7 Walsingham Court Liscard Road Egremont
10 Staplehurst Drive, Rock Ferry	92B Market Street , Hoylake	16 Sandy Lane, Irby	8 St Marys Street Liscard	Flat 6 2a Gerald Road, Oxton	Flat 9 1 Demesne StreeAt1 Seacombe	Flat 13, 35-36 Hamilton Square, Birkenhead	49 Newling Street Birkenhead	15 Milner Avenue, Birkenhead	Flat 14 Cygnet Court Watson Street Birkenhead	10, Ashton Way, Bromborough	4a Shrewsbury Road West Kirby	23, Whitfield Street, Tranmere	9 Walsingham Court Liscard Road Egremont
124 Faversham Way, Rock Ferry	80 Shrewsbury Road , Oxton	19 Hutchinson Close, Beechwood	Flat 3 32 Elm Grove Tranmere	10 The Rocklands, Claughton	Flat 8 1 Demesne StreeAt1 Seacombe	Flat 14, 35-36 Hamilton Square, Birkenhead	Flat 8 Royal Court Rock Lane West Rock Ferry	19 Milner Avenue, Birkenhead	Flat 15 Cygnet Court Watson Street Birkenhead	10, Hesketh Way, Bromborough	37 Rudgrave Square Egremont	1, Bowers Apartments, Bentinck Place, Birkenhead	65 Lea Road Egremont

126 Faversham Way, Rock Ferry	34 Buxton Road , Rock Ferry	3 Hutchinson Close, Beechwood	33 Mount Grove Oxton	11 The Rocklands, Claughton	Flat 7 1 Demesne StreeAt1 Seacombe	Flat 15, 35-36 Hamilton Square, Birkenhead	1B Britannia Road Liscard	2 Milner Avenue, Birkenhead	37 Ackers Road Woodchurch	11, Ashton Way, Bromborough	13 Picton Close Oxton	2, Bower Apartme Bentinck Place, Birkenhe
12 Staplehurst Way, Rock Ferry	10 Olive Mount , Tranmere	5 Hutchinson Close, Beechwood	36 Patten Street Birkenhead	12 The Rocklands, Claughton	Flat 6 1 Demesne StreeAt1 Seacombe	455 Borough Road, Birkenhead	34 Millhouse Close Moreton	20 Milner Avenue, Birkenhead	58 Laird Street Birkenhead	11, Hesketh Way, Bromborough	100 Willmer Road Tranmere	3, Bower Apartme Bentinck Place, Birkenhe
14 Staplehurst Drive, Rock Ferry	Middle Flat 671 Borough Road, Tranmere	21 Hutchinson Close, Beechwood	18 Craven Street Birkenhead	14 The Rocklands, Claughton	Flat 5 1 Demesne StreeAt1 Seacombe	455A Borough Road, Birkenhead	152 Argyle Street South Tranmere	21 Milner Avenue, Birkenhead	Bedsit 3 40 Laird Street Birkenhead	12, Ashton Way, Bromborough	364 Laird Street Birkenhead	4, Bower Apartme Bentinck Place, Birkenhe
41 Faversham Way, Rock Ferry	26 Paterson Street , Birkenhead	21 Hutchinson Close, Beechwood	32 Stanley Road New Ferry	15 The Rocklands, Claughton	Flat 4 1 Demesne StreeAt1 Seacombe	Flat 1, 36 Carlton Road, Birkenhead	92 Harrowby Road Tranmere	24 Milner Avenue, Birkenhead	Flat 2 The Village Bebington	14, Ashton Way, Bromborough	31 Challis Street Bidston	5, Bower Apartme Bentinck Place, Birkenhe
39 Faversham Way, Rock Ferry	34 Vincent Naughton Court Rodney Street, Tranmere	30 Hutchinson Close, Beechwood	151 Paterson Street Birkenhead	16 The Rocklands, Claughton	Flat 3 1 Demesne StreeAt1 Seacombe	Flat 2, 36 Carlton Road, Birkenhead	1B Addington Street Seacombe	4 Milner Avenue, Birkenhead	58 Norman Street Birkenhead	15, Ashton Way, Bromborough	9 Larch Road Tranmere	6, Bower Apartme Bentinck Place, Birkenhe
58 Faversham Drive, Rock Ferry	25 llchester Road , Seacombe	5 Colbert Close, Upton	44 Worcester Road Bidston	17 The Rocklands, Claughton	Kilburn House 33 Penkett Road Liscard	Flat 3, 36 Carlton Road, Birkenhead	31 Tancred Road Liscard	8 Milner Avenue, Birkenhead	324 Park Road North Birkenhead	15, Hesketh Way, Bromborough	11 Percy Road Seacombe	7, Bower Apartme Bentinck Place, Birkenhe
83 Bedford Road, Rock Ferry	53 Liscard Road , Egremont	2c Rosemount, Oxton	Flat 1 10 Rock Lane West Rock Ferry	18 The Rocklands, Claughton	168 Rodney Street Tranmere	Flat 4 36 Carlton Road, Birkenhead	157a Laird Street Birkenhead	9 Milner Avenue, Birkenhead	139 Withens Lane Liscard	17, Ashton Way, Bromborough	19 Napier Road New Ferry	8, Bower Apartme Bentinck Place, Birkenhe
603 Borough Road, Tranmere	3 Warrington Street , Tranmere	2d Rosemount, Oxton	8A Curzon Road Hoylake	19 The Rocklands, Claughton	Flat 1 33 Penkett Road Liscard	Flat 5, 36 Carlton Road, Birkenhead	41 Mount Road Tranmere	10 Carrington Avenue, Birkenhead	69 Oakdale Avenue Seacombe	17, Hesketh Way, Bromborough	168a Borough Road Seacombe	9, Bower Apartme Bentinck Place, Birkenhe
76 Fountain Street, Tranmere 78 Fountain Street, Tranmere	32 Parkside Road , Tranmere Flat 1 13 Queens Road, Rock Ferry	2e Rosemount, Oxton 2f Rosemount, Oxton	Flat 1 72 Park Road South Birkenhead 23 Gulls Way Heswall	3 The Rocklands, Claughton 4 The Rocklands, Claughton	Flat 2 33 Penkett Road Liscard 18 Thingwall Drive Irby	47 Victoria Fields, Tranmere 49 Victoria Fields, Tranmere	8 Manor Road Liscard 12 Gresford Avenue Newton	12 Carrington Avenue, Birkenhead 15 Carrington Avenue, Birkenhead	6 The Beeches Highfield South Rock Ferry 35 Wakefield Drive Leasowe	19, Hesketh Way, Bromborough 2, Hesketh Way, Bromborough	10 Dundonald Street Birkenhead 9 Percy Road Seacombe	92B, King Street, Liscard 92C, King Street, Liscard
601 Borough Road, Tranmere	Flat 3 38 Kingsland Road , Oxton	2g Rosemount, Oxton	14 Heathfield Road Oxton	5 The Rocklands, Claughton	28 The Summit Liscard	51 Victoria Fields, Tranmere	Flat 7 Regency Court Rock Lane West Rock Ferry	16 Carrington Avenue, Birkenhead	40 Newling Street Birkenhead	2, Highdale Green, Beverley Road, New Ferry	Hamelin 7 Pipers Lane Heswall	Melrose, Oldfield Heswall
65 Whitford Road, Tranmere	51 A Column Road, Newton	2 Proudman Drive, Beechwood	Flat 1 9 Allerton Road Tranmere	6 The Rocklands, Claughton	2 Mount Grove Oxton	53 Victoria Fields, Tranmere	22 St Marks Court Devonshire Road Oxton	17 Carrington Avenue, Birkenhead	24 Newling Street Birkenhead	2, Hulme Close, Bromborough	Flat 70 Martins Lane Liscard	10, Bonif Close, Brombor

Empty Homes Task 2 Report

5 Haddon Drive owers Pensby rtments, tinck enhead 25A Bennetts owers Hill Oxton rtments, tinck enhead 21 Charlotte owers Road Egremont rtments, tinck enhead 67 Cliff Road owers rtments, Liscard tinck enhead 23 Wallacre owers Road Wallasey rtments, Village tinck enhead owers 8 Fearnley Hall rtments, The tinck Woodlands Tranmere enhead 62 Frodsham owers rtments, Street tinck Tranmere enhead 48 Frodsham owers rtments, Street tinck Tranmere enhead , King 25 Harland Road Tranmere et, ard 49 Annesley , King et, Road Poulton ard 8 Walsingham rose, 90, ield Lane, Court Liscard wall Road Egremont Boniface Flat 2 3 Lorne Road Oxton nborough

63 Whitford Road, Tranmere	55 Albemarle Road , Seacombe	6 Proudman Drive, Beechwood	Flat 8 4 Devonshire Place Oxton	7 The Rocklands, Claughton	27 Westdale Road Rock Ferry	1 The Hornbeams, Allport Lane, Bromborough	39 Maybank Road Tranmere	18 Carrington Avenue, Birkenhead	Flat 5 Toronto Court Toronto Mews	20, Ashton Way, Bromborough	14 Cavendish Street Birkenhead	42, Ashton Way, Bromborough	30 Boundary Road Newton
51 Whitford Road, Tranmere	44 Priory Wharf , Birkenhead	4 Proudman Drive, Beechwood	Flat 6 4 Devonshire Place Oxton	8 The Rocklands, Claughton	43 Maybank Road Tranmere	2 The Hornbeams, Allport Lane, Bromborough	25 Ilford Avenue Poulton	20 Carrington Avenue, Birkenhead	119A Poulton Road Poulton	21, Ashton Way, Bromborough	44 Hinderton Road Tranmere	40, Ashton Way, Bromborough	79 Tern Way Moreton
55 Whitford Road, Tranmere	115 Priory Wharf , Birkenhead	16 Oulton Close, Oxton	Flat 2 154 Falkland Road Egremont	9 The Rocklands, Claughton	7 Sullivan Avenue Upton	Flat 1, 6 Sefton Road, New Ferry	5 Yew Tree Court Highfield South Rock Ferry	22 Carrington Avenue, Birkenhead	15 Howbeck Court Bidston Road Oxton	21, Hesketh Way, Bromborough	88 Grassville Road Tranmere	35, Pool Lane, Bromborough	60 Withens Lane Liscard
59 Whitford Road, Tranmere	24 Norwood Road , Poulton	7 Dorchester Way, Noctorum	23 Devonshire Road Liscard	18 Peel Court Glebe Hey Road, Woodchurch	21 Clifford Street Birkenhead	Flat 2, 6 Sefton Road, New Ferry	35 Ivy Lane Moreton	29 Carrington Avenue, Birkenhead	7 Hoyle Court Trinity Road Hoylake	217, Spital Road, Bromborough	30A New Ferry Road New Ferry	1, Marshall Close, Bromborough	60 Mill Lane Liscard
605 Borough Road, Tranmere	179 Poulton Road , Poulton	4 Dorchester Way, Noctorum	3 Kinross Road Wallasey Village	19 Peel Court Glebe Hey Road, Woodchurch	3 Holt Avenue Moreton	Flat 3, 6 Sefton Road, New Ferry	64 Albemarle Road Seacombe	3 Carrington Avenue, Birkenhead	14 Litherland Avenue Moreton	219, Spital Road, Bromborough	Elm Tree Cottage 12A Rocky Lane Heswall	3, Marshall Close, Bromborough	25 Sandy Lane West Kirby
599 Borough Road, Tranmere	14 Adelaide Street , Poulton	6 Dorchester Way, Noctorum	Flat 2 9 Allerton Road Tranmere	1 York Street, Bromborough	Flat 3 7 Queens Road Rock Ferry	Flat 4, 6 Sefton Road, New Ferry	11 St Marks Court Devonshire Road Oxton	31 Carrington Avenue, Birkenhead	55A Woodchurch Road Oxton	22, Ludlow Grove, Bromborough	312 Upton Road Noctorum	5, Marshall Close, Bromborough	62 Mill Lane Liscard
597 Borough Road, Tranmere 75 Whitford Road, Tranmere	26 Prospect Vale , Liscard 157 Price Street , Birkenhead	5 Dorchester Way, Noctorum Summerville Larton Hey, Frankby	Flat 1 4 Devonshire Place Oxton 26 St Peters Mews Rock Ferry	11 York Street, Bromborough 15 York Street, Bromborough	77 Craven Street Birkenhead 8 Morley Road Poulton	Flat 5, 6 Sefton Road, New Ferry Flat 6, 6 Sefton Road, New Ferry	54 Church Street Birkenhead 8 Sidney Avenue New Brighton	5 Carrington Avenue, Birkenhead 11 Thorneycroft Avenue, Birkenhead	12 Silverburn Avenue Moreton 447 Old Chester Road Rock Ferry	221, Spital Road, Bromborough 23, Hesketh Way, Bromborough	17 Valerian Road Claughton 37 Alderley Road Hoylake	7, Marshall Close, Bromborough 9, Marshall Close, Bromborough	30 St Peters Mews Rock Ferry 16 Clive Road Oxton
74 Fountain Street, Tranmere	37 Wentworth Drive , Bromborough	Flat 1 11 Well Lane, Tranmere	124 Elmswood Road Tranmere	17 York Street, Bromborough	40 Riviera Drive Rock Ferry	Flat 1, Hesketh Hall, Boundary Road, New Ferry	60 Wright Street Egremont	14 Thorneycroft Avenue, Birkenhead	35 Grove Street New Ferry	24, Ashton Way, Bromborough	4 Alton Court Alton Road Oxton	11, Marshall Close, Bromborough	101 Albany Road Rock Ferry
80 Fountain Street, Tranmere	3 Thorburn Court Thorburn Road, New Ferry	Flat 10 11 Well Lane, Tranmere	39 Cross Hey Avenue Noctorum	19 York Street, Bromborough	1 Lloyd Avenue Birkenhead	Flat 2, Hesketh Hall, New Ferry	94 Harrowby Road Tranmere	15 Thorneycroft Avenue, Birkenhead	71 Bermuda Road Moreton	25, Hesketh Way, Bromborough	30 New Ferry Road New Ferry	15, Marshall Close, Bromborough	7 Woodchurch Lane Prenton
82 Fountain Street, Tranmere	4 Thorburn Court Thorburn Road, New Ferry	Flat 11 11 Well Lane, Tranmere	52A Liscard Road Egremont	21 York Street, Bromborough	Redcroft 18 Meols Drive Hoylake	Flat 3, Hesketh Hall, Boundary Road, New Ferry	11 Manor Hill Claughton	16 Thorneycroft Avenue, Birkenhead	20 Newland Drive Liscard	25, Pool Lane, Bromborough	33 Grove Road Hoylake	17, Marshall Close, Bromborough	Flat 7 32 Christchurch RAo1ad Oxton
84 Fountain Street, Tranmere	5 Thorburn Court Thorburn Road, New Ferry	Flat 12 11 Well Lane, Tranmere	Flat 2 10 Rock Lane West Rock Ferry	3 York Street, Bromborough	10 Rufford Road Poulton	Flat 4, Hesketh Hall, Boundary Road, New Ferry	73 Northbrook Road Poulton	17 Thorneycroft Avenue, Birkenhead	2B Deveraux Drive Poulton	26, Ashton Way, Bromborough	143 Home Farm Road Woodchurch	19, Marshall Close, Bromborough	Flat D 70 Balls Road Oxton
86 Fountain Street, Tranmere	6 Thorburn Court Thorburn Road, New Ferry	Flat 2 11 Well Lane, Tranmere	8 Seabank Avenue Egremont	30 Manor Place, Bromborough	6 Castlerigg Court Prospect Road Prenton	Flat 5, Hesketh Hall, Boundary Road, New Ferry	12 Wheatland Lane Seacombe	18 Thorneycroft Avenue, Birkenhead	Flat B 68 Balls Road Oxton	28, Ashton Way, Bromborough	12 Mereheath Moreton Wirral	21, Marshall Close, Bromborough	24 Rice Lane Egremont

52 Whitford Road,	9 Thorburn Court	Flat 3 11 Well Lane,	Flat 2 72 Park Road South	32 Manor Place,	22 Kings Court	Flat 6, Hesketh Hall,	36 Westbourne	19 Thorneycroft	11 Somerville Close	3, Hesketh Way,	General Trading Store	23, Marshall Close,	56 Birkenhead Road
Tranmere	Thorburn Road, New Ferry	Tranmere	Birkenhead	Bromborough	Hoylake	Boundary Road, New Ferry	Road Birkenhead	Avenue, Birkenhead	Bromborough	Bromborough	90 Bidston Avenue Claughton	Bromborough	Seacombe
50 Whitford	10 Thorburn	Flat 4 11 Well	24	34 Manor	21 Seabank	Flat 7,	10 Lever	20	11 Salisbury	3, Highdale	8 The Groves	25, Marshall	Brockenhurst
Road, Tranmere	Court Thorburn Road, New Ferry	Lane, Tranmere	Leominster Road Liscard	Place, Bromborough	Road Egremont	Hesketh Hall, Boundary Road, New Ferry	Avenue Seacombe	Thorneycroft Avenue, Birkenhead	Drive New Ferry	Green, Beverley Road, New Ferry	Beresford Road Oxton	Close, Bromborough	Dale End Road Barnston
62 Fountain	Apartment 22	Flat 5 11 Well	107 New	36 Manor	Ground Floor	Flat 8,	43A Arrowe	21 The measure of t	2 Brotherton	30, Ashton	9 Bankville	27, Marshall	Flat 7,
Street, Tranmere	Pier House Tower Promenade,	Lane, Tranmere	Chester Road New Ferry	Place, Bromborough	69 Woodchurch LA ne Bronton	Hesketh Hall, Boundary Road, New	Park Road Upton	Thorneycroft Avenue, Birkenhead	Close Bromborough	Way, Bromborough	Road Tranmere	Close, Bromborough	Somerset House New Chester Road
61 Whitford	New Brighton 1 Mumsford	Flat 6 11 Well	98 Whitfield	39 Manor	Prenton First Floor 69	Ferry Flat 9,	31 Woodville	22	15 Hilton Grove	4, Hesketh	10 Challis	29, Marshall	Rock Ferry 7 Brockley
Road, Tranmere	Grove , Meols	Lane, Tranmere	Lane Barnston	Place, Bromborough	Woodchurch LA ne Prenton	Hesketh Hall, Boundary Road, New Ferry	Road Oxton	Thorneycroft Avenue, Birkenhead	West Kirby	Way, Bromborough	Street Bidston	Close, Bromborough	Avenue New Brighton
57 Whitford	6 Egan Court	Flat 7 11 Well	14A Market	40 South	39 Saltburn	Flat 10,	1 Connaught	23	2 Richmond Way	4, Highdale	30 Patricia	31, Marshall	14 Larcombe
Road, Tranmere	Price Street, Birkenhead	Lane, Tranmere	Street Hoylake	View, Bromborough	Road Wallasey Village	Hesketh Hall, Boundary Road, New Ferry	Way Birkenhead	Thorneycroft Avenue, Birkenhead	Thingwall	Green, River Grove, New Ferry	Avenue Bidston	Close, Bromborough	Avenue Upton
53 Whitford	152 Rodney	Flat 8 11 Well	50 Laird	41 South	35	Flat 11,	3 Woodville	24	52 Westbourne	4, Hulme	North Star	33, Marshall	3 Westwood
Road, Tranmere	Street , Tranmere	Lane, Tranmere	Street Birkenhead	View, Bromborough	Brentwood Street Poulton	Hesketh Hall, Boundary Road, New Ferry	Road Oxton	Thorneycroft Avenue, Birkenhead	Road West Kirby	Close, Bromborough	Public House 294 Laird Street Birkenhead	Close, Bromborough	Court Waterford Road Oxton
49 Whitford	3 Egan Court	Flat 9 11 Well	24 Sherlock	42 South	8 Hinderton	Flat 12,	Flat 3 10 King	26	98 Thorns Drive	5, Ashton	38 Hornby	20, Marshall	12 Windsor
Road, Tranmere	Price Street, Birkenhead	Lane, Tranmere	Lane Poulton	View, Bromborough	Road Tranmere	Hesketh Hall, New Ferry	Street Egremont	Thorneycroft Avenue, Birkenhead	Greasby	Way, Bromborough	Avenue Bromborough	Close, Bromborough	Street New Brighton
47 Whitford	257 A	18 Aspendale	58 Westbank	5 York Street,	2 Rice Hey	Flat 13,	9 Kingsway	9 The measure of t	Apartment 7	5, Hesketh	29 Portland	18, Marshall	5A Tynwald
Road, Tranmere	Poulton Road, Poulton	Road, Tranmere	Road Tranmere	Bromborough	Road Egremont	Hesketh Hall, Boundary Road, New Ferry	Higher Bebington	Thorneycroft Avenue, Birkenhead	Pier House Tower PromenadeCH45	Way, Bromborough	Street Birkenhead	Close, Bromborough	Road West Kirby
44 Fountain	51 The	18a Aspendale		59 Manor	Top Flat 161	38a	82 Rock Lane	1 Plumer	11 Liddell Court	5, Highdale	6 Duncan Drive		5 Oakland Vale
Street, Tranmere	Meadow , Woodchurch	Road, Tranmere	Road Hoylake	Place, Bromborough	Laird Street Birkenhead	Bebington Road, New Ferry	East Rock Ferry	Drive, Birkenhead	Cross Lane Wallasey Village	Green, River Grove, New Ferry	Greasby	Close, Bromborough	New Brighton
46 Fountain Street,	Willow Farm Thornton	41 Noctorum Dell,	73 Paterson Street	61 Manor Place,	Flat 167 Laird Street	38b Bebington	84 Rock Lane East Rock	10 Plumer Drive,	1 Lichfield Street New Brighton	6, Ashton Way,	83 Inglemere Road Rock	14, Marshall Close,	49 Parkside Road Tranmere
Tranmere	Common Road, Thornton Hough	Noctorum	Birkenhead	Bromborough	Birkenhead	Road, New Ferry	Ferry	Birkenhead	New Bigitton	Bromborough	Ferry	Bromborough	
50 Fountain	34 Lancelyn Court	Land to rear of 199 Victoria	46 Woodville Road Oxton	63 Manor Place,	FLAT 2 Flat 2 Grosvenor	38C Bebington	86 Rock Lane East Rock	11 Plumer Drive,	4 22 Oak Bank Church Road	6, Hesketh	129 Priory Wharf	12, Marshall Close,	5 Meadway
Street, Tranmere	Mobberley Way, Spital	Road, New Brighton		Bromborough	Grosvenor Road	Road, New Ferry	Ferry	Birkenhead		Way, Bromborough	Birkenhead	Bromborough	Liscard
52 Fountain Street,	77 Alderley Road ,	1 Fox Street, Birkenhead	Flat 3 72 Park Road South	65 Manor Place,	86 Raffles Road	20 Ludlow Grove,	88 Rock Lane East Rock	12 Plumer Drive,	38 Osborne Court Central	7, Ashton Way,	32 Sandbrook Court	25, Ashton Way,	65 Cleveley Road Meols
Tranmere	Hoylake	Birkenneau	Birkenhead	Bromborough	Tranmere	Bromborough	Ferry	Birkenhead	Road Port Sunlight	Bromborough	Sandbrook Lane Moreton	Bromborough	

54 Fountain	21 Rochester	3 Fox Street,	Flat 6 72 Park	67 Manor	Flat 3 3	18 Ludlow	90 Rock Lane	15 Plumer	5 Flowermead	7, Hesketh	53 Priory	16, Ashton	1 Torrington
Street,	Road , Rock	Birkenhead	Road South	Place,	Grosvenor	Grove,	East Rock	Drive,	Close Meols	Way,	Wharf	Way,	Road Liscard
Tranmere	Ferry		Birkenhead	Bromborough	RoaAd1	Bromborough	Ferry	Birkenhead		Bromborough	Birkenhead	Bromborough	
Ground Floor,	17 Rochester	5 Fox Street,	72 Poulton	69 Manor	Birkenhead 25 Oakmere	29 Manor	92 Rock Lane	16 Plumer	The Coach	8, Hesketh	Flat 2 98	12, Boniface	14 Royden
70 King	Road , Rock	Birkenhead	Road	Place,	Close	Road,	East Rock	Drive,	House 4	Way,	Oakdale Road	Close,	House Park
Street,	Ferry		Seacombe	Bromborough	Leasowe	Thornton	Ferry	Birkenhead	Blakeley Dell	Bromborough	Seacombe	Bromborough	Road North
Egremont		_				Hough		_	Raby Mere				Birkenhead
290A Upton	11 Rochester Road , Rock	7 Fox Street,	Flat 1 3	7 York Street,	32 Briardale	64 Church	94 Rock Lane	17 Plumer	Flat 7 52 Talbot	9, Ashton	15 Rectory Close	2, Boniface	Flat A 70 Balls
Road, Noctorum	Ferry	Birkenhead	Grosvenor Road	Bromborough	Road Higher Bebington	Road, Bebington	East Rock Ferry	Drive, Birkenhead	House Mather Road	Way, Bromborough	Tranmere	Close, Bromborough	Road Oxton
	,		Birkenhead		200	200800	,	2		2.0		2.0	
Flat 1, 13	7 Thorburn	9 Fox Street,	Flat 5 72 Park	71 Manor	53A Eltham	69A Raby	96 Rock Lane	18 Plumer	Manor Farm	9, Hesketh	14 Westbourne	4, Boniface	33 Guildford
Queens Road,	Court	Birkenhead	Road South	Place, Bromborough	Green	Drive, Raby	East Rock	Drive, Birkophood	Barnston Road	Way, Bromborough	Road	Close,	Street
Rock Ferry	Thorburn Road, New		Birkenhead	Bromborough	Woodchurch	Mere	Ferry	Birkenhead	Barnston	Bromborough	Birkenhead	Bromborough	Egremont
	Ferry												
Flat 2, 13	26 Grosvenor	11 Fox Street,	20 Patten	73 Manor	51A Eltham	70a Park	581 Old	19 Plumer	3 Wroxham	Brickfield	62 Manor Drive	3, Boniface	23 Fender
Queens Road,	Road ,	Birkenhead	Street	Place,	Green	Road South,	Chester Road	Drive,	Close Upton	Farm, Station	Upton	Close,	Court New Hey
Rock Ferry	Birkenhead		Birkenhead	Bromborough	Woodchurch	Birkenhead	Higher Bebington	Birkenhead		Road, Storeton		Bromborough	Road
Flat 3, 13	7 Gautby	15 Fox Street,	21	74 Manor	82 Holt Road	70b Park	583 Old	2 Plumer	Flat, 217	1, Quaile	8 Riverside	9, Boniface	180
Queens Road,	Road,	Birkenhead	Gainsborough	Place,	Tranmere	Road South,	Chester Road	Drive,	Seabank Road	Park, Oxton	West Kirby	Close,	Birkenhead
Rock Ferry	Bidston		Road Upton	Bromborough		Birkenhead	Higher Bebington	Birkenhead	New Brighton			Bromborough	Road Meols
53 Napier	45A Arrowe	17 Fox Street,	Flat 2 97	75 Manor	Flat 3 15	70c Park	10 Fairfield	20 Plumer	33 Rowson	2, Quaile	51 Prenton	6, Boniface	46 Heathbank
Road, New	Park Road,	Birkenhead	Westbourne	Place,	Douglas	Road South,	Road	Drive,	Street New	Park, Oxton	Road East	Close,	Avenue Irby
Ferry	Upton		Road	Bromborough	StreeEtP01	Birkenhead	Tranmere	Birkenhead	Brighton		Tranmere	Bromborough	
64c Liscard	Flat A 34	19 Fox Street,	Birkenhead 364 Park	76 Manor	Birkenhead Flat 1 123 -	4 Vyner Croft	5 Brinsworth	21 Plumer	1 Homebank	3, Quaile	22 Townsend	8, Boniface	7 Birket Close
Road,	Liscard Road,	Birkenhead	Road North	Place,	125 Grange	, Claughton	House	Drive,	House Bidston	Park, Oxton	Street Bidston	Close,	Leasowe
Egremont	Egremont		Birkenhead	Bromborough	Road West	, 0	Grosvenor	Birkenhead	Road Oxton	,		Bromborough	
							Road						
64d Liscard	49 Merton	21 Fox Street,	24 Patten	77 Manor	7 Harrington	2 Vyner Croft	Claughton 24/26 King	24 Plumer	Flat 15 The	4, Quaile	Flat 1, Ground	22, Ashton	16 Lower
Road,	Road ,	Birkenhead	Street	Place,	View Seabank	, Claughton	Street	Drive,	Pavilions Talbot	Park, Oxton	Floor Flat 24	Way,	Green
Egremont	Liscard		Birkenhead	Bromborough	Road		Egremont	Birkenhead	Road		Village Road	Bromborough	Woodchurch
64e Liscard	62 Albany	22 Eav Streat	30 Patten	79 Manor	Egremont 28 Lucerne	21 Munor	374 Old	26 Plumer	Flat 8 The	E Quaila	Heswall 46 Albemarle	5, Boniface	100 Claughton
Road,	63 Albany Road (First	23 Fox Street, Birkenhead	Street	78 Manor Place,	Road	21 Vyner Road South,	Chester Road	Drive,	Pavilions Talbot	5, Quaile Park, Oxton	Road	Close,	Road
Egremont	Floor Flat) ,		Birkenhead	Bromborough	Seacombe	Claughton	Rock Ferry	Birkenhead	Road	,	Seacombe	Bromborough	Birkenhead
	Rock Ferry												
64f Liscard Road,	47 Poulton Road ,	25 Fox Street, Birkenhead	41 Claughton Drive Poulton	79 Manor Place,	52 Church Street	23 Vyner Road South,	Flat 1 18 Queens Road	27 Plumer Drive,	15 Swan Court Woodchurch	6, Quaile Park, Oxton	2C Queens Court Queens	30, Marshall Close,	63 Forest Road Meols
Egremont	Seacombe	Dirkerineau	Drive Foulton	Bromborough	Birkenhead	Claughton	Rock Ferry	Birkenhead	RoaAd1 Prenton		Road Hoylake	Bromborough	WEOIS
64a Liscard	12	27 Fox Street,	Flat 2 56	80 Manor	4 Grange	Apartment 1,	16 Dinmore	28 Plumer	101 Buchanan	7, Quaile	Sylvandale 191	28, Marshall	35 Kale Close
Road,	Cumberland	Birkenhead	Saughall Road	Place,	Mount	98 Bidston	Road Liscard	Drive,	Road Egremont	Park, Oxton	Spital Road	Close,	West Kirby
Egremont	Road (Flat 4) , New Brighton		Saughall Massie	Bromborough	Birkenhead	Road, Oxton		Birkenhead			Bromborough	Bromborough	
64b Liscard	8 Thorburn	29 Fox Street,	19 Lathom	81 Manor	128 Price	Apartment 2,	22 Cotswold	29 Plumer	84 Littledale	7A, Grange	17 Boswell	26, Marshall	65 Parkside
Road,	Court	Birkenhead	Avenue	Place,	Street	98 Bidston	Road Prenton	Drive,	Road Egremont	Mount,	Road Prenton	Close,	Road
Egremont	Thorburn		Liscard	Bromborough	Birkenhead	Road, Oxton		Birkenhead		Birkenhead		Bromborough	Bebington
	Road, New Ferry												
1 Mendell	9 Maybank	Flat 1 Morus	43A Poulton	82 Manor	15 Harrowby	Apartment 3,	75	3 Plumer	2 Rosebery	87A, Park	146 New Hey	24, Marshall	33 Mulberry
Court,	Road,	House, Rock	Road	Place,	Road	98 Bidston	Woodchurch	Drive,	Court Rosebery	Road East,	Road	Close,	Road Rock
Mendell	Tranmere	Ferry	Seacombe	Bromborough	Tranmere	Road, Oxton	Lane Prenton	Birkenhead	Avenue Liscard	Birkenhead	Woodchurch	Bromborough	Ferry

Close,													
Bromborough	24 //			02 Манала	75.0	A		22 Blows	A Mahama Daad			22 Marshall	
2 Mendell Court,	34 King Street (Flat 1)	Flat 2 Morus House, Rock	Flat 4 72 Park Road South	83 Manor Place,	75 Harrowby Road	Apartment 4, 98 Bidston	26 Quigley Street	33 Plumer Drive,	4 Woburn Road Liscard	Flat 1, 5 Cole Street,	Flat 2 1 Virginia Road New	22, Marshall Close,	96 Slingsby Drive Upton
Mendell	, Egremont	Ferry	Birkenhead	Bromborough	Tranmere	Road, Oxton	Tranmere	Birkenhead	Liscara	Birkenhead	Brighton	Bromborough	Drive opton
Close,	, 0	,		0							0	0	
Bromborough													
3 Mendell	8 Crosfield	Flat 1	64 Rodney	84 Manor	Flat, 50	Apartment 5,	32 Patten	37 Plumer	Flat 3 2 Ash	Flat 2, 5 Cole	2 Sandhey	11, Boniface	19 Dawson
Court, Mendell	Road , Poulton	Wellington Mansions, 25	Street Tranmere	Place, Bromborough	Liscard Road Egremont	98 Bidston Road, Oxton	Street Birkenhead	Drive, Birkenhead	Road Tranmere	Street, Birkenhead	Road Meols	Close, Bromborough	Avenue Birkenhead
Close,	Poulton	Atherton	Hannele	Bromborough	Egremoni	Roau, Oxton	DIIKelilledu	DIIKelilledu		BILKEIIIIedu		BIOIIDOIOUGII	DIIKelilledu
Bromborough		Street, New											
-		Brighton											
4 Mendell	16 Hawthorn	Flat 10	4 Sussex	85 Manor	2 Kingsmead	Apartment 6,	48	39 Plumer	14 Mallaby	Flat 3, 5 Cole	61 Lea Road	7, Boniface	5 Poplar
Court,	Lane,	Wellington	Close Pensby	Place,	Road South	98 Bidston	Westbourne	Drive,	Street	Street,	Egremont	Close,	Terrace New
Mendell Close,	Bromborough	Mansions, 25 Atherton		Bromborough	Oxton	Road, Oxton	Road Birkenhead	Birkenhead	Birkenhead	Birkenhead		Bromborough	Brighton
Bromborough		Street, New					Dirkenneau						
		Brighton											
5 Mendell	Flat 3	Flat 11	77 Pasture	9 York Street,	65 Brassey	Apartment 7,	60 Littledale	4 Plumer	40 Oakwood	Flat 4, 5 Cole	18 Richmond	3, Ashton	Flat B 1 Grange
Court,	Sandbanks	Wellington	Avenue	Bromborough	Street	98 Bidston	Road	Drive,	Drive Bidston	Street,	Street New	Way,	Mount
Mendell Close,	The Kings	Mansions, 25 Atherton	Moreton		Birkenhead	Road, Oxton	Egremont	Birkenhead		Birkenhead	Brighton	Bromborough	Birkenhead
Bromborough	Gap , Hoylake	Street, New											
Bromborough	rioyiane	Brighton											
6 Mendell	43 Elmswood	Flat 12	56 Gorsefield	43 South	12 Patten	Apartment 8,	163 East	40 Plumer	12 Mulberry	Flat 5, 5 Cole	33 Raffles Road	19, Boniface	3 Linden Grove
Court,	Road,	Wellington	Road Oxton	View,	Street	98 Bidston	Float Quay	Drive,	Road Rock Ferry	Street,	Tranmere	Close,	New Brighton
Mendell	Tranmere	Mansions, 25		Bromborough	Birkenhead	Road, Oxton	Dock Road	Birkenhead		Birkenhead		Bromborough	
Close, Bromborough		Atherton Street, New					Seacombe						
BIOIIIDOIOUBII		Brighton											
7 Mendell	3 Moorland	Flat 2	111 Craven	44 South	242	Apartment 9,	89	41 Plumer	41 Town Lane	Flat B, 8A,	First Floor Flat	20, Boniface	16 Victoria
Court,	Road,	Wellington	Street	View,	Claughton	98 Bidston	Grasswood	Drive,	Higher	Upton Road,	55 Malpas	Close,	Road Tranmere
Mendell	Tranmere	Mansions, 25	Birkenhead	Bromborough	Road	Road, Oxton	Road	Birkenhead	Bebington	Claughton	Road Liscard	Bromborough	
Close,		Atherton			Birkenhead		Woodchurch						
Bromborough		Street, New Brighton											
8 Mendell	Shop 47A	Flat 3	8 Exeter Road	23 Hulme	Flat 2 15	Apartment	Flat 4 292	43 Plumer	2 Orchard Place	Vyner'S Croft,	22 Rose Mount	33, Pool	94-94A Bidston
Court,	Arrowe Park	Wellington	Liscard	Close,	Douglas	10, 98	Laird Street	Drive,	Bromborough	Claughton	Park Rose	Lane,	Avenue
Mendell	Road, Upton	Mansions, 25		Bromborough	StreeEtP03	Bidston Road,	Birkenhead	Birkenhead			Mount Close	Bromborough	Claughton
Close,		Atherton			Birkenhead	Oxton					Oxton		
Bromborough		Street, New Brighton											
9 Mendell	4 Merseyview	Flat 4	53 Willmer	36 Hulme	Flat 1 31	Apartment	78 Town	44 Plumer	4 Bexley Court	Vyner'S Croft,	Flat B 101	16, Boniface	The Wilderness
Court,	, Higher	Wellington	Road	Close,	Devonshire	11, 98	Road	Drive,	Chetwynd Road	Claughton	Rowson Street	Close,	32 Quarry
Mendell	Bebington	Mansions, 25	Tranmere	Bromborough	REoaPd03	Bidston Road,	Tranmere	Birkenhead	Oxton		New Brighton	Bromborough	Road AE1ast
Close,		Atherton			Oxton	Oxton							Heswall
Bromborough		Street, New											
10 Mendell	31 Tudor	Brighton Flat 5	Flat 1 34	38 Hulme	29 Brunswick	Apartment	Flat 2 292	49 Plumer	11 Dawpool	15, Harrison	1 Roxburgh	18, Boniface	3 Kingsdale
Court,	Road ,	Wellington	Sandstone	Close,	Mews	12, 98	Laird Street	Drive,	Cottages	Close,	Avenue	Close,	Avenue Rock
Mendell	Tranmere	Mansions, 25	Drive Newton	Bromborough	Birkenhead	Bidston Road,	Birkenhead	Birkenhead	Telegraph Road	Eastham	Tranmere	Bromborough	Ferry
Close,		Atherton				Oxton			Caldy				
Bromborough		Street, New											
11 Mendell	Flat 2 34	Brighton Flat 6	18 Haydock	41 Hulme	539 Price	Apartment	Flat 1 97	51 Plumer	5 Dunraven	17, Harrison	3 Victoria Drive	21, Boniface	4 Springfield
Court,	King Street,	Wellington	Road	Close,	Street	14, 98	Westbourne	Drive,	Road West Kirby	Close,	West Kirby	Close,	Avenue
Mendell	Egremont	Mansions, 25	Egremont	Bromborough	Birkenhead	-	-	Birkenhead		Eastham		Bromborough	Newton

Close, Bromborough		Atherton Street, New Brighton				Bidston Road, Oxton	RAo1ad Birkenhead						
12 Mendell Court, Mendell Close, Bromborough	11 Seafield Road , New Ferry	Flat 7 Wellington Mansions, 25 Atherton Street, New Brighton	13 The Wiend Tranmere	6 Hulme Close, Bromborough	89 Bedford Road Rock Ferry	Apartment 15, 98 Bidston Road, Oxton	40 Clarence Road Seacombe	6 Plumer Drive, Birkenhead	7A Hilbre Road West Kirby	19, Harrison Close, Eastham	1 Darmonds Green West Kirby	32, Ashton Way, Bromborough	10 Norton Road West Kirby
14 Mendell Court, Mendell Close, Bromborough	Flat 1A 18 Bidston Road, Oxton	Flat 8 Wellington Mansions, 25 Atherton Street, New Brighton	301 Spital Road Bromborough	34 Palm Grove, Oxton	17 Holt Hill Terrace Tranmere	Apartment 16, 98 Bidston Road, Oxton	Flat 2 3 Waterloo Road New Brighton	8 Plumer Drive, Birkenhead	91 Arrowe Park Road Upton	20, Harrison Close, Eastham	30 Rufford Road Poulton	25, Boniface Close, Bromborough	Flat B 70 Balls Road Oxton
15 Mendell Court, Mendell Close, Bromborough	2 Thorburn Court Thorburn Road, New Ferry	Flat 9 Wellington Mansions, 25 Atherton Street, New Brighton	Flat 2 4 Devonshire Place Oxton	70a New Chester Road, Bromborough	91 Bedford Road Rock Ferry	Apartment 17, 98 Bidston Road, Oxton	34 Belmont Drive Pensby	119 Livingstone Street, Birkenhead	11 The Beacons South Drive Gayton	22, Harrison Close, Eastham	171 Seabank Road New Brighton	15, Boniface Close, Bromborough	48 Burford Avenue Liscard
16 Mendell Court, Mendell Close, Bromborough	GFF 63 albany Road, Rock Ferry	21 Farr Hall Drive, Heswall	28 Patten Street Birkenhead	42 Fountain Street, Tranmere	93 Bedford Road Rock Ferry	Apartment 18, 98 Bidston Road, Oxton	Greenacre Court Residential Ho8m Meeols Drive Hoylake	209 Beckwith Street, Birkenhead	2 The Village Bebington	24, Harrison Close, Eastham	38 Charlotte Road Egremont	18, Ashton Way, Bromborough	66 Durley Drive Prenton
17 Mendell Court, Mendell Close, Bromborough	2 Glyn Road , Liscard	Flat 1 140 Reeds Lane, Moreton	7 Mossy Bank Road Egremont	7A Salisbury Road, New Brighton	4 Cresson Bidston Road Oxton	Apartment 19, 98 Bidston Road, Oxton	52 Broadway Greasby	211 Beckwith Street, Birkenhead	2 The Village Bebington	27, Harrison Close, Eastham	239 Leasowe Road Leasowe	17, Boniface Close, Bromborough	89 Cheviot Road Prenton
18 Mendell Court, Mendell Close, Bromborough	77 Grove Road , Rock Ferry	Flat 1 139 Reeds Lane, Moreton	199 Beckwith Street Birkenhead	7B Salisbury Road, New Brighton	58 Faversham Way Rock Ferry	Apartment 20, 98 Bidston Road, Oxton	26 Rappart Road Egremont	213 Beckwith Street, Birkenhead	2 The Village Bebington	29, Harrison Close, Eastham	Flat 3 15 Lawrence Court Highfield South	27, Pool Lane, Bromborough	30 Radley Road Liscard
19 Mendell Court, Mendell Close, Bromborough	13 Victoria Road , Tranmere	Flat 10 139 Reeds Lane, Moreton	Flat 2 12 Alexandra Road Birkenhead	7C Salisbury Road, New Brighton	60 Faversham Way Rock Ferry	Apartment 21, 98 Bidston Road, Oxton	74 Derby Road Tranmere	213a Beckwith Street, Birkenhead	2 The Village Bebington	3, Harrison Close, Eastham	Flat 15A Broadway Higher Bebington	29, Pool Lane, Bromborough	184 Tollemache Road Birkenhead
20 Mendell Court, Mendell Close, Bromborough	12 Thorburn Court Thorburn Road, New Ferry	Flat 10 140 Reeds Lane, Moreton	Flat 9 137 Borough Road Seacombe	7D Salisbury Road, New Brighton	34 Windsor Street New Brighton	Apartment 21, 98 Bidston Road, Oxton	Flat 8 Somerset House New Chester RoaAd1 Rock Ferry	Flat 1, Cygnet Court, 21 Watson Street, Birkenhead	2 The Village Bebington	30, Harrison Close, Eastham	7C Holland Road Egremont	31, Pool Lane, Bromborough	6 Edenhurst Avenue Egremont
21 Mendell Court, Mendell Close, Bromborough	17 Queenswood Avenue , Higher Bebington	Flat 11 139 Reeds Lane, Moreton	2B Briardale Road Seacombe	7E Salisbury Road, New Brighton	240 Claughton Road Birkenhead	Flat 1, 9-15 , Claughton	34 Bishop Road Poulton	Flat 10, Cygnet Court, 21 Watson Street, Birkenhead	11 Banff Avenue Eastham	31, Harrison Close, Eastham	107 Liscard Road Liscard	37, Ashton Way, Bromborough	47 Gilroy Road Newton
22 Mendell Court, Mendell Close, Bromborough	539 New Chester Road , Bromborough	Flat 11 140 Reeds Lane, Moreton	51B Poulton Road Seacombe	7F Salisbury Road, New Brighton	39 Edith Road Seacombe	Flat 2, 9-15 Upton Road, Claughton	6 Lever Avenue Seacombe	Flat 11, Cygnet Court, 21 Watson Street, Birkenhead	55 Wheatland Lane Seacombe	32, Harrison Close, Eastham	7 Seaview Avenue Liscard	23, Boniface Close, Bromborough	33 Ridgemere Road Pensby

\GLOBALEUROPE\MANCHESTER\JOBS\270000\270539-00 WIRRAL PLANNING POLICY SUPPORT\03 EMPTY HOMES\TASK 2REPORT\TASK 2 REPORT DRAFT FOR ISSUE WITH APPENDICES ISSUE DOCX

Empty Homes Task 2 Report

23 Mendell Court, Mendell Close, Bromborough	Flat 12 139 Reeds Lane, Moreton	Flat 1 15 Douglas Street Birkenhead	1C Clwyd Street, New Brighton	3 Clifton Road Tranmere	Flat 3, 9-15, Upton Road, Claughton	83 Grosvenor Road Claughton	Flat 12, Cygnet Court, 21 Watson Street, Birkenhead	3 Witley Close Moreton	34, Harrison Close, Eastham	42 Cedar Avenue Higher Bebington	22, Boniface Close, Bromborough	Flat 3 53 Grange MounAt 1 Birkenhead
24 Mendell Court, Mendell Close, Bromborough	Flat 12 140 Reeds Lane, Moreton	108A Argyle Street Birkenhead	3C Clwyd Street, New Brighton	35 Hinderton Road Tranmere	Flat 4, 9-15 Upton Road, Claughton	40 Harrowby Road Tranmere	Flat 14, Cygnet Court, 21 Watson Street, Birkenhead	Ground Floor Flat, 5 Meols DriveHoylake	35, Harrison Close, Eastham	70 Royden Road Upton	36, Ashton Way, Bromborough	129 Brimstage Road Barnston
25 Mendell Court, Mendell Close, Bromborough	Flat 14 139 Reeds Lane, Moreton	Flat A, 23 Hamilton Square Birkenhead	5C Clwyd Street, New Brighton	15 Kings Court Kings Mount Oxton	Flat 5, 9-15 Upton Road, Claughton	25 Brentwood Street Poulton	Flat 15, Cygnet Court, 21 Watson Street, Birkenhead	26 Crofton Road Tranmere	38, Harrison Close, Eastham	105 Fishers Lane Pensby	1, Boniface Close, Bromborough	68 Church Road Tranmere
26 Mendell Court, Mendell Close, Bromborough	Flat 14 140 Reeds Lane, Moreton	Flat 4 15 Douglas Street Birkenhead	3 Edgehill Road, Moreton	Flat 2 43 Brougham Road Seacombe	Flat 6, 9-15 Upton Road, Claughton	Flat 1 82 Birkenhead RAo d Seacombe	Flat 2, Cygnet Court, 21 Watson Street, Birkenhead	15 Charlotte Road Egremont	39, Harrison Close, Eastham	2 Sandridge Road Pensby	33, Ashton Way, Bromborough	73 Brookhurst Avenue Bromborough
27 Mendell Court, Mendell Close, Bromborough	Flat 15 139 Reeds Lane, Moreton	Flat D 23 Hamilton Square Birkenhead	5 Edgehill Road, Moreton	3 Richmond Street New Brighton	Flat 7, 9-15 Upton Road, Claughton, Claughton	Ballynanty Court Residential Ho1m Heertford Drive Egremont	Flat 3, Cygnet Court, 21 Watson Street, Birkenhead	Premier Care Ltd 43683 Clifton Crescent	41, Harrison Close, Eastham	Ground Floor Flat 2 5 Euston Grove Birkenhead	35, Ashton Way, Bromborough	9 Tilston Road Liscard
28 Mendell Court, Mendell Close, Bromborough	Flat 15 140 Reeds Lane, Moreton	204 Cleveland Street Birkenhead	11 Imperial Avenue, New Brighton	495 Old Chester Road Rock Ferry	Flat 8, 9-15 Upton Road, Claughton	58 Bridle Road Eastham	Flat 4, Cygnet Court, 21 Watson Street, Birkenhead	10 Gordon Road New Brighton	7, Harrison Close, Eastham	206 Cleveland Street Birkenhead	34, Ashton Way, Bromborough	9 Heys Avenue Bromborough
29 Mendell Court, Mendell Close, Bromborough	Flat 16 139 Reeds Lane, Moreton	34 The Grove Poulton	37A Station Road, Wallasey	Flat 46 King Street HMS1 Egremont	Flat 9, 9-15 Upton Road, Claughton	10 Paterson Street Birkenhead	Flat 5, Cygnet Court, 21 Watson Street, Birkenhead	30 Portland Street Birkenhead	91B, Eastham Village Road, Eastham	9 Frankby Road Meols	14, Boniface Close, Bromborough	7 Grampian Avenue Moreton
30 Mendell Court, Mendell Close, Bromborough	Flat 16 140 Reeds Lane, Moreton	26 Harrowby Road Tranmere	95 The Rake, Bromborough	20 Sherlock Lane Poulton HMS1	Flat 10, 9-15 Upton Road, Claughton	41A Arrowe Park Road Upton	Flat 6, Cygnet Court, 21 Watson Street, Birkenhead	24 Aylsham Drive Upton	10, Hosking Close, Upton	5 Stonehill Avenue Bebington	31, Ashton Way, Bromborough	5 Spencer Avenue Moreton
31 Mendell Court, Mendell Close, Bromborough	Flat 17 139 Reeds Lane, Moreton	First Floor Flat 8 Lorne Road Oxton	97 The Rake, Bromborough	19 Frodsham Street Tranmere	14a Eastbourne Road, Birkenhead	Flat 15 Somerset House New Chester RoaAd1 Rock Ferry	Flat 7, Cygnet Court, 21 Watson Street, Birkenhead	37 West Knowe Bidston Road Oxton	11, Hosking Close, Upton	30 Rocklands Avenue Higher Bebington	38, Ashton Way, Bromborough	Flat 3 Broadway Higher BebingtonCH63
32 Mendell Court, Mendell Close, Bromborough	Flat 2 140 Reeds Lane, Moreton	27 Buccleuch Street Birkenhead	99 The Rake, B	romborough	1a The Nook, Birkenhead	38 Larch Road Tranmere	Flat 8, Cygnet Court, 21 Watson Street, Birkenhead	Gayton House 46 Well Lane Gayton	12, Hosking Close, Upton	Stone Court Ingestre Road Oxton	8, Ashton Way, Bromborough	28A Bebington Road Tranmere
33 Mendell Court, Mendell Close, Bromborough	Flat 2 139 Reeds Lane, Moreton	18 Avon Street Birkenhead	41 Eastham Vil Eastham	lage Road,	1b The Nook, Birkenhead	10 Churchill Avenue Birkenhead	Flat 9, Cygnet Court, 21 Watson Street, Birkenhead	34 Nursery Close Oxton	14, Hosking Close, Upton	20 Alfred Road Oxton	24, Boniface Close, Bromborough	12 Newling Street Birkenhead

34 Mendell Court, Mendell Close, Bromborough	Flat 3 139 Reeds Lane,	43 Menai Street	21 Magazine Road, Bromborough	14 College Way,	103 Harrowby	34 Leighton Road,	Flat 1 2 Ash Road Tranmere	2, Atholl Duncan	7 Alexandra Road	19, Ashton Way,	61A Seaview Road Liscard
-	Moreton	Birkenhead	-	Eastham	Road Tranmere	Tranmere		Drive, Upton	Birkenhead	Bromborough	
35 Mendell Court, Mendell	Flat 3 140	30 Paterson	22 Magazine Road,	1 College	10 Mersey	69 Hillside	2 Rose Mount	2, Hosking	37 Rivington	23, Ashton	8E North Drive
Close, Bromborough	Reeds Lane,	Street	Bromborough	Way,	Walk	Road,	Park Rose	Close, Upton	Road Poulton	Way,	New Brighton
	Moreton	Birkenhead		Eastham	Tranmere	Tranmere	Mount ClosAe1 Oxton			Bromborough	
36 Mendell Court, Mendell	Flat 4 140	38 Lincoln	23 Magazine Road,	11 College	Flat 1 292	71 Hillside	Flat 4 6	21B,	Flat 3 132 Mill	27, Ashton	53 Oakleigh
Close, Bromborough	Reeds Lane,	Street	Bromborough	Way,	Laird Street	Road,	Hamilton	Laburnam	Lane Liscard	Way,	Grove
	Moreton	Birkenhead		Eastham	Birkenhead	Tranmere	SquaEreP03 Birkenhead	Grove, Irby		Bromborough	Bebington
37 Mendell Court, Mendell	Flat 4 139	208	49 Magazine Road,	17 College	48 Gautby	73 Hillside	14 Willmer Road	42,	21 Prospect	10, Marshall	155 Leasowe
Close, Bromborough	Reeds Lane,	Cleveland	Bromborough	Way,	Road Bidston	Road,	Tranmere EP03	Thurstaston	Vale Liscard	Close,	Road Wallasey
	Moreton	Street Birkenhead		Eastham		Tranmere		Road, Irby		Bromborough	Village
38 Mendell Court, Mendell	Flat 5 139	14 Kenilworth	50 Magazine Road,	19 College	16 Malvern	75 Hillside	34 Gothic Street	5, Hosking	57 Murrayfield	8, Marshall	40 Kirkland
Close, Bromborough	Reeds Lane,	Road	Bromborough	Way,	Road	Road,	Rock Ferry EP03	Close, Upton	Drive Leasowe	Close,	Avenue
	Moreton	Egremont		Eastham	Wallasey Village	Tranmere				Bromborough	Tranmere
39 Mendell Court, Mendell	Flat 5 140	53 Wright	51 Magazine Road,	23 College	Flat 4 8	77 Hillside	Flat 4 11 Ashville	59 <i>,</i>	Underhill Hill	6, Marshall	76 New Ferry
Close, Bromborough	Reeds Lane,	Street	Bromborough	Way,	Caroline	Road,	RoadEP03	Thurstaston	Top Lane	Close,	Road New
	Moreton	Egremont		Eastham	Place Oxton	Tranmere	Birkenhead	Road, Irby	Gayton	Bromborough	Ferry
40 Mendell Court, Mendell	Flat 6 139	40 Kenilworth	52 Magazine Road,	16 College	10 Grosvenor	1 Kelvin	Flat 3 83	6, Hosking	72 Derby Road	4, Marshall	69 Corniche
Close, Bromborough	Reeds Lane,	Road	Bromborough	Way,	Place	Road,	Egerton StreeEt	Close, Upton	Tranmere	Close,	Road Port
	Moreton	Egremont		Eastham	Claughton	Tranmere	P03 New Brighton			Bromborough	Sunlight
41 Mendell Court, Mendell	Flat 6 140	2 Kinglake	59 Magazine Road,	21 College	75 Holt Hill	3 Kelvin	Flat 1 59 Wright	7, Hosking	Flat 3 26 Park	8, Altcar	3 Shaw Street
Close, Bromborough	Reeds Lane,	Road	Bromborough	Way,	Tranmere	Road,	StreetEP03	Close, Upton	Road South	Drive,	Hoylake
	Moreton	Egremont		Eastham	-1	Tranmere	Egremont	a	Birkenhead	Moreton	
42 Mendell Court, Mendell	Flat 7 139	80 Creanward	60 Magazine Road,	18 College	Flat 1 102	14 Albert	47 Whitford	Summerville,	19 Carlton	2A, Claushtan	6 Anstey Close
Close, Bromborough	Reeds Lane,	Greenwood	Bromborough	Way,	Victoria Record	Laver Close,	Road Tranmere	Frankby	Road Oxton	Claughton	Moreton
	Moreton	Lane Egremont		Eastham	RoaAd1 Tranmere	Birkenhead	EP03	Stiles, Frankby		Green, Oxton	
43 Mendell Court, Mendell	Flat 7 140	Top Floor Flat	61 Magazine Road,	31 College	148 East	1 The Spire,	53 Whitford	10, The	18 Albemarle	1, Arrowe	22 Kingsmead
Close, Bromborough	Reeds Lane,	20 Crescent	Bromborough	Way,	Float Quay	Westbourne	Road Tranmere	Ridge,	Road	House, 1C	Road South
, 3	Moreton	Road	e	Eastham	Dock Road	Road,	EP03	Heswall	Seacombe	Arrowe Park	Oxton
		Egremont			Seacombe	Birkenhead				Road, Upton	
44 Mendell Court, Mendell	Flat 8 139	6 Ripon	62 Magazine Road,	33 College	138 East	2 The Spire,	54 Fountain	1A, Border	Flat 20 Royal	2, Arrowe	109 Mark Rake
Close, Bromborough	Reeds Lane,	Street	Bromborough	Way,	Float Quay	Westbourne	Street Tranmere	Road,	Court Rock	House, 1C	Bromborough
	Moreton	Tranmere		Eastham	Dock Road Seacombe	Road, Birkenhead	EP03	Heswall	Lane West Rock Ferry	Arrowe Park Road, Upton	
45 Mendell Court, Mendell	Flat 8 140	38 Hampden	63 Magazine Road,	35 College	41 Priory	Flat 1, 15	8 Alvanley Place	1A, Castle	91 Briardale	3, Arrowe	Flat 12 Village
Close, Bromborough	Reeds Lane,	Road	Bromborough	Way,	Wharf	Hamilton	Birkenhead EP03	Drive,	Road Oxton	House, 1C	Court Village
	Moreton	Tranmere		Eastham	Birkenhead	Square, Birkenhead		Heswall		Arrowe Park Road, Upton	Road
46 Mendell Court, Mendell	Flat 9 139	17 Westbank	64 Magazine Road,	26 College	9 Ilchester	Flat 1, 16	1 Clarence Road	21A, Gayton	The Shieling 60	4, Arrowe	13B Kings
Close, Bromborough	Reeds Lane,	Road	Bromborough	Way,	Road	Hamilton	Seacombe EP03	Parkway,	Pipers Lane	House, 1C	Mount Oxton
	Moreton	Tranmere		Eastham	Seacombe	Square,		Gayton	Heswall	Arrowe Park	
47 Mendell Court, Mendell	Flat 9 140		65 Magazine Road,	37 College	97 Paterson	Birkenhead Flat 2, 15	Flat 4, 140	4, Hinderton	The Porch Raby	Road, Upton Windward	7 Sandcliffe
Close, Bromborough	Reeds Lane,		Bromborough	Way,	Street	Hamilton	Whetstone	Drive, Gayton	Road Thornton	House, 336,	Road Wallasey
close, bromborough	Moreton		Bromborougn	Eastham	Birkenhead	Square,	LaneEP03	Drive, Gayton	Hough	Telegraph	Village
					Sincincuu	Birkenhead	Tranmere			Road,	
										Heswall	
48 Mendell Court, Mendell	Land adjacent		66 Magazine Road,	28 College	143 East	Flat 2, 16	Flat 4 5 Cearns	62, Pipers	Flat 2 18	Indies Rest, 2	Flat B 7 Alpha
Close, Bromborough	to 10 Sea		Bromborough	Way,	Float Quay	Hamilton	Road EP03	Lane, Heswall	Queens Road	Woodend	Drive Rock
				Eastham			Oxton		Rock Ferry	Stables,	

49 Mendell Court, Mendell Close, Bromborough	Road, New Brighton 1 Daisy Lane, Poulton	67 Magazine Road, Bromborough	22 College Way, Eastham	Dock Road Seacombe 23 Kenilworth Road Egremont	Square, Birkenhead Flat 3, 15 Hamilton Square, Birkenhead	62 Westbourne Road Birkenhead EP04	Apartment 1, Longview, 271 Telegraph Road, Heswall	44 Harrowby Road Tranmere	Marsh Lane, Bebington Chester Road, Gayton	84A Seabank Road Egremont
50 Mendell Court, Mendell Close, Bromborough	2 Daisy Lane, Poulton	68 Magazine Road, Bromborough	20 College Way, Eastham	Flat, 102 Vittoria Street Birkenhead	Flat 3, 16 Hamilton Square, Birkenhead	Flat 2 37 Grange MounEt P04 Birkenhead	Apartment 2, Longview, 271 Telegraph Road, Heswall	105 St David Road Eastham	21-23, Rockybank Road, Tranmere	14 Felicity Grove Moreton
24 Magazine Road, Bromborough	4 Daisy Lane, Poulton	69 Magazine Road, Bromborough	25 College Way, Eastham	71 Poulton Road Seacombe	Flat 4, 15 Hamilton Square, Birkenhead	35 Edith Road Seacombe EP04	Apartment 3, Longview, 271 Telegraph Road, Heswall	32 Berwick Avenue Eastham	19, Kinloss Road, Greasby	16c Cumberland Road New Brighton
25 Magazine Road, Bromborough	5 Daisy Lane, Poulton	70 Magazine Road, Bromborough	27 College Way, Eastham	Flat 5 Royal Court Rock Lane WestEP02 Rock Ferry	Flat 4, 16 Hamilton Square, Birkenhead	63A Poulton Road Seacombe EP04	Apartment 4, Longview, 271 Telegraph Road, Heswall	32 Rowson Street New Brighton	20, Kinloss Road, Greasby	12 Oakridge Road Bromborough
26 Magazine Road, Bromborough	185B Raeburn Avenue, Eastham	71 Magazine Road, Bromborough	29 College Way, Eastham	20 Sunfield Road Moreton	Flat 5, 15 Hamilton Square, Birkenhead	380 Laird Street Birkenhead EP05	Apartment 5, Longview, 271 Telegraph Road, Heswall	Flat 6 45 Bidston Road Oxton	21, Kinloss Road, Greasby	First Floor Flat 2 Beresford Road Oxton
35 Magazine Road, Bromborough	127 Mount Road, Higher Bebington	72 Magazine Road, Bromborough	16 Wyndham Close, Eastham	62 Faversham Way Rock Ferry	Flat 5, 16 Hamilton Square, Birkenhead	Flat 5 22 Tapestry GardEePn0s5 Birkenhead	Jenga House, 105, Pipers Lane, Heswall	Flat 11 The Kings Gap Hoylake	22, Kinloss Road, Greasby	33 Highfield Grove Rock Ferry
36 Magazine Road, Bromborough	129 Mount Road, Higher Bebington	351B Woodchurch Road, Prenton	4 Wyndham Close,	Flat 4 43 Brougham RoEaPd03 Seacombe	Flat 1, 2 Tetbury Street, Birkenhead	130 Conway Street Birkenhead EP05	Stapledon House, 15, Dee View Road, Heswall	151 New Chester Road New Ferry	23, Kinloss Road, Greasby	1 Longfield Close Greasby
37 Magazine Road, Bromborough	129a Mount Road, Higher Bebington	29A Wright Street, Liscard	3 College Way, Eastham	Top Flat, 14 Wellington RoadEP03 Oxton	Flat 2, 2 Tetbury Street, Birkenhead	Bedsit 1 130 Conway StreEePt 5 Birkenhead	Summit, 5, Phillips Way, Heswall	52 Frobisher Road Leasowe	24, Kinloss Road, Greasby	8 Ferndale Avenue Frankby
32 Magazine Road, Bromborough	1 Edward Manton Close, Higher Bebington	29B Wright Street, Liscard	20 Wyndham Close, Eastham	6 Brinsworth House Grosvenor RoadEP03 Claughton	Flat 3, 2 Tetbury Street, Birkenhead	Bedsit 2 130 Conway StreEePt 5 Birkenhead	The Old School House, 22, School Hill, Heswall	13 Elm Terrace Hoylake	25, Kinloss Road, Greasby	89 Briardale Road Oxton
34 Magazine Road, Bromborough	3 Edward Manton Close, Higher Bebington	1 Great Eastern View New Ferry Road, New Ferry	18 Wyndham Close, Eastham	Flat A 22 King Street Egremont	Flat 4, 2 Tetbury Street, Birkenhead	Bedsit 3 130 Conway StreEePt 5 Birkenhead	The Warren, 10A, The Ridge, Heswall	36 Elm Avenue Upton	26, Kinloss Road, Greasby	25 Priory Road Seacombe
28 Magazine Road, Bromborough	2 Edward Manton Close, Higher Bebington	10 Great Eastern View New Ferry Road, New Ferry	Flat 6, 63 Acre Lane, Bromborough	34 Rudgrave Square Egremont	Flat 1, 704- 706 New Chester	Bedsit 4 130 Conway StreEePt 5 Birkenhead	19, Redstone Close, Meols	26 Arkwood Close Bromborough	27, Kinloss Road, Greasby	34 Guildford Street Egremont

					Road,					
38 Magazine	4 Edward	2 Great Eastern View New	Flat 1, 63	115 Priory	Bromborough Flat 2, 704-	Bedsit 5 130	3A, Morpeth	7 Priory Wharf	28, Kinloss	3 Hilton Grove
Road,	Manton Close,	Ferry Road, New Ferry	Acre Lane,	Wharf	706 New	Conway	Road,	Birkenhead	Road,	West Kirby
Bromborough	Higher Bebington		Bromborough	Birkenhead	Chester Road,	StreEePt 5 Birkenhead	Hoylake		Greasby	
	Debligton				Bromborough	birkeinieau				
43 Magazine	5 Edward	3 Great Eastern View New	Flat 2, 63	9 Lever	Flat 3, 704-	128 Hinderton	3B, Morpeth	18 School Lane	29, Kinloss	16 Victoria
Road,	Manton Close,	Ferry Road, New Ferry	Acre Lane,	Avenue	706 New	Road Tranmere EP05	Road,	Meols	Road,	Gardens
Bromborough	Higher Bebington		Bromborough	Seacombe	Chester Road,	EPUS	Hoylake		Greasby	Shrewsbury RoadCH43 1TH
	Ŭ				Bromborough					
44 Magazine Road,	6 Edward Manton Close,	4 Great Eastern View New Ferry Road, New Ferry	Flat 3, 63 Acre Lane,	319 Wheatland	Flat 4 <i>,</i> 704- 706 New	174 Rodney Street Tranmere	Birkenhead Road, Meols	14 Dawson Avenue	30, Kinloss Road,	95 Beaconsfield
Bromborough	Higher	reny Road, New Ferry	Bromborough	Lane	Chester	EP05	Road, Meois	Birkenhead	Greasby	Road New
	Bebington			Seacombe	Road,				,	Ferry
		E Greet Festern Misse New		26 Detter	Bromborough	12 Naniar Deed	Diskersheed	F2 Candridae	21 Kinland	A A subs Craws
45 Magazine Road,	Flat 1 65-67 Shrewsbury	5 Great Eastern View New Ferry Road, New Ferry	Flat 4, 63 Acre Lane,	26 Patten Street	Flat 5 <i>,</i> 704- 706 New	12 Napier Road New Ferry EP05	Birkenhead Road, Meols	52 Sandridge Road New	31, Kinloss Road,	4 Acuba Grove Tranmere
Bromborough	, Road, Oxton		Bromborough	Birkenhead	Chester	,	ŗ	Brighton	Greasby	
					Road, Bromborough					
27 Magazine	Flat 10 65-67	6 Great Eastern View New	Flat 5, 63	Flat 1 43	Flat 6, 704-	Flat 3 33	Birkenhead	120 Norwood	32, Kinloss	Flat 3, The
Road,	Shrewsbury	Ferry Road, New Ferry	Acre Lane,	Brougham	706 New	Hamilton	Road, Meols	Road Poulton	Road,	Grange, 506
Bromborough	Road, Oxton		Bromborough	RoEaPd03	Chester	SquEarPe05			Greasby	Old Chester
				Seacombe	Road, Bromborough	Birkenhead				Road, Rock Ferry
29 Magazine	Flat 11 65-67	7 Great Eastern View New	330 Frankby	17 Alwen	Flat 7, 704-	30 Larch Grove	Birkenhead	13 Cambridge	33, Kinloss	Ganilly 9
Road,	Shrewsbury	Ferry Road, New Ferry	Road,	Street	706 New	Bidston EP05	Road, Meols	Road	Road,	Gayton
Bromborough	Road, Oxton		Greasby	Birkenhead	Chester Road,			Bromborough	Greasby	ParkwaAy1 Gayton
					Bromborough					
33 Magazine	Flat 12 65-67	8 Great Eastern View New	46a Mill Lane,	Flat 2 1 John	Flat 8, 704-	1 Bedford	Flat 1,	Barnston	34, Kinloss	Bergblick
Road, Bromborough	Shrewsbury Road, Oxton	Ferry Road, New Ferry	Greasby	Street Birkenhead	706 New Chester	Avenue Rock Ferry EP05	Hoylake Cottage,	Towers Mansion Flat 5	Road, Greasby	Cottage Drive EaAs1t Gayton
					Road,	,	Deneshey	10 Barnston	,	
		0 Creat Fasters Mary Nav	22-	First Flags	Bromborough		Road, Meols	ToweCrsH	25 Kinlaga	
46 Magazine Road,	Flat 2 65-67 Shrewsbury	9 Great Eastern View New Ferry Road, New Ferry	23a Lyndhurst	First Floor Flat, 14	Flat 9 <i>,</i> 704- 706 New	Flat 2 175 Bedford	Flat 2, Hoylake	50 Derwent Road Higher	35, Kinloss Road,	1 The Beeches Highfield South
Bromborough	Road, Oxton	- ,, ,	Road, Irby	Wellington	Chester	RoaEdP05 Rock	Cottage,	Bebington	Greasby	Rock
				RoOaxdton	Road,	Ferry	Deneshey			
47 Magazine	Flat 3 65-67	50A Seabank Road, New	80a	Flat 3 7	Bromborough Flat 1, Darcy	5 Watson Court	Road, Meols Flat 3,	91 Quarry	36, Kinloss	839 Borough
Road,	Shrewsbury	Brighton	Downham	Euston Grove	Court, Wharf	Argyle Street	Hoylake	Avenue	Road,	Road Tranmere
Bromborough	Road, Oxton		Road South,	Birkenhead	Street, Port	EP05 Birkenhead	Cottage,	Bebington	Greasby	
			Heswall		Sunlight		Deneshey Road, Meols			
31 Magazine	Flat 4 65-67	50B Seabank Road, New	Annex,	62 Priory	Flat 10, Darcy	56 Holt Road	Flat 4,	56 Dalmorton	37, Kinloss	40 Heathdale
Road,	Shrewsbury	Brighton	Heather Hey,	Wharf	Court, Wharf	Tranmere EP05	Hoylake	Road New	Road,	Manor Heath
Bromborough	Road, Oxton		8 Oldfield Road,	Birkenhead	Street, Port Sunlight		Cottage, Deneshey	Brighton	Greasby	Road Bebington
			Heswall				Road, Meols			-
48 Magazine	Flat 5 65-67	Rose Cottage Poulton Road,	4 Pine Lodge,	10 Brimstage	Flat 11, Darcy	13 Lever Terrace	Flat 5,	30 Vicarage	Kingswood,	170 Leasowe
Road, Bromborough	Shrewsbury Road, Oxton	Spitral	Heswall	Street Oxton	Court, Wharf Street, Port	Tranmere EP05	Hoylake Cottage,	Grove Egremont	38, Eleanor Road, Bidston	Road Wallasey Village
2.0					Sunlight		Deneshey	-0.0.000		
							Road, Meols			

65 Bolton Road East, Bromborough	Flat 6 65-67 Shrewsbury Road, Oxton	92A King Street, Wallasey	18 Farr Hall Drive, Heswall	42 Mulberry Road Rock Ferry	Flat 12, Darcy Court, Wharf Street, Port Sunlight	23 Park Road Poulton HMP1	Flat 6, Hoylake Cottage, Deneshey Road, Meols	53 Lea Road Egremont	Tawny Hollow, 38A, Eleanor Road, Bidston	457 Woodchurch Road Prenton
67 Bolton Road East, Bromborough	Flat 7 65-67 Shrewsbury Road, Oxton	Flat, Sycamore Nursing Home, 54 Greenheys Road, Liscard	14 Gayton Road, Gayton	Flat 3 44 Waterloo RoaEdP03 New Brighton	Flat 14, Darcy Court, Wharf Street, Port Sunlight	St Margarets Sisters Of Charity MCoenrsveeyn tLane SouHtMh R1	1, King Street, Egremont	Flat 1 1B Sandon Road Egremont	Woodlands, 38B, Eleanor Road, Bidston	4 Crosfield Road Poulton
2 Sparks Croft, Bromborough	Flat 8 65-67 Shrewsbury Road, Oxton	1A Liscard House, Mill Lane	18 Grange Road, Heswall	Flat 2 44 Waterloo RoaEdP03 New Brighton	Flat 15, Darcy Court, Wharf Street, Port Sunlight	29 Liversidge Road Tranmere HMT1	142, Mill Lane, Liscard	Flat 3 18 Queens Road Rock Ferry	38B, Ford Road, Upton	52 Geneva Road Seacombe
4 Sparks Croft, Bromborough	Flat 9 65-67 Shrewsbury Road, Oxton	1B Liscard House, Mill Lane	88a Oldfield Drive, Heswall	Flat 1 44 Waterloo RoaEdP03 New Brighton	Flat 16, Darcy Court, Wharf Street, Port Sunlight	18a Grange Mount Birkenhead SL01	169, Wallasey Road, Liscard	52 King Street Egremont	50, Millhouse Lane, Moreton	103 Paterson Street Birkenhead
75 Bolton Road East, Bromborough	180a Borough Road, Seacombe	11 St Kildas Road, Moreton	Longacre, Cottage Lane, Gayton	Ground Floor Front, 14 Wellington Road Oxton	Flat 17, Darcy Court, Wharf Street, Port Sunlight	20 Shaw Street Tranmere SL01	2, Martins Lane, Liscard	9 Parkbridge Road Tranmere	34, Ludlow Grove, Bromborough	4 Claughton Place Birkenhead
61 Bolton Road East, Bromborough	180b Borough Road, Seacombe	9 The Dales Stavordale Road, Moreton	17a Dee Park Road, Heswall	Ground Floor Rear, 14 Wellington Road Oxton	Flat 18, Darcy Court, Wharf Street, Port Sunlight	6 The Lindens Alfred Road SL01 Oxton	210A, Liscard Road, Liscard	73 Circular Drive Greasby	Flat 1, 96, Wallasey Road, Liscard	Flat 184 Borough RoaEdP04 Seacombe
63 Bolton Road East, Bromborough	180c Borough Road, Seacombe	5 5 Heather Close, Moreton	35a Market Street, Hoylake	9 St Elmo Road Egremont	Flat 19, Darcy Court, Wharf Street, Port Sunlight	117 Grange Road West Birkenhead SL01	210B, Liscard Road, Liscard	Ground Floor Flat 1 South Road West Kirby	Flat 2, 96, Wallasey Road, Liscard	57 Harrowby Road Tranmere
1 Sparks Croft, Bromborough	1A Fairways, Prenton	7 7 Heather Close, Moreton	3 Bertram Drive, Meols	36C Liscard Road Egremont	Flat 2, Darcy Court, Wharf Street, Port Sunlight	Flat 5 3 Alexandra RoaSdL01 Birkenhead	3, King Street, Egremont	First Floor Flat 1 South Road West Kirby	Flat 3, 96, Wallasey Road, Liscard	52 Harrowby Road Tranmere
3 Sparks Croft, Bromborough	1 Ganney's Meadow Close, Woodchurch	82 Town Meadow Lane, Moreton	1 Fornalls Green Lane, Meols	Flat 1 2 Hinderton RoadEP03 Tranmere	Flat 20, Darcy Court, Wharf Street, Port Sunlight	82 Westbourne Road Birkenhead SL01	33, Urmson Road, Liscard	72 Acre Lane Bromborough	Flat 4, 96, Wallasey Road, Liscard	5 Dundonald Street Birkenhead
19 Sparks Croft, Bromborough	2 Ganney's Meadow Close, Woodchurch	84 Town Meadow Lane, Moreton	11 Carr Lane, Hoylake	Flat 3 2 Hinderton RoadEP03 Tranmere	Flat 21, Darcy Court, Wharf Street, Port Sunlight	Flat 7, 140 Whetstone Lane Tranmere SL01	3-5, Tobin Street, Egremont	142 Rodney Street Tranmere	1A, Eaton Road, West Kirby	34 Water Street Birkenhead
5 Sparks Croft, Bromborough	3 Ganney's Meadow Close, Woodchurch	1 Heather Close, Moreton	39 Barton Road, Hoylake	29 Townsend Street Bidston	Flat 22, Darcy Court, Wharf Street, Port Sunlight	71 Whitford Road Tranmere SL02	5, King Street, Egremont	141 Hinderton Road Tranmere	Apartment 1, Sandon Gardens, 59 Milner Road, Heswall	44 Argyle Street South Tranmere
7 Sparks Croft, Bromborough	4 Ganney's Meadow Close, Woodchurch	10 Heather Close, Moreton	3a Bertram Close, Meols	68 Bidston Road Oxton	Flat 23, Darcy Court, Wharf Street, Port Sunlight	6 Harrowby Road Tranmere SL02	68, Seaview Road, Liscard	3 Aigburth Grove Moreton	Apartment 2, Sandon Gardens, 59 Milner Road, Heswall	Flat 4 56-58 Market StrEeePt05 Birkenhead
9 Sparks Croft, Bromborough	5 Ganney's Meadow Close, Woodchurch	11 Heather Close, Moreton	17A Stanley Road, Hoylake	Flat 4 31 Devonshire REoaPd03 Oxton	Flat 24, Darcy Court, Wharf Street, Port Sunlight	7 Hood Street Poulton SL03	94, Seaview Road, Liscard	Flat 3 6 Salisbury Road New Brighton	Apartment 3, Sandon Gardens, 59 Milner Road, Heswall	54 Holt Hill Tranmere

11 Sparks Croft, Bromborough	6 Ganney's Meadow Close, Woodchurch	12 Heather Close, Moreton	48a Dovepoint Road, Meols	17 Ethel Road Seacombe	Flat 25, Darcy Court, Wharf Street, Port Sunlight	14 Liscard Road Seacombe SL03	Flat 1, 1 Urmson Road, Liscard	4b Shrewsbury Road West Kirby	Apartn Sandor Garder Milner Heswa
17 Sparks Croft, Bromborough	7 Ganney's Meadow Close, Woodchurch	15 Heather Close, Moreton	2A Bertram Drive, Meols	17 Cole Street Birkenhead	Flat 26, Darcy Court, Wharf Street, Port Sunlight	Flat 1 18 King Street SLO4 Egremont	Flat 1, 31 Urmson Road, Liscard	Flat 20, The Links Howbeck Road Oxton	Apartr Sando Garde Milner Heswa
10 Sparks Croft, New Ferry	8 Ganney's Meadow Close, Woodchurch	17 Heather Close, Moreton	140 Stavordale Road, Moreton	Flat 3 43 Brougham RoEaPd03 Seacombe	Flat 27, Darcy Court, Wharf Street, Port Sunlight	7 St Elmo Road Egremont SLO4	Flat 1, 82, Martin'S Lane, Liscard	12 Lea Road Egremont	Apartr Sando Garde Milner Heswa
8 Sparks Croft, Bromborough	9 Ganney's Meadow Close, Woodchurch	2 Heather Close, Moreton	140 Stavordale Road, Moreton	34 Patten Street Birkenhead	Flat 28, Darcy Court, Wharf Street, Port Sunlight	22 Church Gardens Egremont SLO4	Flat 1, Capitol House, 10 Seaview Road, Liscard	27A Egremont Promenade Egremont	Apartr Sando Garde Milner Heswa
6 Sparks Croft, Bromborough	10 Ganney's Meadow Close, Woodchurch	2A Mallard Way, Moreton	138 Stavordale Road, Moreton	19 Wycliffe Street Rock Ferry	Flat 29, Darcy Court, Wharf Street, Port Sunlight	9 St Lucia Road Egremont SL04	Flat 10, 1 Urmson Road, Liscard	Flat 4 17 Alexandra Road Birkenhead	Apartr Sando Garde Milner Heswa
21 Sparks Croft, Bromborough	11 Ganney's Meadow Close, Woodchurch	2B Mallard Way, Moreton	138 Stavordale Road, Moreton	25 Jessamine Road Tranmere	Flat 3, Darcy Court, Wharf Street, Port Sunlight		Flat 11, 1 Urmson Road, Liscard	Flat 6 17 Alexandra Road Birkenhead	Apartr Sando Garde Milner Heswa
27 Sparks Croft, Bromborough	12 Ganney's Meadow Close, Woodchurch	3 Heather Close, Moreton	136 Stavordale Road, Moreton	Vacant Shop 63 Brassey StreeHtMB1 Birkenhead	Flat 30, Darcy Court, Wharf Street, Port Sunlight		Flat 12, 1 Urmson Road, Liscard	20 Elmswood Road Tranmere	Apartr 10, Sai Garde Milner Heswa
77 Bolton Road East, Bromborough	Flat 1 Pelwood Court, Woodchurch	4 Heather Close, Moreton	136 Stavordale Road, Moreton	94 Craven Street Birkenhead	Flat 31, Darcy Court, Wharf Street, Port Sunlight		Flat 2, 1 Urmson Road, Liscard	19 Brownlow Road New Ferry	Apartr 11, Sai Garde Milner Heswa
23 Sparks Croft, Bromborough	Flat 2 Pelwood Court, Woodchurch	6 Heather Close, Moreton	134 Stavordale Road, Moreton	25 Morley Avenue Birkenhead	Flat 32, Darcy Court, Wharf Street, Port Sunlight		Flat 2, 31 Urmson Road, Liscard	8 Osborne Road New Brighton	Apartr 12, Sai Garde Milner Heswa
25 Sparks Croft, Bromborough	Flat 3 Pelwood Court, Woodchurch	68 Town Meadow Lane, Moreton	134 Stavordale Road, Moreton	18 Trentham Road Poulton	Flat 33, Darcy Court, Wharf Street, Port Sunlight		Flat 2, 82, Martin'S Lane, Liscard	169 Berkeley Court Childwall Green Woodchurch	Apartr 14, Sai Garde Milner Heswa
14 Sparks Croft, New Ferry	Flat 4 Pelwood Court, Woodchurch	76 Town Meadow Lane, Moreton	132 Stavordale Road, Moreton	57 Palatine Road Seacombe	Flat 34, Darcy Court, Wharf Street, Port Sunlight		Flat 2, Capitol House, 10 Seaview Road, Liscard	28 Rockville Street Rock Ferry	Apartr 15, Sar Garder Milner Heswa
16 Sparks Croft, Bromborough	Flat 5 Pelwood	78 Town Meadow Lane, Moreton	130 Stavordale	12A King Street Egremont	Flat 35, Darcy Court, Wharf		Flat 3, 1 Urmson Road, Liscard	376 Laird Street Birkenhead	Apartr 16, Sai Gardei

\GLOBALEUROPE\MANCHESTERUOBS\270000\270539-00 WIRRAL PLANNING POLICY SUPPORT\03 EMPTY HOMES\TASK 2REPORT\TASK 2 REPORT DRAFT FOR ISSUE WITH APPENDICES ISSUE DOCX

Empty Homes Task 2 Report

don dens, 59 ner Road, swall don dens, 59 ner Road, swall ndon dens, 59 ner Road, swall don dens, 59 ner Road, wall ndon dens, 59 ner Road, wall ndon dens, 59 ner Road, wall rtment Sandon dens, 59 ner Road, swall artment Sandon dens, 59 ner Road, wall artment Sandon dens, 59

artment 4, Flat 3 56-58 Market StrEeePt05 Birkenhead artment 5, 16 Water Street Birkenhead artment 6, 1 Water Street Birkenhead artment 7, 37 Napier Road New Ferry artment 8, 22 Caerwys Grove Tranmere artment 9, 12 Hawarden Avenue Birkenhead 11 Radnor Place Birkenhead Flat 122 Oxton RoadSL01 Birkenhead 43 Grange Mount Birkenhead Flat 1 17 Alexandra RoSadL01 Birkenhead Flat 11 Grange MounSt Birkenhead 104 Harrowby Road Tranmere

63a Albany Road, Rock Ferry	Court, Woodchurch Flat 6 Pelwood Court, Woodchurch	8 Heather Close, Moreton	Road, Moreton 128 1 Holborn Hill Stavordale Tranmere Road, Moreton	Street, Port Sunlight Flat 36, Darcy Court, Wharf Street, Port Sunlight	Flat 3, 31 Urmson Road, Liscard	29 Bayswater Road Wallasey Village	Milne Hesw Apart 17, Sa Garde Milne Hesw
63B Albany Road, Rock Ferry	Flat 7 Pelwood Court, Woodchurch	80 Town Meadow Lane, Moreton	1 Pooley Close, Wallasey	Flat 37, Darcy Court, Wharf Street, Port Sunlight	Flat 3, 82, Martin'S Lane, Liscard	539 Price Street Birkenhead	Apart 18, Sa Garde Milne Hesw
26 Seven Acres Lane, Thingwall	Flat 8 Pelwood Court, Woodchurch	86 Town Meadow Lane, Moreton	2 Pooley Close, Wallasey	Flat 38, Darcy Court, Wharf Street, Port Sunlight	Flat 3, Capitol House, 10 Seaview Road, Liscard	9 Harlech Street Seacombe	Apart 19, Sa Garde Milne Hesw
47 Cherrybank, Poulton	Flat 9 Pelwood Court, Woodchurch	88 Town Meadow Lane, Moreton	3 Pooley Close, Wallasey	Flat 39, Darcy Court, Wharf Street, Port Sunlight	Flat 4, 1 Urmson Road, Liscard	4 Carr House Lane Moreton	Apart 20, Sa Garde Milne Hesw
53 Cherrybank, Poulton	Flat 10 Pelwood Court, Woodchurch	9 Heather Close, Moreton	4 Pooley Close, Wallasey	Flat 4, Darcy Court, Wharf Street, Port Sunlight	Flat 4, 31 Urmson Road, Liscard	2A Grove Road Hoylake	Apart 21, Sa Garde Milne Hesw
49 Cherrybank, Poulton	Flat 11 Pelwood Court, Woodchurch	Prince Alfred Hotel Church Road, Seacombe	5 Pooley Close, Wallasey	Flat 40, Darcy Court, Wharf Street, Port Sunlight	Flat 4, 82, Martin'S Lane, Liscard	3 Mostyn Street Poulton	Apart 22, Sa Garde Milne Hesw
51 Cherrybank, Poulton	Flat 12 Pelwood Court, Woodchurch	Prince Alfred Hotel Church Road, Seacombe	6 Pooley Close, Wallasey	Flat 41, Darcy Court, Wharf Street, Port Sunlight	Flat 4, Capitol House, 10 Seaview Road, Liscard	Flat 15, Dures Court 8 Park Road West Claughton	Apart 23, Sa Garde Milne Hesw
48 Kennet Road, High Bebington	Flat 13 Pelwood Court, Woodchurch	Prince Alfred Hotel Church Road, Seacombe	Flat 1, Homecroft House, 7 Pooley Close, Liscard	Flat 42, Darcy Court, Wharf Street, Port Sunlight	Flat 5, 1 Urmson Road, Liscard	2 Compass Court North Drive	Apart 24, Sa Garde Milne Hesw
54 Kennet Road, High Bebington	Flat 14 Pelwood Court, Woodchurch	Prince Alfred Hotel Church Road, Seacombe	99a Manor Road, Wallasey	Flat 43, Darcy Court, Wharf Street, Port Sunlight	Flat 5, 31 Urmson Road, Liscard	14A Claughton Firs Oxton	Apart 25, Sa Garde Milne
52 Kennet Road, Higher Bebington	Flat 15 Pelwood Court, Woodchurch	Prince Alfred Hotel Church Road, Seacombe	99b Manor Road, Wallasey	Flat 44, Darcy Court, Wharf Street, Port Sunlight	Flat 6, 1 Urmson Road, Liscard	12 Howbeck Close Oxton	Hesw Apart 26, Sa Garde Milne
50 Kennet Road, Higher Bebington	Flat 16 Pelwood Court, Woodchurch	Prince Alfred Hotel Church Road, Seacombe	99c Manor Road, Wallasey	Flat 45, Darcy Court, Wharf Street, Port Sunlight	Flat 6, 31 Urmson Road, Liscard	56 Birch Road Oxton	Hesw Apart 27, Sa Garde Milne Hesw

VIGLOBALLEUROPEMANCHESTERJOBS/270000/270539-00 WIRRAL PLANNING POLICY SUPPORTIO3 EMPTY HOMES/ITASK 2 REPORT/TASK 2 REPORT DRAFT FOR ISSUE WITH APPENDICES ISSUE DOCX

ilner Road, eswall partment 31 Walker Sandon Place Tranmere rdens, 59 ilner Road, eswall 106 Harrowby artment Sandon Road Tranmere rdens, 59 ilner Road, swall 115 Elmswood artment Sandon Road Tranmere rdens, 59 ilner Road, eswall artment 41 Fountain Sandon Street rdens, 59 Tranmere ilner Road, eswall 142 Harrowby partment , Sandon Road Tranmere rdens, 59 ilner Road, eswall partment 58 Harrowby Sandon Road Tranmere rdens, 59 ilner Road, swall 43 Whitford artment Road Tranmere Sandon rdens, 59 ilner Road, swall partment 70 Harrowby Sandon Road Tranmere rdens, 59 ilner Road, eswall 116 Harrowby artment Sandon Road Tranmere rdens, 59 ilner Road, eswall 117 Elmswood partment Road Tranmere , Sandon rdens, 59 ilner Road, eswall partment 124 Derby Road Tranmere Sandon rdens, 59 ilner Road, Heswall

S6 Kennet Road, Higher BebingtonFlat 17 Pelwood Court, WoodchurchFlat 12 11 21 Webster Avenue, LiscardFlat 2, Homecroft House, 7 Pooley Close, LiscardFlat 46, Darcy Court, Wharf Sunlight336 Hoylake Road, Moreton12 St Davids Lane, NoctorumFlat 10 21 Webster Avenue, LiscardFlat 3, Homecroft House, 7 Pooley Close, LiscardFlat 47, Darcy Court, Wharf Sunlight15 Pinetree Grove, Moreton37 NoctorumFlat 11 21 Webster Avenue, LiscardFlat 4, Homecroft House, 7 Pooley Close, LiscardFlat 48, Darcy Court, Wharf Sunlight15 Pinetree Grove, Moreton37 NoctorumFlat 11 21 Webster Avenue, LiscardFlat 4, Homecroft House, 7 Pooley Close, LiscardFlat 49, Darcy Court, Wharf Sunlight16 Basement Flat 3, 2 Lim Grove, Noctorum39 NoctorumFlat 12 21 Webster Avenue, LiscardFlat 5, Homecroft House, 7 Pooley Close, LiscardFlat 49, Darcy Court, Wharf Sunlight68 Borrowdale Road, Road, Road, Road, Rock FortonFlat 15 21 Webster Avenue, LiscardFlat 6, Homecroft House, 7 Pooley Close, LiscardFlat 5, Darcy Court, Wharf Street, Port Sunlight8 Woodburn Drive, Gayton33 Bedford Road, Rock FerryFlat 15 21 Webster Avenue, LiscardFlat 7, Homecroft House, 7 Pooley Close, LiscardFlat 50, Darcy Court, Wharf Street, Port Sunlight12a Regent Road, Rock Ferry35 Bedford Road, Rock FerryFlat 16 21 Webster Avenue, LiscardFlat 8, Homecroft House, 7 Pooley Close, LiscardFlat 51, Darcy Court, Wharf Street, Port	Flat 6, Capitol House, 10 Seaview Road, Liscard Flat 7, 1 Urmson Road, Liscard Flat 7, 31 Urmson Road, Liscard Flat 7, Capitol House, 10 Seaview Road, Liscard Flat 8, 1 Urmson Road, Liscard Flat 8, 31 Urmson Road, Liscard Flat 9, 1 Urmson Road, Liscard	126 Harrowby Road Tranmere 69 Gotham Road Spital Flat 5 17 Alexandra Road Birkenhead 38 Nursery Close Oxton 26 Anderson Close Irby Flat 1 Dures Court Park Road West 23 Bertram Drive Meols	Apartmer 28, Sando Gardens, Milner Ro Heswall Apartmer 29, Sando Gardens, Milner Ro Heswall 3, Sando Gardens, Milner Ro Heswall 3, Holmsii Lane, Oxt 8B, The Ridgeway Meols 8C, The Ridgeway Meols 48A, Bridgenor
WoodchurchSunlight336 Hoylake Road, Moreton12 St Davids Lane, NoctorumFlat 10 21 Webster Avenue, LiscardFlat 3, Homecroft House, 7 Pooley Close, LiscardFlat 47, Darcy Court, Wharf Street, Port Sunlight15 Pinetree Grove, Moreton37 NoctorumFlat 11 21 Webster Avenue, LiscardFlat 4, Homecroft House, 7 Pooley Close, LiscardFlat 48, Darcy Court, Wharf Street, Port SunlightBasement Flat, 32 Elm Grove, Tranmere39 NoctorumFlat 12 21 Webster Avenue, LiscardFlat 5, Homecroft House, 7 Pooley Close, LiscardFlat 49, Darcy Court, Wharf Street, Port SunlightBasement Flat, 32 Elm Grove, TranmereRoad, Road, RockFlat 12 21 Webster Avenue, LiscardFlat 5, Homecroft House, 7 Pooley Close, LiscardFlat 49, Darcy Court, Wharf Street, Port Sunlight81 Haddon Road, Rock FerryFlat 15 21 Webster Avenue, LiscardFlat 6, Homecroft House, 7 Pooley Close, LiscardFlat 50, Darcy Court, Wharf Street, Port Sunlight12a Regent Road, Wallasey Village Liaron Livery Stables, Frankby35 Bedford Road, Rock Road, Rock FerryFlat 16 21 Webster Avenue, LiscardFlat 7, Homecroft House, 7 Pooley Close, LiscardFlat 50, Darcy Court, Wharf Street, Port Sunlight12a Regent Road, Nadi, Road, Rock FerryS Bedford Road, Rock LiscardFlat 16 21 Webster Avenue, LiscardFlat 8, Homecroft House, 7 Pooley Close, LiscardFlat 52, Darcy Court, Wharf Street, Port Sunlight12a Regent Road, Nadi, Road, Rock Ferry<	Road, Liscard Flat 7, 1 Urmson Road, Liscard Flat 7, 31 Urmson Road, Liscard Flat 7, Capitol House, 10 Seaview Road, Liscard Flat 8, 1 Urmson Road, Liscard Flat 8, 31 Urmson Road, Liscard Flat 8, 31 Urmson Road, Liscard	Road Spital Flat 5 17 Alexandra Road Birkenhead 38 Nursery Close Oxton 26 Anderson Close Irby Flat 1 Dures Court Park Road West 23 Bertram	Milner Ro Heswall Apartmer 29, Sando Gardens, Milner Ro Heswall Apartmer 30, Sando Gardens, Milner Ro Heswall 3, Holmsi Lane, Oxt 8B, The Ridgeway Meols 8C, The Ridgeway Meols 48A, Bridgenou
Road, MoretonLane, NoctorumLiscardPooley Close, LiscardCourt, Wharf Street, Port Sunlight15 Pinetree Grove, Moreton37 NoctorumFlat 11 21 Webster Avenue, LiscardFlat 4, Homecroft House, 7 Pooley Close, LiscardFlat 48, Darcy Court, Wharf Street, Port SunlightBasement Flat, 32 Elm Grove, Moreton39 NoctorumFlat 12 21 Webster Avenue, LiscardFlat 5, Homecroft House, 7 Pooley Close, LiscardFlat 49, Darcy Court, Wharf Street, Port SunlightBasement Flat, 32 Elm Grove, Tranmere39 NoctorumFlat 12 21 Webster Avenue, LiscardFlat 5, Homecroft House, 7 Pooley Close, LiscardFlat 49, Darcy Court, Wharf Street, Port Sunlight68 Borrowdale Road, Noeton1 Haddon FerryFlat 14 21 Webster Avenue, LiscardFlat 6, Homecroft House, 7 Pooley Close, LiscardFlat 5, Darcy Court, Wharf Street, Port Sunlight8 Woodburn Drive, Gayton33 Bedford Road, Rock FerryFlat 15 21 Webster Avenue, LiscardFlat 7, Homecroft House, 7 Pooley Close, LiscardFlat 50, Darcy Court, Wharf Street, Port Sunlight12a Regent Road, Wallasey Wilage Liafon Livery Stables, Frankby35 Bedford FerryFlat 17 21 Webster Avenue, LiscardFlat 9, Homecroft House, 7 Pooley Close, LiscardFlat 51, Darcy Court, Wharf Street, Port Sunlight12a Regent Road, Rock Ferry35 Bedford FerryFlat 17 21 Webster Avenue, LiscardFlat 9, Homecroft House, 7 Pooley Close, LiscardFlat 52, Darcy Court, Wharf Street, Port Sunlight	Urmson Road, Liscard Flat 7, 31 Urmson Road, Liscard Flat 7, Capitol House, 10 Seaview Road, Liscard Flat 8, 1 Urmson Road, Liscard Flat 8, 31 Urmson Road, Liscard Flat 9, 1 Urmson	Road Spital Flat 5 17 Alexandra Road Birkenhead 38 Nursery Close Oxton 26 Anderson Close Irby Flat 1 Dures Court Park Road West 23 Bertram	29, Sando Gardens, Milner Ro Heswall Apartmer 30, Sando Gardens, Milner Ro Heswall 3, Holmsi Lane, Oxt 8B, The Ridgeway Meols 8C, The Ridgeway Meols 48A, Bridgenor
MoretonNoctorumStreet, Port Sunlight15 Pinetree Grove, Moreton37 Noctorum Road, NoctorumFlat 11 21 Webster Avenue, LiscardFlat 4, Homecroft House, 7 Pooley Close, LiscardFlat 48, Darcy Court, Wharf Street, Port SunlightBasement Hat, 32 Elm Grove, Moreton39 NoctorumFlat 12 21 Webster Avenue, LiscardFlat 5, Homecroft House, 7 Pooley Close, LiscardFlat 49, Darcy Court, Wharf Street, Port SunlightBasement Fat, 32 Elm Grove, Tranmere39 NoctorumFlat 12 21 Webster Avenue, LiscardFlat 5, Homecroft House, 7 Pooley Close, LiscardFlat 49, Darcy Court, Wharf Street, Port Sunlight68 Borrowdale Road, A, Moreton1 Haddon Road, Rock FerryFlat 14 21 Webster Avenue, LiscardFlat 6, Homecroft House, 7 Pooley Close, LiscardFlat 5, Darcy Court, Wharf Street, Port Sunlight8 Woodburn Drive, Gayton33 Bedford Road, Rock FerryFlat 15 21 Webster Avenue, LiscardFlat 7, Homecroft House, 7 Pooley Close, LiscardFlat 50, Darcy Court, Wharf Street, Port Sunlight12a Regent Road, Wallasey Viliage Liscard35 Bedford FerryFlat 16 21 Webster Avenue, LiscardFlat 8, Homecroft House, 7 Pooley Close, LiscardFlat 51, Darcy Court, Wharf Street, Port Sunlight12a Regent Road, Rock Wallasey Viliage Liscard35 Bedford FerryFlat 16 21 Webster Avenue, LiscardFlat 8, Homecroft House, 7 Pooley Close, LiscardFlat 51, Darcy Court, Wharf Street, Port Sunlight12a Regent Road, Rock 	Road, Liscard Flat 7, 31 Urmson Road, Liscard Flat 7, Capitol House, 10 Seaview Road, Liscard Flat 8, 1 Urmson Road, Liscard Flat 8, 31 Urmson Road, Liscard Flat 9, 1 Urmson	Flat 5 17 Alexandra Road Birkenhead 38 Nursery Close Oxton 26 Anderson Close Irby Flat 1 Dures Court Park Road West 23 Bertram	Gardens, Milner Ro Heswall Apartmer 30, Sando Gardens, Milner Ro Heswall 3, Holmsi Lane, Oxt 8B, The Ridgeway Meols 8C, The Ridgeway Meols 48A, Bridgenou
Sunlight15 Pinetree Grove, Moreton37 NoctorumFlat 11 21 Webster Avenue, LiscardFlat 4, Homecroft House, 7 Pooley Close, LiscardFlat 48, Darcy Court, Wharf Street, Port SunlightBasement Flat, 32 Elin Grove, Tranmere39 NoctorumFlat 12 21 Webster Avenue, LiscardFlat 5, Homecroft House, 7 Pooley Close, LiscardFlat 49, Darcy Court, Wharf Street, Port Sunlight68 Borrowdale Road, Road, Road, Road, Road, Road, Road, Road, Road, Road, Road, Road, Road, Rock FerryFlat 14 21 Webster Avenue, LiscardFlat 6, Homecroft House, 7 Pooley Close, LiscardFlat 5, Darcy Court, Wharf Street, Port Sunlight8 Woodburn Drive, Gayton33 Bedford Road, Rock FerryFlat 15 21 Webster Avenue, LiscardFlat 7, Homecroft House, 7 Pooley Close, LiscardFlat 50, Darcy Court, Wharf Street, Port Sunlight12a Regent Road, Rock Village LiscardS5 Bedford Road, Rock Road, Rock FerryFlat 16 21 Webster Avenue, LiscardFlat 8, Homecroft House, 7 Pooley Close, LiscardFlat 51, Darcy Court, Wharf Street, Port Sunlight12a Regent Road, Rock Village LiscardS5 Bedford Road, Rock Road, Rock FerryFlat 17 21 Webster Avenue, LiscardFlat 9, Homecroft House, 7 Pooley Close, LiscardFlat 52, Darcy Court, Wharf Street, Port Sunlight12a Regent Road, Rock Ferry37 Bedford Road, Rock Road, Rock LiscardFlat 17 21 Webster Avenue, LiscardFlat 9, Homecroft House, 7 Pooley Close, LiscardFlat 52, Darcy Court, Wharf Street	Flat 7, 31 Urmson Road, Liscard Flat 7, Capitol House, 10 Seaview Road, Liscard Flat 8, 1 Urmson Road, Liscard Flat 8, 31 Urmson Road, Liscard Flat 9, 1 Urmson	Alexandra Road Birkenhead 38 Nursery Close Oxton 26 Anderson Close Irby Flat 1 Dures Court Park Road West 23 Bertram	Milner Ro Heswall Apartmer 30, Sando Gardens, Milner Ro Heswall 3, Holmsi Lane, Oxt 8B, The Ridgeway Meols 8C, The Ridgeway Meols 48A, Bridgenou
Grove, MoretonRoad, NoctorumLiscardPooley Close, LiscardCourt, Wharf Street, Port SunlightBasement Flat, 32 Elm Grove, Tranmere39 NoctorumFlat 12 21 Webster Avenue, LiscardFlat 5, Homecroft House, 7 Pooley Close, LiscardFlat 49, Darcy Court, Wharf Street, Port Sunlight68 Borrowdale Borrowdale Road, Noreton1 Haddon Road, Rock Flat 14 21 Webster Avenue, LiscardFlat 6, Homecroft House, 7 Pooley Close, LiscardFlat 5, Darcy Court, Wharf Street, Port Sunlight68 Borrowdale Noreton1 Haddon Road, Rock Flat 15 21 Webster Avenue, Road, RockFlat 15 21 Webster Avenue, LiscardFlat 7, Homecroft House, 7 Pooley Close, LiscardFlat 50, Darcy Court, Wharf Street, Port Sunlight8 Woodburn Drive, Gayton33 Bedford Road, Rock FerryFlat 16 21 Webster Avenue, LiscardFlat 8, Homecroft House, 7 Pooley Close, LiscardFlat 51, Darcy Court, Wharf Street, Port Sunlight12a Regent Road, Wallasey Village Larton Livery Stables, Frankby Stiles, Frankby37 Bedford Road, Rock FerryFlat 16 21 Webster Avenue, LiscardFlat 8, Homecroft House, 7 Pooley Close, LiscardFlat 51, Darcy Court, Wharf Street, Port Sunlight12a Regent Kadd, Road, Rock Ferry37 BedfordFlat 17 21 Webster Avenue, LiscardFlat 9, Homecroft House, 7 Pooley Close, LiscardFlat 52, Darcy Court, Wharf Street, Port Sunlight12a Regent Kadd, Road, Rock Ferry37 BedfordFlat 17 21 Webster Avenue, LiscardFlat 9, Homecroft House, 7 Pooley	Urmson Road, Liscard Flat 7, Capitol House, 10 Seaview Road, Liscard Flat 8, 1 Urmson Road, Liscard Flat 8, 31 Urmson Road, Liscard Flat 9, 1 Urmson	Alexandra Road Birkenhead 38 Nursery Close Oxton 26 Anderson Close Irby Flat 1 Dures Court Park Road West 23 Bertram	30, Sando Gardens, Milner Ro Heswall 3, Holmsi Lane, Oxt 8B, The Ridgeway Meols 8C, The Ridgeway Meols 48A, Bridgenoo
MoretonNoctorumStreet, Port SunlightBasement Flat, 32 Elm Grove, Tranmere39 NoctorumFlat 12 21 Webster Avenue, LiscardFlat 5, Homecroft House, 7 Pooley Close, LiscardFlat 49, Darcy Court, Wharf Street, Port Sunlight681 HaddonFlat 14 21 Webster Avenue, LiscardFlat 6, Homecroft House, 7 Pooley Close, LiscardFlat 5, Darcy Court, Wharf Street, Port Sunlight681 HaddonFlat 14 21 Webster Avenue, LiscardFlat 6, Homecroft House, 7 Pooley Close, LiscardFlat 5, Darcy Court, Wharf Street, Port Sunlight7880Road, Rock FerryLiscardPooley Close, Liscard Pooley Close, LiscardCourt, Wharf Sunlight8Woodburn Ferry33 Bedford FerryFlat 15 21 Webster Avenue, LiscardFlat 7, Homecroft House, 7 Pooley Close, LiscardFlat 50, Darcy Court, Wharf Sunlight12a Regent Road, Wallasey VillageS5 BedfordFlat 16 21 Webster Avenue, LiscardFlat 8, Homecroft House, 7 Pooley Close, LiscardFlat 51, Darcy Court, Wharf Street, Port Sunlight12a Regent VillageRoad, Rock FerryLiscardPooley Close, Liscard Pooley Close, LiscardCourt, Wharf Street, Port Sunlight12a Regent VillageS7 BedfordFlat 17 21 Webster Avenue, FerryFlat 9, Homecroft House, 7 Pooley Close, LiscardFlat 52, Darcy Pooley Close, LiscardVillage Lisc, Frankby37 Bedford Road, Rock FerryFlat 17 21 Webster Avenue, LiscardFlat 9, Homecroft House, 7 Pooley Close, LiscardFlat 52	Road, Liscard Flat 7, Capitol House, 10 Seaview Road, Liscard Flat 8, 1 Urmson Road, Liscard Flat 8, 31 Urmson Road, Liscard Flat 9, 1 Urmson	Road Birkenhead 38 Nursery Close Oxton 26 Anderson Close Irby Flat 1 Dures Court Park Road West 23 Bertram	Gardens, Milner Ro Heswall 3, Holmsi Lane, Oxt 8B, The Ridgeway Meols 8C, The Ridgeway Meols 48A, Bridgenoo
SunlightBasement Flat, 32 Elm Grove, Tranmere39 NoctorumFlat 221 Webster Avenue, LiscardFlat 5, Homecroft House, 7 Pooley Close, LiscardFlat 49, Darcy Court, Wharf Street, Port Sunlight681 HaddonFlat 14 21 Webster Avenue, LiscardFlat 6, Homecroft House, 7 Pooley Close, LiscardFlat 5, Darcy Court, Wharf Street, Port Sunlight681 HaddonFlat 14 21 Webster Avenue, LiscardFlat 6, Homecroft House, 7 Pooley Close, LiscardFlat 5, Darcy Court, Wharf Street, Port Sunlight80rowdale Road, MoretonRoad, Rock FerryFlat 15 21 Webster Avenue, LiscardFlat 7, Homecroft House, 7 Pooley Close, LiscardFlat 50, Darcy Court, Wharf Street, Port Sunlight12a Regent Road, Wallasey Village Laton Livery Stables, Frankby35 Bedford Road, Rock FerryFlat 16 21 Webster Avenue, LiscardFlat 8, Homecroft House, 7 Pooley Close, LiscardFlat 51, Darcy Court, Wharf Street, Port Sunlight12a Regent Road, Wallasey Village Liscard37 Bedford Road, Rock FerryFlat 17 21 Webster Avenue, LiscardFlat 9, Homecroft House, 7 Pooley Close, LiscardFlat 52, Darcy Flat 52, Darcy12a Regent Road, Rock Wallasey Village Liscard37 BedfordFlat 17 21 Webster Avenue, LiscardFlat 9, Homecroft House, 7 Pooley Close, LiscardFlat 52, Darcy Court, Wharf Street, Port12a Regent Road, Rock Wallasey Village37 BedfordFlat 17 21 Webster Avenue, LiscardFlat 9, Homecroft House, 7 Pooley Close, LiscardFlat 52, Darcy 	Flat 7, Capitol House, 10 Seaview Road, Liscard Flat 8, 1 Urmson Road, Liscard Flat 8, 31 Urmson Road, Liscard Flat 9, 1 Urmson	Birkenhead 38 Nursery Close Oxton 26 Anderson Close Irby Flat 1 Dures Court Park Road West 23 Bertram	Milner Ro Heswall 3, Holmsi Lane, Oxt 8B, The Ridgeway Meols 8C, The Ridgeway Meols 48A, Bridgenou
Flat, 32 Elm Grove, TranmereRoad, NoctorumLiscardPooley Close, LiscardCourt, Wharf Street, Port Sunlight681 HaddonFlat 14 21 Webster Avenue, LiscardFlat 6, Homecroft House, 7Flat 5, DarcyBorrowdale Road, Road, Road, RoretonRoad, Rock FerryLiscardFlat 5, Darcy8 Woodburn Drive, Gayton33 BedfordFlat 15 21 Webster Avenue, LiscardFlat 7, Homecroft House, 7Flat 50, Darcy Sunlight8 Woodburn Drive, Gayton33 BedfordFlat 15 21 Webster Avenue, LiscardFlat 7, Homecroft House, 7Flat 50, Darcy Court, Wharf Street, Port Sunlight12a Regent Road, Wallasey Village35 BedfordFlat 16 21 Webster Avenue, LiscardFlat 8, Homecroft House, 7Flat 51, Darcy Court, Wharf Street, Port Sunlight12a Regent Village35 BedfordFlat 16 21 Webster Avenue, LiscardFlat 8, Homecroft House, 7Flat 51, Darcy Court, Wharf Street, Port Sunlight12a Regent Village37 BedfordFlat 16 21 Webster Avenue, LiscardFlat 8, Homecroft House, 7Flat 51, Darcy Court, Wharf Street, Port Sunlight12a Regent Village37 BedfordFlat 17 21 Webster Avenue, LiscardFlat 9, Homecroft House, 7Flat 51, Darcy Court, Wharf Street, Port Sunlight12a Regent Village37 BedfordFlat 17 21 Webster Avenue, LiscardFlat 9, Homecroft House, 7Flat 52, Darcy Flat 52, Darcy12b Regent VillageStreet, PortStreet, PortStreet, Port12b Regent Villag	House, 10 Seaview Road, Liscard Flat 8, 1 Urmson Road, Liscard Flat 8, 31 Urmson Road, Liscard Flat 9, 1 Urmson	Close Oxton 26 Anderson Close Irby Flat 1 Dures Court Park Road West 23 Bertram	Lane, Oxt 8B, The Ridgeway Meols 8C, The Ridgeway Meols 48A, Bridgenou
Grove, TranmereNoctorumStreet, Port Sunlight681 HaddonFlat 14 21 Webster Avenue, LiscardFlat 6, Homecroft House, 7 Pooley Close, LiscardFlat 5, Darcy Court, Wharf Street, Port Sunlight68Road, RockLiscardPooley Close, LiscardCourt, Wharf Street, Port Sunlight700033 BedfordFlat 15 21 Webster Avenue, FerryFlat 7, Homecroft House, 7 Pooley Close, LiscardFlat 50, Darcy Court, Wharf Sunlight8 Woodburn Drive, Gayton33 BedfordFlat 15 21 Webster Avenue, FerryFlat 7, Homecroft House, 7 Pooley Close, LiscardFlat 50, Darcy Court, Wharf Street, Port Sunlight12a Regent Road, Wallasey35 BedfordFlat 16 21 Webster Avenue, LiscardFlat 8, Homecroft House, 7 Pooley Close, LiscardFlat 51, Darcy Court, Wharf Street, Port Sunlight12a Regent Wallasey35 BedfordFlat 16 21 Webster Avenue, LiscardFlat 8, Homecroft House, 7 Pooley Close, LiscardFlat 51, Darcy Court, Wharf Street, Port Street, Port Sunlight12a Regent Wallasey37 BedfordFlat 17 21 Webster Avenue, Frat 51Flat 9, Homecroft House, 7 Pooley Close, LiscardFlat 52, Darcy Court, Wharf Sunlight12a Regent Wallasey37 BedfordFlat 17 21 Webster Avenue, FrankbyFlat 9, Homecroft House, 7 Pooley Close, LiscardFlat 52, Darcy Court, Wharf Sunlight12a Regent WallaseyGod, Rock FerryLiscardPooley Close, LiscardCourt, Wharf Sunlight12a Regent WallaseyS7 BedfordFlat 1	Seaview Road, Liscard Flat 8, 1 Urmson Road, Liscard Flat 8, 31 Urmson Road, Liscard Flat 9, 1 Urmson	26 Anderson Close Irby Flat 1 Dures Court Park Road West 23 Bertram	8B, The Ridgeway Meols 8C, The Ridgeway Meols 48A, Bridgenoo
TranmereSunlight681 HaddonFlat 14 21 Webster Avenue, LiscardFlat 6, Homecroft House, 7 Pooley Close, LiscardFlat 5, Darcy Court, Wharf Street, Port SunlightRoad,FerryFlat 15 21 Webster Avenue, MoretonFlat 7, Homecroft House, 7 Pooley Close, LiscardFlat 5, Darcy Court, Wharf Sunlight8 Woodburn Drive, Gayton33 BedfordFlat 15 21 Webster Avenue, FerryFlat 7, Homecroft House, 7 Pooley Close, LiscardFlat 50, Darcy Court, Wharf Sunlight12a Regent Road, Road, Rock35 BedfordFlat 16 21 Webster Avenue, LiscardFlat 8, Homecroft House, 7 Pooley Close, LiscardFlat 51, Darcy Court, Wharf Street, Port Sunlight12a Regent Road, Road, RockS5 BedfordFlat 16 21 Webster Avenue, LiscardFlat 8, Homecroft House, 7 Pooley Close, LiscardFlat 51, Darcy Court, Wharf Street, Port Street, Port Street, Port Street, Port Street, Port SunlightVillageLiscardFlat 16 21 Webster Avenue, LiscardFlat 9, Homecroft House, 7 Pooley Close, LiscardFlat 52, Darcy Court, Wharf SunlightVillageLiscardFlat 17 21 Webster Avenue, FerryFlat 9, Homecroft House, 7 Pooley Close, LiscardFlat 52, Darcy Court, Wharf SunlightLarton Livery Stables, Frankby FerryRoad, Rock Road, Rock FerryFlat 17 21 Webster Avenue, Pooley Close, LiscardFlat 52, Darcy Court, Wharf Street, Port	Road, Liscard Flat 8, 1 Urmson Road, Liscard Flat 8, 31 Urmson Road, Liscard Flat 9, 1 Urmson	Close Irby Flat 1 Dures Court Park Road West 23 Bertram	Ridgeway Meols 8C, The Ridgeway Meols 48A, Bridgenou
681 HaddonFlat 14 21 Webster Avenue, LiscardFlat 6, Homecroft House, 7 Pooley Close, LiscardFlat 5, Darcy Court, Wharf Street, Port Sunlight8 Woodburn33 BedfordFlat 15 21 Webster Avenue, LiscardFlat 7, Homecroft House, 7 Pooley Close, LiscardFlat 50, Darcy Court, Wharf Sunlight8 Woodburn33 BedfordFlat 15 21 Webster Avenue, LiscardFlat 7, Homecroft House, 7 Pooley Close, LiscardFlat 50, Darcy Court, Wharf Street, Port Street, Port Street, Port Street, Port Street, Port12a Regent35 BedfordFlat 16 21 Webster Avenue, LiscardFlat 8, Homecroft House, 7 Pooley Close, LiscardFlat 51, Darcy Court, Wharf Street, Port Street, Port Sunlight12a Regent35 BedfordFlat 16 21 Webster Avenue, LiscardFlat 8, Homecroft House, 7 Pooley Close, LiscardFlat 51, Darcy Court, Wharf Street, Port Street, PortVillageLarton Livery Stables, Frankby37 BedfordFlat 17 21 Webster Avenue, LiscardFlat 9, Homecroft House, 7 Pooley Close, LiscardFlat 52, Darcy Court, Wharf Street, PortStiles, FrankbyRoad, Rock FerryLiscardPooley Close, LiscardCourt, Wharf Street, PortStiles, FrankbyRoad, Rock FerryLiscardPooley Close, LiscardCourt, Wharf 	Flat 8, 1 Urmson Road, Liscard Flat 8, 31 Urmson Road, Liscard Flat 9, 1 Urmson	Close Irby Flat 1 Dures Court Park Road West 23 Bertram	Ridgeway Meols 8C, The Ridgeway Meols 48A, Bridgenou
Borrowdale Road, Road, MoretonRoad, Rock FerryLiscardPooley Close, Liscard Drive, GaytonCourt, Wharf Street, Port Sunlight8 Woodburn Drive, Gayton33 Bedford Road, Rock FerryFlat 15 21 Webster Avenue, LiscardFlat 7, Homecroft House, 7 Pooley Close, LiscardFlat 50, Darcy Court, Wharf Street, Port Sunlight12a Regent Road, Road, Road, Rock Ferry35 Bedford Flat 16 21 Webster Avenue, LiscardFlat 8, Homecroft House, 7 Pooley Close, LiscardFlat 51, Darcy Court, Wharf Street, Port Sunlight12a Regent Road, Road, Wallasey Village35 Bedford FerryFlat 16 21 Webster Avenue, LiscardFlat 8, Homecroft House, 7 Pooley Close, LiscardFlat 51, Darcy Court, Wharf Street, Port Sunlight12a Regent Road, Road, Rock LiscardStreat 16 21 Webster Avenue, LiscardFlat 8, Homecroft House, 7 Pooley Close, LiscardFlat 51, Darcy Court, Wharf Street, Port Sunlight12a Regent Road, Rock Ferry37 BedfordFlat 17 21 Webster Avenue, LiscardFlat 9, Homecroft House, 7 Pooley Close, LiscardFlat 52, Darcy Court, Wharf Street, PortVillage Stiles, Frankby37 BedfordFlat 17 21 Webster Avenue, LiscardFlat 9, Homecroft House, 7 	Urmson Road, Liscard Flat 8, 31 Urmson Road, Liscard Flat 9, 1 Urmson	Close Irby Flat 1 Dures Court Park Road West 23 Bertram	Ridgeway Meols 8C, The Ridgeway Meols 48A, Bridgenou
Road, MoretonFerryStreet, Port Sunlight& Woodburn Drive, Gayton33 BedfordFlat 15 21 Webster Avenue, LiscardFlat 7, Homecroft House, 7 Pooley Close, LiscardFlat 50, Darcy Court, Wharf Street, Port Sunlight12a Regent Road, Road, Road, Rock Wallasey Village35 BedfordFlat 16 21 Webster Avenue, LiscardFlat 8, Homecroft House, 7 Pooley Close, LiscardFlat 51, Darcy Court, Wharf Street, Port Sunlight12a Regent Road, Road, Rock Wallasey Village35 BedfordFlat 16 21 Webster Avenue, LiscardFlat 8, Homecroft House, 7 Pooley Close, LiscardFlat 51, Darcy Court, Wharf Street, Port SunlightLarton Livery Stables, Frankby Stiles, Frankby37 BedfordFlat 17 21 Webster Avenue, LiscardFlat 9, Homecroft House, 7 Pooley Close, LiscardFlat 52, Darcy Court, Wharf Street, Port Striet, Port	Flat 8, 31 Urmson Road, Liscard Flat 9, 1 Urmson	Flat 1 Dures Court Park Road West 23 Bertram	Meols 8C, The Ridgeway Meols 48A, Bridgenoo
8 Woodburn Drive, Gayton33 BedfordFlat 15 21 Webster Avenue, LiscardFlat 7, Homecroft House, 7 Pooley Close, LiscardFlat 50, Darcy Court, Wharf Street, Port Sunlight12a Regent Road, Road, Rock Wallasey Village35 BedfordFlat 16 21 Webster Avenue, LiscardFlat 8, Homecroft House, 7 Pooley Close, LiscardFlat 51, Darcy Flat 51, DarcyVillage Larton Livery Stables, FrankbyFerryFlat 17 21 Webster Avenue, LiscardFlat 9, Homecroft House, 7 Pooley Close, LiscardFlat 52, Darcy Court, Wharf Street, Port SunlightStiles, Frankby37 BedfordFlat 17 21 Webster Avenue, LiscardFlat 9, Homecroft House, 7 Pooley Close, LiscardFlat 52, Darcy Court, Wharf Street, Port Street, Port	Urmson Road, Liscard Flat 9, 1 Urmson	Court Park Road West 23 Bertram	Ridgeway Meols 48A, Bridgenor
Drive, GaytonRoad, Rock FerryLiscardPooley Close, LiscardCourt, Wharf Street, Port Sunlight12a Regent35 BedfordFlat 16 21 Webster Avenue, LiscardFlat 8, Homecroft House, 7Flat 51, DarcyRoad,Road, RockLiscardPooley Close, LiscardCourt, Wharf SunlightWallaseyFerryLiscardPooley Close, LiscardCourt, Wharf Street, Port Street, Port SunlightVillage	Urmson Road, Liscard Flat 9, 1 Urmson	Court Park Road West 23 Bertram	Ridgeway Meols 48A, Bridgenor
FerryStreet, Port Sunlight12a Regent35 BedfordFlat 16 21 Webster Avenue, LiscardFlat 8, Homecroft House, 7Flat 51, DarcyRoad,Road, RockLiscardPooley Close, LiscardCourt, WharfWallaseyFerryStreet, Port SunlightVillage	Road, Liscard Flat 9, 1 Urmson	Road West 23 Bertram	Meols 48A, Bridgenor
IndexSunlight12a Regent35 BedfordFlat 16 21 Webster Avenue, LiscardFlat 8, Homecroft House, 7 Pooley Close, LiscardFlat 51, Darcy Court, Wharf Street, Port SunlightWallaseyFerryFerryStreet, Port SunlightVillageFlat 17 21 Webster Avenue, LiscardFlat 9, Homecroft House, 7 Pooley Close, LiscardFlat 52, Darcy Flat 52, DarcyStiles, FrankbyRoad, Rock FerryLiscardPooley Close, LiscardCourt, Wharf Street, PortStiles, FrankbyRoad, Rock FerryLiscardPooley Close, Liscard Pooley Close, LiscardCourt, Wharf Court, Wharf Street, Port	Flat 9, 1 Urmson	23 Bertram	48A, Bridgenoi
12a Regent35 BedfordFlat 16 21 Webster Avenue, LiscardFlat 8, Homecroft House, 7 Pooley Close, LiscardFlat 5, Darcy Court, Wharf Street, Port SunlightWallaseyFerryFerryStreet, Port SunlightVillageFlat 17 21 Webster Avenue, 	Urmson		Bridgenoi
Wallasey VillageFerryStreet, Port SunlightLarton Livery Stables, Frankby37 BedfordFlat 17 21 Webster Avenue, LiscardFlat 9, Homecroft House, 7 Pooley Close, LiscardFlat 52, Darcy Court, Wharf Street, PortStiles, FrankbyRoad, Rock FerryLiscardPooley Close, Liscard Street, PortCourt, Wharf Street, Port		Drive Meols	-
VillageSunlightLarton Livery Stables, Frankby37 BedfordFlat 17 21 Webster Avenue, LiscardFlat 9, Homecroft House, 7Flat 52, DarcyStiles, FrankbyRoad, RockLiscardPooley Close, LiscardCourt, Wharf Street, Port	Road, Liscard		Dood Dor
Larton Livery Stables, Frankby37 BedfordFlat 17 21 Webster Avenue, LiscardFlat 9, Homecroft House, 7Flat 52, DarcyStiles, FrankbyRoad, RockLiscardPooley Close, LiscardCourt, WharfFerryStreet, Port			Road, Per
Stiles, Frankby Road, Rock Liscard Pooley Close, Liscard Court, Wharf Ferry Street, Port	1 Dourson	262 Crital Dood	20 Flatak
Ferry Street, Port	1, Rowson Mews,	263 Spital Road Bromborough	29, Fletch Close,
, ·	Rowson	Bromborough	Woodchu
Sunlight	Street, New Brighton		
1 Mulberry 39 Bedford Flat 18 21 Webster Avenue, 73a King Street, Egremont Flat 53, Darcy	2, Rowson	42 St Andrews	1, Welling
Close, Rock Road, Rock Liscard Court, Wharf	Mews,	Road	Road, Oxt
Ferry Ferry Street, Port	Rowson	Bebington	
Sunlight	Street, New Brighton		
2 Mulberry 41 Bedford Flat 19 21 Webster Avenue, 73b King Street, Egremont Flat 54, Darcy	3, Nelson	41 Lower	25A,
Close, Rock Road, Rock Liscard Court, Wharf	Street, New	Green	Sycamore
Ferry Ferry Street, Port	Brighton	Woodchurch	Avenue,
Sunlight 3 Mulberry 43 Bedford Flat 2 21 Webster Avenue, Flat 1, 3-5 Tobin Street, Flat 55, Darcy	3, Rowson	73 Harrowby	Upton 2, Springf
Close, Rock Road, Rock Liscard Egremont Court, Wharf	Mews,	Road Tranmere	Avenue,
Ferry Ferry Street, Port	Rowson		Newton
Sunlight	Street, New Brighton		
4 Mulberry 1a Haddon Flat 3 21 Webster Avenue, Flat 2, 3-5 Tobin Street, Flat 56, Darcy	3A, Nelson	47 Talbot Court	4, Springf
Close, Rock Road, Rock Liscard Egremont Court, Wharf	Street, New	Village Road	Avenue,
Ferry Ferry Street, Port Sunlight Elet 1.52 Elet 4.21 Webster Avenue Elet 2.2 E Tabia Street Elet 7.2 Darage	Brighton	Oxton	Newton
5 MulberryFlat 1 53Flat 4 21 Webster Avenue,Flat 3, 3-5 Tobin Street,Flat 57, DarcyClose, RockWarren Drive,LiscardEgremontCourt, Wharf	3C, Duke Street, New	Flat 11 15 Lawrence	6, Springf Avenue,
Ferry Wallasey Street, Port	Brighton	Court Highfield	Newton
Sunlight			

\GLOBALEUROPE\MANCHESTER\JOBS\270000\270539-00 WIRRAL PLANNING POLICY SUPPORT\03 EMPTY HOMES\TASK 2REPORT\TASK 2 REPORT DRAFT FOR ISSUE WITH APPENDICES ISSUE DOCX

Empty Homes Task 2 Report

rtment Sandon dens, 59 ner Road,	56 Harrowby Road Tranmere
wall Irtment Sandon dens, 59 ner Road,	20 Florence Road Seacombe
wall Irtment Sandon dens, 59 ner Road, wall	65A Poulton Road Seacombe
lolmside e, Oxton	Flat 1 1 Hood Street Poulton
The geway, ols	33 Florence Road Seacombe
The geway, ols	41 Edith Road Seacombe
lgenorth d, Pensby	49A Poulton Road Seacombe
Fletcher se, odchurch	75 Brougham Road Seacombe
Vellington d, Oxton	36 llchester Road Seacombe
amore nue, on	35 Mainwaring Road Seacombe
pringfield nue, vton	78 Trafalgar Road Egremont
pringfield nue, vton	Flat 1 70 King Street Egremont
pringfield nue, vton	24 Wright Street Egremont

6 Mulberry	Flat 10 53	Flat 5 21 Webster Avenue,	87 Manor Road, Liscard	Flat 58, Darcy	3D, Duke	8, Sprin
Close, Rock	Warren Drive,	Liscard		Court, Wharf	Street, New	Avenue
Ferry	Wallasey			Street, Port	Brighton	Newtor
				Sunlight		
7 Mulberry	Flat 11 53	Flat 6 21 Webster Avenue,	87A Manor Road, Liscard	Flat 59, Darcy	4, Rowson	10,
Close, Rock	Warren Drive,	Liscard		Court, Wharf	Mews,	Springf
Ferry	Wallasey			Street, Port	Rowson	Avenue
				Sunlight	Street, New	Newtor
				C C	Brighton	
8 Mulberry	Flat 12 53	Flat 7 21 Webster Avenue,	56 Burnley Road, Moreton	Flat 6, Darcy	406, Portland	14,
Close, Rock	Warren Drive,	Liscard		Court, Wharf	Court,	, Springf
Ferry	Wallasey			Street, Port	Wellington	Avenue
,				Sunlight	Road, New	Newtor
					Brighton	
9 Mulberry	Flat 14 53	Flat 8 21 Webster Avenue,	17 Briscoe Drive, Moreton	Flat 7, Darcy	406A,	14A,
Close, Rock	Warren Drive,	Liscard	2, 2,,,,,,,,,,,,,,,,,,,,,,,,,,,,,,,,,,,	Court, Wharf	Portland	Springf
Ferry	Wallasey	Listara		Street, Port	Court,	Avenue
icity	wanasey			Sunlight	Wellington	Newtor
				Sumgit	Road, New	Newton
					Brighton	
10 Mulberry	Flat 15 53	Flat 9 21 Webster Avenue,	66 Burnley Road, Moreton	Flat 8, Darcy	5, Rowson	12,
Close, Rock	Warren Drive,	Liscard	of Burnley Road, Moreton	Court, Wharf		Springf
,	Wallasey	Liscalu			Mews,	
Ferry	wallasey			Street, Port	Rowson	Avenue
				Sunlight	Street, New	Newtor
11 Mulberry	Flat 16 53	1 Brassey Street, Birkenhead	64 Burnley Road, Moreton	Flat 0. Darau	Brighton 6, Rowson	C The
		I Blassey Street, Birkerineau	64 Burnley Road, Moreton	Flat 9, Darcy		6, The
Close, Rock	Warren Drive,			Court, Wharf	Mews,	Brambl
Ferry	Wallasey			Street, Port	Rowson	Stavoro
				Sunlight	Street, New	Road,
					Brighton	Moreto
12 Mulberry	Flat 17 53	3 Brassey Street, Birkenhead	62 Burnley Road, Moreton	Flat 1, 5	7, Rowson	5, The
Close, Rock	Warren Drive,			Egerton	Mews,	Brambl
Ferry	Wallasey			Road, New	Rowson	Stavoro
				Ferry	Street, New	Road,
					Brighton	Moreto
14 Mulberry	Flat 18a 53	19 Brassey Street, Birkenhead	60 Burnley Road, Moreton	Flat 2, 5	13A,	4, The
Close, Rock	Warren Drive,			Egerton	Marlborough	Brambl
Ferry	Wallasey			Road, New	Grove, Oxton	Stavoro
				Ferry		Road,
						Moreto
15 Mulberry	Flat 18b 53	21 Brassey Street, Birkenhead	58 Burnley Road, Moreton	Flat 3, 5	13B,	3 <i>,</i> The
Close, Rock	Warren Drive,			Egerton	Marlborough	Brambl
Ferry	Wallasey			Road, New	Grove, Oxton	Stavoro
				Ferry		Road,
						Moreto
16 Mulberry	Flat 2 53	10 Bray Street, Birkenhead	9a St Kildas Road, Moreton	2a	13C,	2 <i>,</i> The
Close, Rock	Warren Drive,			Coronation	Marlborough	Brambl
Ferry	Wallasey			Drive,	Grove, Oxton	Stavoro
				Bromborough		Road,
						Moreto
17 Mulberry	Flat 3 53	12 Bray Street, Birkenhead	9b St Kildas Road, Moreton	19a	13D,	1, The
Close, Rock	Warren Drive,			Queensbury	Marlborough	Brambl
Ferry	Wallasey			Avenue,	Grove, Oxton	Stavoro
				Bromborough		Road,
						Moreto
18 Mulberry	Flat 4 53	14 Bray Street, Birkenhead	Flat 1 Richmond House, 120	Flat 1, Hough	36, Slatey	1, Oxho
Close, Rock	Warren Drive,	-	Victoria Road, New Brighton	Bank, 51	Road, Oxton	Close,
Ferry	Wallasey		-	Bromborough		Moreto
	-			÷		

\GLOBALEUROPE\MANCHESTER\JOBS\270000\270539-00 WIRRAL PLANNING POLICY SUPPORT\03 EMPTY HOMES\TASK 2REPORT\TASK 2 REPORT DRAFT FOR ISSUE WITH APPENDICES ISSUE DOCX

Empty Homes Task 2 Report

Springfield enue, wton ringfield enue, wton ingfield enue, wton ringfield enue, wton ingfield enue, wton The mbles, vordale ad, reton Dxholme se, reton

	1ulberry e, Rock y	Flat 5 53 Warren Drive, Wallasey	16 Bray Street, Birkenhead	Flat 2, Richmond House, 120 Victoria Road, New Brighton	Road, Bebington Flat 10, Hough Bank, 51 Bromborough	38, Slatey Road, Oxton	2, Oxhol Close, Moretoi
	1ulberry e, Rock y	Flat 6 53 Warren Drive, Wallasey	17 Bray Street, Birkenhead	Flat 3, Richmond House, 120 Victoria Road, New Brighton	Road, Bebington Flat 11, Hough Bank, 51 Bromborough	3A, Poplar Road, Oxton	4, Oxhol Close, Moretor
48 Woo Lane Pren		Flat 7 53 Warren Drive, Wallasey	19 Bray Street, Birkenhead	Flat 1, 26 Holland Road, New Brighton	Road, Bebington Flat 12, Hough Bank, 51 Bromborough Road,	321A, Pensby Road, Pensby	5, Oxhol Close, Moretor
46 Woc Lane Pren		Flat 8 53 Warren Drive, Wallasey	21 Bray Street, Birkenhead	Flat 2, 26 Holland Road, New Brighton	Bebington Flat 14, Hough Bank, 51 Bromborough Road,	87A, Sparks Lane, Thingwall	3, Thorn Close, Moretor
44 Woo Lane Pren		Flat 9 53 Warren Drive, Wallasey	2 Brett Street, Birkenhead	Flat 1, 32 Hamilton Road, New Brighton	Bebington Flat 15, Hough Bank, 51 Bromborough Road, Bebington	8A, Old Meadow Road, Pensby	1, Thorn Close, Moretor
42 Woc Lane Pren		2 Bryce Close, Bromborough	4 Brett Street, Birkenhead	Flat 2, 32 Hamilton Road, New Brighton	Bebington Flat 16, Hough Bank, 51 Bromborough Road, Road,	94A, Irby Road, Heswall	6, Thorn Close, Moretor
40 Woo Lane Pren		20 Hulme Close, Bromborough	6 Brett Street, Birkenhead	Flat 3, 32 Hamilton Road, New Brighton	Bebington Flat 17, Hough Bank, 51 Bromborough Road,	White Gables, 2A, Whaley Lane, Irby	8, Thorn Close, Moretor
38 Woo Lane Pren		21 Bryce Drive, Bromborough	8 Brett Street, Birkenhead	Flat 4, 32 Hamilton Road, New Brighton	Bebington Flat 18, Hough Bank, 51 Bromborough Road,	1, Archway Close, Tranmere	10, Thornfie Close, Moretor
1 Ch Close Pren		26 Hulme Close, Bromborough	10 Brett Street, Birkenhead	Flat 5, 32 Hamilton Road, New Brighton	Bebington Flat 19, Hough Bank, 51 Bromborough Road, Bebington	1, Memorial Drive, Tranmere	102, Fer View Ro Moretor

\GLOBALEUROPE\MANCHESTER\JOBS\270000\270539-00 WIRRAL PLANNING POLICY SUPPORT\03 EMPTY HOMES\TASK 2REPORT\TASK 2 REPORT DRAFT FOR ISSUE WITH APPENDICES ISSUE DOCX

Empty Homes Task 2 Report

holme

, ton

holme , ton

holme

ton

ornfield , ton

ornfield

, ton

ornfield , ton

ornfield

, ton

nfield e,

ton

Fender Road, eton

2 Chalkley Close,	32 Hulme Close,	12 Brett Street, Birkenhead	Flat 6, 32 Hamilton Road, New Brighton	Flat 2, Hough Bank, 51	10, Archway Close,	96, Fende View Roa
Prenton	Bromborough			Bromborough Road, Bebington	Tranmere	Moreton
3 Chalkley	11 Hulme	21 Brett Street, Birkenhead	Flat 7, 32 Hamilton Road, New	Flat 20,	10, Memorial	98, Fende
Close,	Close,		Brighton	Hough Bank,	Drive,	View Roa
Prenton	Bromborough			51	Tranmere	Moreton
				Bromborough Road,		
4 Challulau		22 Ductt Studiet Dirlightend	Flat 0, 22 Hamilton Dand, Now	Bebington	1004	100 Fand
4 Chalkley Close,	28 Hulme Close,	23 Brett Street, Birkenhead	Flat 8, 32 Hamilton Road, New Brighton	Flat 21, Hough Bank,	100A, Woodchurch	100, Fend View Roa
Prenton	Bromborough		bigitton	51	Lane,	Moreton
				Bromborough	Prenton	
				Road,		
				Bebington		
5 Chalkley	30 Hulme	25 Brett Street, Birkenhead	Flat 9, 32 Hamilton Road, New	Flat 22,	109A, Mount	12,
Close,	Close,		Brighton	Hough Bank,	Road,	Thornfield
Prenton	Bromborough			51 Brownhammach	Tranmere	Close,
				Bromborough Road,		Moreton
				Bebington		
6 Chalkley	34 Hulme	27 Brett Street, Birkenhead	Flat 10, 32 Hamilton Road,	Flat 23,	11, Archway	14,
Close,	Close,		New Brighton	Hough Bank,	Close,	Thornfield
Prenton	Bromborough		-	51	Tranmere	Close,
				Bromborough		Moreton
				Road,		
	25.44			Bebington		4.6
7 Chalkley	25 Hulme	29 Brett Street, Birkenhead	Flat 11, 32 Hamilton Road,	Flat 24,	11, Memorial	16, Thornfield
Close <i>,</i> Prenton	Close, Bromborough		New Brighton	Hough Bank, 51	Drive, Tranmere	Close,
Trenton	Bromborough			Bromborough	Hannere	Moreton
				Road,		
				Bebington		
8 Chalkley	27 Hulme	31 Brett Street, Birkenhead	Flat 12, 32 Hamilton Road,	Flat 25,	12, Archway	104, Fend
Close,	Close,		Boundary Road, New Brighton	Hough Bank,	Close,	View Roa
Prenton	Bromborough			51 Basarda a sanada	Tranmere	Moreton
				Bromborough Road,		
				Bebington		
The Willows,	29 Hulme	33 Brett Street, Birkenhead	Flat 14 32 Hamilton Road,	Flat 26,	12, Memorial	106, Fend
Gayton Farm	Close,	,	New Brighton	Hough Bank,	Drive,	View Roa
Road, Gayton	Bromborough		-	51	Tranmere	Moreton
				Bromborough		
				Road,		
FA Damage		25 Death Character Distance in a		Bebington	14 Analysis	10 Th -
5A Rowson Street, New	31 Hulme Close,	35 Brett Street, Birkenhead	Flat 15, 32 Hamilton Road, New Brighton	Flat 27, Hough Bank,	14, Archway	10, The Brambles
Brighton	Bromborough		New Bighton	51	Close, Tranmere	Stavordal
Digitori	bromborough			Bromborough	Humilere	Road,
				Road,		Moreton
				Bebington		
	Flat 1 31	37 Brett Street, Birkenhead	Flat 16, 32 Hamilton Road,	Flat 3, Hough	14, Memorial	2, Thornfi
	Falkland Road,		New Brighton	Bank, 51	Drive,	Close,
	Egremont			Bromborough	Tranmere	Moreton
				Road, Bebington		
				Depiligion		

\GLOBALEUROPE\MANCHESTER\JOBS\270000\270539-00 WIRRAL PLANNING POLICY SUPPORT\03 EMPTY HOMES\TASK 2REPORT\TASK 2 REPORT DRAFT FOR ISSUE WITH APPENDICES ISSUE DOCX

Empty Homes Task 2 Report

Fender v Road, reton

Fender v Road, eton

, Fender v Road, reton

rnfield

rnfield e, reton

rnfield e, eton

, Fender v Road, reton

, Fender v Road, eton

The nbles, ordale

hornfield

	20 Breatt Streagt Birling has d	Flat 17, 22 Llausiltan Daad			4, Thornfield
Flat 2 31 Falkland Road,	39 Brett Street, Birkenhead	Flat 17, 32 Hamilton Road, New Brighton	Flat 4, Hough Bank, 51	15, Archway Close,	4, mormeia Close,
Egremont		New Digiton	Bromborough	Tranmere	Moreton
2810110110			Road,	indimiere	Morecom
			Bebington		
Flat 3 31	41 Brett Street, Birkenhead	Flat 18, 32 Hamilton Road,	Flat 5, Hough	15, Memorial	14, The
Falkland Road,	·	New Brighton	Bank, 51	Drive,	Brambles,
Egremont		Ū.	Bromborough	Tranmere	Stavordale
			Road,		Road,
			Bebington		Moreton
Flat 4 31	1 Brill Street, Birkenhead	Flat 19, 32 Hamilton Road,	Flat 6, Hough	16, Archway	12, The
Falkland Road,		New Brighton	Bank, 51	Close,	Brambles,
Egremont			Bromborough	Tranmere	Stavordale
			Road,		Road,
			Bebington		Moreton
104 Vyner	18 Laird Street, Birkenhead	Flat 20, 32 Hamilton Road,	Flat 7, Hough	16, Memorial	11, The
Road South,		New Brighton	Bank, 51	Drive,	Brambles,
Noctorum			Bromborough	Tranmere	Stavordale
			Road,		Road,
7Eo Egorton	20 Laird Street, Birkenhead	Flat 21, 32 Hamilton Road,	Bebington Flat 8, Hough	17, Archway	Moreton 91, Fender
75a Egerton Street, New	20 Land Street, Birkennead	New Brighton	Bank, 51	Close,	View Road,
Brighton		New Bigitton	Bromborough	Tranmere	Moreton
Bighton			Road,	Humilere	Worcton
			Bebington		
75b Egerton	25A Allport Lane,	Flat 22, 32 Hamilton Road,	Flat 9, Hough	17, Memorial	9, The
Street, New	Bromborough	New Brighton	Bank, 51	Drive,	Brambles,
Brighton		0	Bromborough	Tranmere	Stavordale
C C			Road,		Road,
			Bebington		Moreton
55 Faversham	89 Pipers Lane, Heswall	Flat 23, 32 Hamilton Road,	Treetops,	18, Archway	8, The
Way, Rock		New Brighton	Church Road,	Close,	Brambles,
Ferry			Thornton	Tranmere	Stavordale
			Hough		Road,
					Moreton
68 Faversham	2A Hoscote Park, West Kirby	Flat 24, 32 Hamilton Road,	5 Taylor	18, Memorial	7, The
Way, Rock		New Brighton	Place, Oxton	Drive,	Brambles,
Ferry				Tranmere	Stavordale
					Road,
72 Favorsham	20 Haccata Dark Wast Kirby	Flat 25, 22 Hamilton Boad	12 Lingdolo	10 Archwov	Moreton 3, Oxholme
72 Faversham Way, Rock	2B Hoscote Park, West Kirby	Flat 25, 32 Hamilton Road, New Brighton	12 Lingdale Road,	19, Archway Close,	Close,
Ferry		New Bigitton	Claughton	Tranmere	Moreton
87 Bedford	45A Hertford Drive, New	30 Hamilton Road, New	1 Westmount	19, Memorial	89, Fender
Road, Rock	Brighton	Brighton	Place,	Drive,	View Road,
Ferry	28	2	Claughton	Tranmere	Moreton
57 Faversham	45B Hertford Drive, New	28 Hamilton Road, New	2 Westmount	2, Archway	87, Fender
Way, Rock	Brighton	Brighton	Place,	Close,	View Road,
Ferry	0	C C	Claughton	Tranmere	Moreton
70 Faversham	244 Irby	26 Hamilton Road, New	3 Westmount	20, Archway	85, Fender
Way, Rock	Road, Irby	Brighton	Place,	Close,	View Road,
Ferry			Claughton	Tranmere	Moreton
60 Faversham	23 Bray Street, Birkenhead	24 Hamilton Road, New	4 Westmount	20, Memorial	58A, Albion
Drive, Rock		Brighton	Place,	Drive,	Street, New
Ferry			Claughton	Tranmere	Brighton
62 Faversham	24 Bray Street, Birkenhead	22 Hamilton Road, New	1 Westmount	21, Archway	58, Albion
Way, Rock		Brighton	Park,	Close,	Street, New
Ferry			Claughton	Tranmere	Brighton

\GLOBALEUROPE\MANCHESTER\JOBS\270000\270539-00 WIRRAL PLANNING POLICY SUPPORT\03 EMPTY HOMES\TASK 2REPORT\TASK 2 REPORT DRAFT FOR ISSUE WITH APPENDICES ISSUE DOCX

Empty Homes Task 2 Report

se, reton The mbles, vordale ad, reton The mbles, vordale ad, reton The mbles, vordale ad, reton Fender w Road, reton The mbles, vordale ad, reton he mbles, vordale ad, reton The mbles, vordale ad, reton Dxholme se, reton Fender w Road, reton Fender w Road, reton Fender w Road, reton , Albion eet, New ghton Albion eet, New ghton

85 Bedford Road, Rock	26 Bray Street, Birkenhead	20 Hamilton Road, New Brighton	2 Westmount Park,	21, Memorial Drive,	56A, Albio Street, Ne
Ferry			Claughton	Tranmere	Brighton
89 Bedford	2 Laird Street, Birkenhead	18 Hamilton Road, New	3 Westmount	22, Memorial	56, Albior
Road, Rock		Brighton	Park,	Drive,	Street, Ne
Ferry			Claughton	Tranmere	Brighton
11a Percy	4 Laird Street, Birkenhead	16 Hamilton Road, New	4 Westmount	3, Archway	52, Albior
Road,		Brighton	Park,	Close,	Street, Ne
Seacombe			Claughton	Tranmere	Brighton
11b Percy	212 Park Road North,	155a Mount Road, New	5 Westmount	3, Memorial	54, Albior
Road,	Birkenhead	Brighton	Park,	Drive,	Street, Ne
Seacombe			Claughton	Tranmere	Brighton
13a Percy	214 Park Road North,	330a Woodchurch Road,	6 Westmount	4, Archway	3A, The
Road,	Birkenhead	Prenton	Park,	Close,	Ridgeway
Seacombe			Claughton	Tranmere	Gayton
13b Percy	216 Park Road North,	5 Village Road, Oxton	1 Taylor	5, Archway	1,
Road,	Birkenhead	-	Place, Oxton	Close,	Thurstast
Seacombe				Tranmere	Gardens,
					Thurstast
					Road,
					Heswall
9a Percy	Flat 1 The Redshanks, 121	1A Fairview Close, Oxton	2 Taylor	5, Memorial	2,
Road,	Market Street, Hoylake	· · · · · · · · · · · · · · · · · · ·	Place, Oxton	Drive,	Thurstast
Seacombe				Tranmere	Gardens,
					Thurstast
					Road,
					Heswall
9b Percy	Flat 10 The Redshanks, 121	23 Whitfield Lane, Heswall	3 Taylor	6, Archway	5,
Road,	Market Street, Hoylake		Place, Oxton	Close,	Thurstast
Seacombe	Market Street, Hoylake			Tranmere	Gardens,
				Humere	Thurstast
					Road,
					Heswall
114a Vyner	Flat 11 The Redshanks, 121	Annex, Oak Tree Cottage,	4 Taylor	621B,	2, Memor
Road South,	Market Street, Hoylake	Barnston	Place, Oxton	Borough	Drive,
Bidston	Warket Street, Hoyake	Barnston		Road,	Tranmere
blaston				Birkenhead	Traininere
114b Vyner	Flat 12 The Redshanks, 121	123 Somerset Road, Pensby	6 Taylor	7, Archway	46, Memo
Road South,	Market Street, Hoylake	125 501161361 1080, Pelisby	Place, Oxton	Close,	Drive,
Bidston	Warket Street, Hoylake		Place, Oxtoli	Tranmere	
5 School Lane,	Flat 14 The Redshanks, 121	Annova 122 Samarrat Baad	15 College	7, Memorial	Tranmere 44, Memo
		Annexe, 123 Somerset Road,			
Bidston	Market Street, Hoylake	Pensby	Way, Eastham	Drive, Tranmere	Drive, Tranmere
7 Cohool Long	Flat 15 The Dedehanks 121	04a Waadahuwah Lawa			
7 School Lane,	Flat 15 The Redshanks, 121	84a Woodchurch Lane,	2 College	704A,	42, Memo
Bidston	Market Street, Hoylake	Prenton	Way,	Borough	Drive,
			Eastham	Road,	Tranmere
	Flat 4C The Dedahamlar 424	Odh Maradaharah Lawa		Birkenhead	40 14-
205a Seabank	Flat 16 The Redshanks, 121	84b Woodchurch Lane,	1 Wyndham	8, Archway	40, Memo
Road, New	Market Street, Hoylake	Prenton	Close,	Close,	Drive,
Brighton			Eastham	Tranmere	Tranmere
9a Marulhananah	Flat 17 The Redshanks, 121	8 Clarence Road, Tranmere	10 Wyndham	8, Memorial	23, Memo
Marlborough	Market Street, Hoylake		Close,	Drive,	Drive,
Road, New			Eastham	Tranmere	Tranmere
Brighton	_				
	Flat 18 The Redshanks, 121	25a Greenbank Road,	12 Wyndham	9, Archway	31, Memo
9b					
9b Marlborough Road, New	Market Street, Hoylake	Tranmere	Close, Eastham	Close, Tranmere	Drive, Tranmere

\GLOBALEUROPE\MANCHESTER\JOBS\270000\270539-00 WIRRAL PLANNING POLICY SUPPORT\03 EMPTY HOMES\TASK 2REPORT\TASK 2 REPORT DRAFT FOR ISSUE WITH APPENDICES ISSUE DOCX

Empty Homes Task 2 Report

, Albion et, New hton Albion et, New hton Albion et, New hton Albion et, New hton The geway, ton rstaston dens, rstaston d, wall rstaston dens, rstaston d, wall rstaston dens, rstaston d, wall 1emorial e, nmere Memorial e, nmere Memorial e, nmere Memorial e, mere Memorial e, nmere Memorial e, nmere Memorial

mere

1a Seaview Avenue,	Flat 19 The Redshanks, 121	83 Woodchurch Lane, Prenton	14 Wyndham Close,	9, Memorial Drive,	25, Memo Drive,
Liscard	Market Street, Hoylake		Eastham	Tranmere	Tranmere
1b Seaview	Flat 2 The Redshanks, 121	71a Woodchurch Lane,	2 Wyndham	92A, Prenton	27, Mem
Avenue,	Market Street, Hoylake	Prenton	Close,	Road East,	Drive,
Liscard	Warket Street, Hoylake	Frenton	Eastham	Tranmere	Tranmere
Odd Acre	Flat 20 The Redshanks, 121	90A Woodchurch Lane,	3 Wyndham	92B, Prenton	
		Prenton	Close,	Road East,	29, Mem
Montgomery	Market Street, Hoylake	Prenton	Eastham	Tranmere	Drive,
Hill, Caldy	Elat 21 The Podshanks 121	7442 Borough Boad Tranmoro	5 Wyndham	92C, Prenton	Tranmere 28 Mom
Flat 1 121 King	Flat 21 The Redshanks, 121 Market Street, Hoylake	744a Borough Road, Tranmere	Close,	Road East,	38, Mem
Street, Liscard	Warket Street, Hoylake		Eastham	Tranmere	Drive, Tranmere
Flat 2 121 King	Flat 22 The Redshanks, 121	744b Borough Road, Tranmere	6 Wyndham	Flat 1, 391,	36, Mem
Street, Liscard	Market Street, Hoylake	744b Borougii Road, Traimere	Close,	Woodchurch	Drive,
Street, Liscard	Warket Street, Hoylake		Eastham		
			EdSUIdIII	Road, Bronton	Tranmere
Elat 2 121 King	Flat 23 The Redshanks, 121	14 The Old Manor, Mersey	8 Wyndham	Prenton	24 Mom
Flat 3 121 King Street, Liscard		Lane South, Rock Ferry	,	Flat 2, 391, Woodchurch	34, Mem Drive,
Street, Liscaru	Market Street, Hoylake	Lane South, Rock Perry	Close, Eastham		
			EdSUIdIII	Road,	Tranmere
Creater	Flat 24 The Dedehanks 121	10 The Old Manage Marson		Prenton	22 Мат
Grange	Flat 24 The Redshanks, 121	16 The Old Manor, Mersey	23 College	Flat 3, 391,	32, Mem
Cottage Pine	Market Street, Hoylake	Lane South, Rock Ferry	Way, Eastham	Woodchurch	Drive,
Tree Drive,			EdSUIdIII	Road,	Tranmere
Newton Flat 1 151	Flat 25 The Redshanks, 121	Flat 2 FF F7 Old Chaster	24 Collogo	Prenton	20 Mam
		Flat 3, 55-57 Old Chester	24 College	505, Old	30, Mem
Victoria Road,	Market Street, Hoylake	Road, Rock Ferry	Way,	Chester Bood Book	Drive,
New Brighton			Eastham	Road, Rock	Tranmere
Flat 2 151	Flat 26 The Redshanks, 121	1 The Old Manar, Marcov Lana	20 Collogo	Ferry Flat 1, 22	29 Mam
	-	1 The Old Manor, Mersey Lane	30 College	· ·	28, Mem
Victoria Road,	Market Street, Hoylake	South, Rock Ferry	Way, Eastham	Farlow Road,	Drive, Tranmere
New Brighton Flat 3 151	Elat 27 The Rodebanks 121	4 The Old Maner, Mercey Lane		Rock Ferry	
Victoria Road,	Flat 27 The Redshanks, 121 Market Street, Hoylake	4 The Old Manor, Mersey Lane South, Rock Ferry	32 College	Flat 2, 22 Farlow Road,	26, Mem
	Warket Street, Hoylake	South, Rock Felly	Way, Eastham		Drive,
New Brighton Flat 4 151	Flat 28 The Redshanks, 121	5 The Old Manor, Mersey Lane	34 College	Rock Ferry Flat 3, 22	Tranmere 24, Mem
Victoria Road,	Market Street, Hoylake	South, Rock Ferry	-	Farlow Road,	
New Brighton	Warket Street, Hoylake	South, Rock Felly	Way, Eastham		Drive,
212 Breck	Flat 29 The Redshanks, 121	6 The Old Manor, Mersey Lane		Rock Ferry Flat 4, 22	Tranmere 22 Mom
Road,	Market Street, Hoylake	South, Rock Ferry	36 College Way,	Farlow Road,	33, Mem Drive,
	Warket Street, Hoylake	South, Rock Perry		Rock Ferry	
Wallasey 212a Breck	Flat 3 The Redshanks, 121	2 The Old Manor, Mersey Lane	Eastham 38 College	119, Poulton	Tranmere 45, Mem
Road,	Market Street, Hoylake	South, Rock Ferry	-	Road,	Drive,
Wallasey	Market Street, Hoylake	South, Nock Terry	Way, Eastham	Seacombe	Tranmere
Flat 11 12,	Flat 30 The Redshanks, 121	3 The Old Manor, Mersey Lane	39 College	Flat 1, 2A,	47, Mem
Oxton	Market Street, Hoylake	South, Rock Ferry	Way,	Elmswood	Drive,
Oxton	Warket Street, Hoylake	South, Rock Perry	Eastham	Road,	
			EdSUIdIII	,	Tranmere
Flat 12 12,	Flat 31 The Redshanks, 121	19 The Old Manor, Mersey	40 College	Egremont Flat 2, 2A,	49, Mem
		Lane South, Rock Ferry	-	Elmswood	
Oxton	Market Street, Hoylake	Lane South, Rock Perry	Way, Eastham		Drive,
			Eastham	Road, Egremont	Tranmere
Elat 1/ 12	Elat 22 The Bodshanks 121	15 The Old Manar Marcay	42 Collogo	Egremont	E1 Mam
Flat 14 12,	Flat 32 The Redshanks, 121	15 The Old Manor, Mersey	42 College	10, Benedict	51, Mem
Oxton	Market Street, Hoylake	Lane South, Rock Ferry	Way, Eastham	Close, Woodchurch	Drive, Tranmore
Elat 15 10	Elat 22 The Dedehaster 121	17 The Old Manar Marson	Eastham	Woodchurch	Tranmere 52 Mom
Flat 15 12, Ovton	Flat 33 The Redshanks, 121	17 The Old Manor, Mersey	5 College	11, Benedict	53, Mem
Oxton	Market Street, Hoylake	Lane South, Rock Ferry	Way, Eastham	Close, Woodchurch	Drive, Tranmore
			Eastham	Woodchurch	Tranmere

\GLOBALEUROPE\MANCHESTERUOBS\270000\270539-00 WIRRAL PLANNING POLICY SUPPORT\03 EMPTY HOMES\TASK 2REPORT\TASK 2 REPORT DRAFT FOR ISSUE WITH APPENDICES ISSUE DOCX

Empty Homes Task 2 Report

Memorial ve, nmere Memorial ve, nmere Memorial ve, nmere Memorial ve, nmere Memorial ،ve, nmere Memorial ve, nmere

Memorial

ve,

nmere Memorial

nmere

Memorial

ve,

nmere

Memorial

ve,

nmere Memorial

nmere

75.5	Flat 4 The Redshanks, 121	18 The Old Manor, Mersey	7 College	12, Benedict	55, Memorial
75a Woodchurch	Market Street, Hoylake	Lane South, Rock Ferry	Way,	Close,	Drive,
Road, Oxton	Warket Street, Hoylake	Lane South, Nock Ferry	Eastham	Woodchurch	Tranmere
75b	Flat 5 The Redshanks, 121	7 The Old Manor, Mersey Lane	7 Wyndham	14, Benedict	57, Memorial
Woodchurch	Market Street, Hoylake	South, Rock Ferry	Close,	Close,	Drive,
Road, Oxton	Warket Street, Hoylake	South, Rock Perry	Eastham	Woodchurch	Tranmere
	Elat 6 The Bodshanks 121	42 Willow Close Boulton			
75c Woodchurch	Flat 6 The Redshanks, 121	42 Willow Close, Poulton	9 College	15, Benedict	59, Memorial
	Market Street, Hoylake		Way, Eastham	Close, Woodeburgh	Drive,
Road, Oxton	Flat 7 The Dedshanks 121	41 Willow Class Deviltor		Woodchurch	Tranmere
75d	Flat 7 The Redshanks, 121	41 Willow Close, Poulton	9 Wyndham	16, Benedict	37, Memorial
Woodchurch	Market Street, Hoylake		Close,	Close,	Drive,
Road, Oxton	Flat 0 The Dedaharder 424	40 Million Class Daultar	Eastham	Woodchurch	Tranmere
75e	Flat 8 The Redshanks, 121	40 Willow Close, Poulton	16 Creanfields	17, Benedict	39, Memorial
Woodchurch	Market Street, Hoylake		Greenfields	Close,	Drive,
Road, Oxton			Crescent,	Woodchurch	Tranmere
			Bromborough		CA NA
43a The	Flat 9 The Redshanks, 121	39 Willow Close, Poulton	13A Hall	19, Benedict	61, Memorial
Woodlands,	Market Street, Hoylake		Drive,	Close,	Drive,
Birkenhead			Greasby	Woodchurch	Tranmere
15 Marine	160 Poulton Road, Wallasey	38 Willow Close, Poulton	First Floor	21, Benedict	63, Memorial
Terrace, New			Flat, 1	Close,	Drive,
Brighton			Downham	Woodchurch	Tranmere
			Road South,		
			Heswall		
Flat 1 33	19 Lang Lane, West Kirby	37 Willow Close, Poulton	16 Gayton	23, Benedict	65, Memorial
Seabank Road,			Parkway,	Close,	Drive,
New Brighton			Gayton	Woodchurch	Tranmere
Flat 2 33	100 Chapelhill Road, Moreton	36 Willow Close, Poulton	2A Sandfield	25, Benedict	67, Memorial
Seabank Road,			Park, Heswall	Close,	Drive,
New Brighton				Woodchurch	Tranmere
Flat 3 33	102 Chapelhill Road, Moreton	35 Willow Close, Poulton	Flat 1, 27	4 <i>,</i> The	73, Memorial
Seabank Road,			Banks Road,	Stables,	Drive,
New Brighton			West Kirby	Manor Drive,	Tranmere
				Upton	
Flat 4 33	104 Chapelhill Road, Moreton	34 Willow Close, Poulton	Flat 2, 27	5, Camden	62, Memorial
Seabank Road,			Banks Road,	Mews, New	Drive,
New Brighton			West Kirby	Hey Road,	Tranmere
				Woodchurch	
Flat 5 33	106 Chapelhill Road, Moreton	33 Willow Close, Poulton	21 Park Road,	6, Camden	60, Memorial
Seabank Road,			West Kirby	Mews, New	Drive,
New Brighton				Hey Road,	Tranmere
				Woodchurch	
Flat 6 33	108 Chapelhill Road, Moreton	32 Willow Close, Poulton	2 Sandhey	9, Benedict	35, Memorial
Seabank Road,			Road,	Close,	Drive,
New Brighton			Hoylake	Woodchurch	Tranmere
Flat 7 33	110 Chapelhill Road, Moreton	31 Willow Close, Poulton	68 Meols	Pinetree	69, Memorial
Seabank Road,			Parade,	Cottage, 50,	Drive,
New Brighton			Hoylake	Moreton	Tranmere
				Road, Upton	
Flat 8 33	112 Chapelhill Road, Moreton	30 Willow Close, Poulton	8 Grove	15, Rockland	71, Memorial
Seabank Road,			Place,	Road, New	Drive,
New Brighton			Hoylake	Brighton	Tranmere
Flat 9 33	114 Chapelhill Road, Moreton	29 Willow Close, Poulton	1B Grange	17, Rockland	75, Memorial
Seabank Road,			Road, West	Road, New	Drive,
New Brighton			Kirby	Brighton	Tranmere
169a Poulton	116 Chapelhill Road, Moreton	28 Willow Close, Poulton	Apartment 1,	Claremount	56, Memorial
Road, Poulton			16A Lingdale	Road, Liscard	Drive,
					Tranmere

\GLOBALEUROPE\MANCHESTER\JOBS\270000\270539-00 WIRRAL PLANNING POLICY SUPPORT\03 EMPTY HOMES\TASK 2REPORT\TASK 2 REPORT DRAFT FOR ISSUE WITH APPENDICES ISSUE DOCX

Empty Homes Task 2 Report

emorial nere emorial

Tranmere

			Road, West		
474 - Daultan	140 Charailt III Daniel Manatan		Kirby		50 Mar
171a Poulton	118 Chapelhill Road, Moreton	27 Willow Close, Poulton	Apartment 2,	Second Floor	58, Men
Road, Poulton			16A Lingdale	Flat, 12,	Drive,
			Road, West	Ennerdale Bood Now	Tranmer
			Kirby	Road, New	
FO Now	120 Chanalhill Dood Marston	20 Millow Class Deviltor	American A	Brighton	54 Mar
50 New Chaster Board	120 Chapelhill Road, Moreton	26 Willow Close, Poulton	Apartment 3,	16, Grammar	54, Men
Chester Road,			16A Lingdale	School Lane,	Drive,
New Ferry			Road, West	Newton	Tranmer
Flat 18	122 Chanalhill Boad Moraton	25 Willow Close, Poulton	Kirby Apartment 4,	18A, Frankby	Annexe,
Pelwood	122 Chapelhill Road, Moreton	25 WINDW Close, Poulton	16A Lingdale	Road,	Thurstas
Court,			Road, West	Newton	Road,
Woodchurch			Kirby	Newton	Heswall
2 Norman	1 Daybrook, Fender View	24 Willow Close, Poulton	1 Edgehill	Flat 1, Blue	3, The
Street,	Road, Moreton		Park,	Stones,	Stables,
Birkenhead	Road, Moreton		Moreton	Bridge Court,	Manor D
Dirkennead			Worcton	West Kirby	Upton
2a Norman	2 Daybrook, Fender View	23 Willow Close, Poulton	11 Edgehill	Flat 10, Blue	103B,
Street,	Road, Moreton		Park,	Stones,	Barnstor
Birkenhead	Road, Moreton		Moreton	Bridge Court,	Road,
birkennead			Woreton	West Kirby	Barnstor
181 Poulton	1 Farmfield Grove, Moreton	22 Willow Close, Poulton	12 Edgehill	Flat 11, Blue	51, Bridl
Road,			Park,	Stones,	Road,
Wallasey			Moreton	Bridge Court,	Eastham
wanasey			Morecom	West Kirby	Lastilai
Flat 1 34 King	2 Farmfield Grove, Moreton	21 Willow Close, Poulton	15 Edgehill	Flat 12, Blue	51A, Brid
Street,			Park,	Stones,	Road,
Egremont			Moreton	Bridge Court,	Eastham
Lgremont			Woreton	West Kirby	Lastilai
Flat 2 34 King	3 Farmfield Grove, Moreton	97 Liscard Road, Egremont	16 Edgehill	Flat 14, Blue	51C, Brid
Street,		57 Elseard Road, Egremont	Park,	Stones,	Road,
Egremont			Moreton	Bridge Court,	Eastham
Egremont			Worccom	West Kirby	Lusthan
Flat 3 34 King	3 Farmfield Grove, Moreton	85a St Pauls Road, Seacombe	18 Edgehill	Flat 15, Blue	51B, Brid
Street,			Park,	Stones,	Road,
Egremont			Moreton	Bridge Court,	Eastham
-8.0				West Kirby	20011011
Flat 1 Priory	4 Farmfield Grove, Moreton	85b St Pauls Road, Seacombe	2 Edgehill	Flat 16, Blue	1, Harris
View,			Park,	Stones,	Close,
Tranmere			Moreton	Bridge Court,	Eastham
				West Kirby	
Flat 2 Priory	5 Farmfield Grove, Moreton	1 Paula's Way, Poulton	21 Edgehill	Flat 17, Blue	11, Harr
View,	· · · · · · · · · · · · · · · · · · ·		Park,	Stones,	Close,
Tranmere			Moreton	Bridge Court,	Eastham
				West Kirby	
Flat 3 Priory	6 Fordhill View, Moreton	2 Paula's Way, Poulton	23 Edgehill	Flat 18, Blue	5, Harris
View,			Park,	Stones,	Close,
Tranmere			Moreton	Bridge Court,	Eastham
				West Kirby	
Flat 4 Priory	8 Fordhill View, Moreton	3 Paula's Way, Poulton	3 Edgehill	Flat 19, Blue	25, Harr
View,	-	**	Park,	Stones,	Close,
Tranmere			Moreton	Bridge Court,	Eastham
				West Kirby	
Flat 5 Priory	10 Farmfield Grove, Moreton	4 Paula's Way, Poulton	5 Edgehill	Flat 2, Blue	23, Harr
View,	·····	,,	Park,	Stones,	Close,
Tranmere			Moreton	-,	Eastham

\GLOBALEUROPE\MANCHESTER\JOBS\270000\270539-00 WIRRAL PLANNING POLICY SUPPORT\03 EMPTY HOMES\TASK 2REPORT\TASK 2 REPORT DRAFT FOR ISSUE WITH APPENDICES ISSUE DOCX

Empty Homes Task 2 Report

1emorial nere 1emorial nere xe, 67, staston all es, r Drive, ston ston ridle am Bridle am Bridle am Bridle am

rrison

, iam

am

arrison

,

am

rrison

, iam

arrison

, am

arrison

, _....

am

				Bridge Court, West Kirby	
Flat 6 Priory	11 Farmfield Grove, Moreton	5 Paula's Way, Poulton	6 Edgehill	Flat 20, Blue	40, Harrisor
View,		s r dala s tray, r calcon	Park,	Stones,	Close,
Tranmere			Moreton	Bridge Court, West Kirby	Eastham
Flat 7 Priory	12 Farmfield Grove, Moreton	6 Paula's Way, Poulton	8 Edgehill	Flat 21, Blue	14, Harrisor
View,		o radia s way, routon	Park,	Stones,	Close,
Tranmere			Moreton	Bridge Court,	Eastham
maninere			Worcton	West Kirby	Lastnam
Flat 8 Priory	2 Fordhill View, Moreton	7 Paula's Way, Poulton	10 Edgehill	Flat 22, Blue	16, Harrisor
View,	2 Fordinin view, woreton	7 Faula S Way, Foulton	Park,	Stones,	Close,
Tranmere			Moreton	Bridge Court,	Eastham
Hannele			Moreton	West Kirby	Lastilaili
Wiching Cata	4 Fordhill View, Moreton	8 Paula's Way, Poulton	14 Edgobill	Flat 23, Blue	18, Harrisor
Wishing Gate	4 Forumin view, woreton	o Paula S Way, Poulton	14 Edgehill Park,	-	Close,
Mount Road ,				Stones,	
Higher			Moreton	Bridge Court,	Eastham
Bebington	7 Formfield Crove Moraton	0 Paula's May Paulton	17 Edgobill	West Kirby	12 Horricor
Heatherstones	7 Farmfield Grove, Moreton	9 Paula's Way, Poulton	17 Edgehill	Flat 24, Blue	12, Harrisor
92 Oldfield			Park,	Stones,	Close,
Road, Heswall			Moreton	Bridge Court,	Eastham
	0 Formfield Crows Monster	10 Devilate Mary Devilter		West Kirby	0 Harrison
Flat 1 4	8 Farmfield Grove, Moreton	10 Paula's Way, Poulton	19 Edgehill	Flat 25, Blue	8, Harrison
Dudley Road,			Park,	Stones,	Close,
New Brighton			Moreton	Bridge Court,	Eastham
Flat 2 4	0 Formfield Crove Moraton	11 Doulo's Way Doulton	20 Edgebill	West Kirby	6 Harrison
Dudley Road,	9 Farmfield Grove, Moreton	11 Paula's Way, Poulton	20 Edgehill	Flat 26, Blue	6, Harrison
			Park,	Stones, Bridge Court	Close, Eastham
New Brighton			Moreton	Bridge Court,	EdStildill
Flat 2.4	1022 Prighton Street	12 Doulo's Way Doulton	22 Edgobill	West Kirby	4 Harrison
Flat 3 4	192a Brighton Street, Seacombe	12 Paula's Way, Poulton	22 Edgehill Park,	Flat 27, Blue	4, Harrison
Dudley Road,	Seacombe			Stones, Bridge Court	Close, Eastham
New Brighton			Moreton	Bridge Court, West Kirby	EdStildill
Flat 4 4	192b Brighton Street,	39 Rostherne Avenue, Poulton	4 Edgehill	Flat 28, Blue	2, Harrison
Dudley Road,	Seacombe	39 Nostherne Avenue, Poulton	Park,	Stones,	Close,
New Brighton	Seacompe		Moreton	Bridge Court,	Eastham
New Digition			Moreton	West Kirby	Lastilain
Flat 5 4	14 Enerby Close, Beechwood	37 Rostherne Avenue, Poulton	7 Edgehill	Flat 29, Blue	28, Harrisor
Dudley Road,		57 Nostherine Avenue, Fourton	Park,	Stones,	Close,
New Brighton			Moreton	Bridge Court,	Eastham
New Digition			Worcton	West Kirby	Lastham
Flat 1 5	15 Enerby Close, Beechwood	35 Rostherne Avenue, Poulton	9 Edgehill	Flat 3, Blue	36, Harrisor
Stanley Road,		ss hostilenie / wende, i outon	Park,	Stones,	Close,
New Ferry			Moreton	Bridge Court,	Eastham
,				West Kirby	200110111
Flat 2 5	16 Enerby Close, Beechwood	33 Rostherne Avenue, Poulton	504 Leasowe	Flat 30, Blue	26, Harrisor
Stanley Road,			Road,	Stones,	Close,
New Ferry			Leasowe	Bridge Court,	Eastham
,			2000000	West Kirby	200110111
Flat 3 5	17 Enerby Close, Beechwood	31 Rostherne Avenue, Poulton	11 Urmson	Flat 31, Blue	37, Harrisor
Stanley Road,			Road, Liscard	Stones,	Close,
New Ferry			,	Bridge Court,	Eastham
				West Kirby	
Flat 4 5	16 Fifth Avenue, Beechwood	29 Rostherne Avenue, Poulton	15 Urmson	Flat 32, Blue	9, Harrison
Stanley Road,	,	•	Road, Liscard	Stones,	Close,
New Ferry				Bridge Court,	Eastham
				West Kirby	

\GLOBALEUROPE\MANCHESTER\JOBS\270000\270539-00 WIRRAL PLANNING POLICY SUPPORT\03 EMPTY HOMES\TASK 2REPORT\TASK 2 REPORT DRAFT FOR ISSUE WITH APPENDICES ISSUE DOCX

Empty Homes Task 2 Report

Harrison

Harrison

Harrison

Harrison

Harrison

Harrison

Harrison

Harrison

Harrison

Page B29

Flat 5 5 Stanley Road, New Ferry	18 Fifth Avenue, Beechwood	19 Love Lane, Poulton	17 Urmson Road, Liscard	Flat 33, Blue Stones, Bridge Court,	21, Hai Close, Eastha
Flat 6 5	20 Fifth Avenue, Beechwood	17 Love Lane, Poulton	19 Urmson	West Kirby Flat 34, Blue	10, Hai
	20 Filth Avenue, Beechwood	17 Love Lane, Poulton		•	
Stanley Road,			Road, Liscard	Stones,	Close,
New Ferry				Bridge Court,	Eastha
42 Sea Road,	22 Fifth Avenue, Beechwood	15 Love Long Doulton	21 Urmson	West Kirby	1 Due
,	22 Filli Avenue, Beechwood	15 Love Lane, Poulton		Flat 35, Blue	1, Dun
Wallasey			Road, Liscard	Stones,	Walk, V
				Bridge Court, West Kirby	Road S Bidstor
173a Old	24 Fifth Avenue, Beechwood	37 Alderley Road, Poulton	23 Urmson	Flat 36, Blue	2, Dun
Chester Road		37 Aldeney Road, Fourton	Road, Liscard	Stones,	Walk, V
Rock Ferry			Road, Liscard	Bridge Court,	Road S
ROCK FEITY				West Kirby	Bidsto
Flat 1 494 Old	11 Walker Street, Hoylake	35 Alderley Road, Poulton	25 Urmson	Flat 37, Blue	3, Dun
Chester Road		SS Alderley Road, Fourton	Road, Liscard	Stones,	Walk, V
Rock Ferry			Rudu, Liscalu	Bridge Court,	Road S
ROCK FEITY				_	Bidsto
Flat 2 494 Old	11A Walker Street, Hoylake	22 Alderlay Road, Roulton	27 Urmson	West Kirby	128, W
Chester Road		33 Alderley Road, Poulton	Road, Liscard	Flat 38, Blue Stones,	
			Rudu, Liscalu		Road,
Rock Ferry				Bridge Court, West Kirby	
Flat 3 494 Old	12 Walker Street Houleke	21 Alderlay Road, Roulton	3 Urmson	Flat 39, Blue	Aparta
Chester Road		31 Alderley Road, Poulton	Road, Liscard		Apartn
			NUdu, Listalu	Stones, Bridge Court	2, Sylv
Rock Ferry				Bridge Court, West Kirby	191 Sp Road,
				West Kirby	Bromb
Flat 4 494 Old	41 Union Street, Seacombe	29 Alderley Road, Poulton	5 Urmson	Flat 4, Blue	Apartn
Chester Road	-	29 Alderley Road, Poulton	Road, Liscard	Stones,	3, Sylva
Rock Ferry			Road, Liscard	Bridge Court,	191 Sp
ROCK FEITY				West Kirby	Road,
				west kirby	Bromb
2 Orrysdale	41A Union Street, Seacombe	27 Alderley Road, Poulton	7 Urmson	Flat 40, Blue	Apartn
Road, West		27 Aldeney Road, Fourton	Road, Liscard	Stones,	Sylvan
Kirby			Nodu, Liscalu	Bridge Court,	191 Sp
Kirby				West Kirby	Road,
				West Kirby	Bromb
125 Poulton	41B Union Street, Seacombe	25 Alderley Road, Poulton	9 Urmson	Flat 41, Blue	Apartn
Road, Poultor		25 Machey Road, Fourton	Road, Liscard	Stones,	4, Sylv
noud, i ounoi			Road, Liscara	Bridge Court,	191 Sp
				West Kirby	Road,
				west kindy	Bromb
51 Lymington	41C Union Street, Seacombe	23 Alderley Road, Poulton	60 King	Flat 42, Blue	Apartn
Road, Liscard		207.000.07.0000,1.0000	Street,	Stones,	5, Sylva
			Egremont	Bridge Court,	191 Sp
			-0	West Kirby	Road,
					Bromb
53 Lymington	43 Union Street, Seacombe	21 Alderley Road, Poulton	47 Withens	Flat 43, Blue	Apartn
Road, Liscard			Lane, Liscard	Stones,	6, Sylva
				Bridge Court,	191 Sp
				West Kirby	Road,
					Bromb
42a Egremon	t 43A Union Street, Seacombe	19 Alderley Road, Poulton	49 Withens	Flat 44, Blue	Apartn
Promenade,		,,	Lane, Liscard	Stones,	7, Sylva
Wallasey			,	Bridge Court,	191 Sp
				West Kirby	_0 _ 0p

VIGLOBALEUROPEMANCHESTERJOBS/270000/270539-00 WIRRAL PLANNING POLICY SUPPORTIO3 EMPTY HOMES/TASK 2 REPORT/TASK 2 REPORT DRAFT FOR ISSUE WITH APPENDICES ISSUE DOCX

Empty Homes Task 2 Report

Harrison e, ham Harrison e, ham unard k, Vyner d South, ton unard k, Vyner d South, ton unard k, Vyner d South, ton , Wallasey d, Liscard artments ylvandale, Spital d, mborough rtments ylvandale, Spital d, mborough artment 1, andale, Spital d, mborough rtments ylvandale, Spital d, mborough rtments ylvandale, Spital d, mborough artments ylvandale, Spital d, mborough artments ylvandale, Spital

					Road, Brombor
116a	43B Union Street, Seacombe	17 Alderley Road, Poulton	6 Cunard	Flat 45, Blue	Apartme
Claughton		if flachcy houd, i buildin	Avenue,	Stones,	8, Sylvan
Road,			Egremont	Bridge Court,	191 Spita
Birkenhead			-Bi chione	West Kirby	Road,
Birkennedd				West Kirby	Brombor
116b	294 Telegraph Road, Heswall	15 Alderley Road, Poulton	8 Cunard	Flat 46, Blue	Apartme
Claughton	294 Telegraph Noad, Heswall	15 Aldeney Road, Poulton	Avenue,	Stones,	9, Sylvan
Road,			Egremont	Bridge Court,	191 Spita
Birkenhead			Egremont	_	Road,
Birkeinieau				West Kirby	
100 Малал	134A Whetstone Lane.	200 New Hey Deed	32a Bermuda	Flat 47 Dive	Brombor
100 Manor	,	360 New Hey Road,		Flat 47, Blue	Apartme
Road, Liscard	Birkenhead	Woodchurch	Road,	Stones,	10,
			Moreton	Bridge Court,	Sylvanda
				West Kirby	191 Spita
					Road,
					Brombor
12 New Ferry	134b Whetstone Lane,	362 New Hey Road,	3 Bradman	Flat 48, Blue	Apartme
Road, New	Birkenhead	Woodchurch	Road,	Stones,	11,
Ferry			Moreton	Bridge Court,	Sylvanda
				West Kirby	191 Spita
					Road,
					Bromboi
1 Coach	134C Whetstone Lane,	364 New Hey Road,	32 Bermuda	Flat 5, Blue	Apartme
House,	Birkenhead	Woodchurch	Road,	Stones,	12,
Birkenhead			Moreton	Bridge Court,	Sylvanda
				West Kirby	191 Spita
					Road,
					Bromboi
2 Coach	134D Whetstone Lane,	366 New Hey Road,	Flat 1 Victoria	Flat 6, Blue	Springba
House,	Birkenhead	Woodchurch	View, 62	Stones,	Frankby
Birkenhead			Victoria	Bridge Court,	Stiles,
2			Road, New	West Kirby	Frankby
			Brighton		
11	108 Bell Road, Seacombe	6 Bridge Meadow Road,	Flat 10	Flat 7, Blue	26, Birch
Woodchurch		Woodchurch	Victoria View,	Stones,	Road,
Road, Oxton		Webdendien	62 Victoria	Bridge Court,	Bebingto
Noud, Oxton			Road, New	West Kirby	Debingte
			Brighton	west kinsy	
4 Egerton	10 College Way, Eastham	8 Bridge Meadow Road,	Flat 11	Flat 8, Blue	29, Gram
Road, New	10 college way, Lastham	Woodchurch	Victoria View,	Stones,	School La
		woodendien	62 Victoria		
Ferry			Road, New	Bridge Court,	Newton
				West Kirby	
As Essentian	12 College Mary Frietham	40 Duidea Maadam Daad	Brighton		0.0
4a Egerton	12 College Way, Eastham	10 Bridge Meadow Road,	Flat 12	Flat 9, Blue	9, Grenv
Road, New		Woodchurch	Victoria View,	Stones,	Way,
Ferry			62 Victoria	Bridge Court,	Tranmer
			Road, New	West Kirby	
a= a · ·			Brighton		
25a Seabank	4 College Way, Eastham	12 Bridge Meadow Road,	Flat 13	Flat49, Blue	11, Gren
Road, New		Woodchurch	Victoria View,	Stones,	Way,
Brighton			62 Victoria	Bridge Court,	Tranmer
			Road, New	West Kirby	
			Brighton		
25b Seabank	6 College Way, Eastham	14 Bridge Meadow Road,	Flat 14	Glendale	15, Gren
Road, New		Woodchurch	Victoria View,	Manor, 47,	Way,
Brighton			62 Victoria		Tranmer

VIGLOBALEUROPEMANCHESTERJOBS/270000/270539-00 WIRRAL PLANNING POLICY SUPPORTIO3 EMPTY HOMES/TASK 2 REPORT/TASK 2 REPORT DRAFT FOR ISSUE WITH APPENDICES ISSUE DOCX

Empty Homes Task 2 Report

Road, omborough artments Sylvandale, L Spital ad, mborough artments Sylvandale, . L Spital ad, omborough artments vandale, L Spital ad, mborough artments vandale, L Spital ad, omborough artments vandale, L Spital ad, omborough ringbank, nkby es, nkby Birch ad, bington Grammar nool Lane, wton Grenville ay, inmere Grenville ay, nmere

Grenville

nmere

			Road, New Brighton	Croft Drive East, Caldy	
39 Magazine	8 College Way, Eastham	16 Bridge Meadow Road,	Flat 15	East, caldy	17, Grer
Road,	o concec way, Lastnam	Woodchurch	Victoria View,		Way,
Bromborough		woodenaren	62 Victoria		Tranmei
Bromborougn			Road, New		Hanner
			-		
	10 The Old Man or Manage	11 Dridge Mandaux Deed	Brighton		10
30 Magazine	10 The Old Manor Mersey	11 Bridge Meadow Road, Woodchurch	Flat 16		19, Grer
Road,	Lane South, Rock Ferry	woodchurch	Victoria View,		Way,
Bromborough			62 Victoria		Tranme
			Road, New		
	11 The Old Man or Manage	O Dridge Maadeur Deed	Brighton		21 Creat
40 Magazine	11 The Old Manor Mersey	9 Bridge Meadow Road,	Flat 17		21, Grer
Road,	Lane South, Rock Ferry	Woodchurch	Victoria View,		Way,
Bromborough			62 Victoria		Tranme
			Road, New		
			Brighton		
41 Magazine	12 The Old Manor Mersey	7 Bridge Meadow Road,	Flat 18		23, Grer
Road,	Lane South, Rock Ferry	Woodchurch	Victoria View,		Way,
Bromborough			62 Victoria		Tranme
			Road, New		
			Brighton		
81 Magazine	8 The Old Manor Mersey Lane	5 Bridge Meadow Road,	Flat 19		60A, Fer
Road,	South, Rock Ferry	Woodchurch	Victoria View,		View Ro
Bromborough			62 Victoria		Moretor
			Road, New		
			Brighton		
82 Magazine	9 The Old Manor Mersey Lane	3 Bridge Meadow Road,	Flat 2 Victoria		60B, Fer
Road,	South, Rock Ferry	Woodchurch	View, 62		View Ro
Bromborough			Victoria		Moretor
-			Road, New		
			Brighton		
83 Magazine	327 Hoylake Road, Moreton	1 Bridge Meadow Road,	Flat 20		60C, Fer
Road,	, ,	Woodchurch	Victoria View,		View Ro
Bromborough			62 Victoria		Moretor
			Road, New		
			Brighton		
84 Magazine	47A Milner Road, Heswall	38 Bridge Meadow Road,	Flat 21		60D, Fer
Road,		Woodchurch	Victoria View,		View Ro
Bromborough			62 Victoria		Moretor
Bromborough			Road, New		moreco
			Brighton		
42 Magazine	47B Milner Road, Heswall	40 Bridge Meadow Road,	Flat 22		296,
Road,	47 D Winner Road, Heswan	Woodchurch	Victoria View,		Telegrap
Bromborough		woodenaren	62 Victoria		Road,
Biombolough			Road, New		Heswall
			Brighton		TIESWall
Flat 1 Edmund	774a Borough Road, Rock	42 Bridge Meadow Road,	Flat 23		Kelsvill,
	-	Woodchurch			
Court,	Ferry	woodchurch	Victoria View, 62 Victoria		Dunster
Bromborough					Grove,
			Road, New		Gayton
	20 Out		Brighton		10.0
Flat 10	28 Quarry Road East, Heswall	2 Sunflower Close,	Flat 24		1C, Corn
Edmund		Woodchurch	Victoria View,		House,
Court,			62 Victoria		Darmon
Bromborough			Road, New		Green, V
			Brighton		Kirby

\GLOBALEUROPE\MANCHESTER\JOBS\270000\270539-00 WIRRAL PLANNING POLICY SUPPORT\03 EMPTY HOMES\TASK 2REPORT\TASK 2 REPORT DRAFT FOR ISSUE WITH APPENDICES ISSUE DOCX

Empty Homes Task 2 Report

irenville nere renville nere renville nere renville nere Fender Road, ton Fender Road, ton Fender Road, ton Fender Road, ton raph all ill, 1A, ter e, on orner e, onds n, West

Flat 11 Edmund	46A Glover Street, Birkenhead	4 Sunflower Close, Woodchurch	Flat 25 Victoria View,	21, Dee V Road,
Court,			62 Victoria	Heswall
Bromborough			Road, New	i contai
Bronnborough			Brighton	
Flat 12	46B Glover Street, Birkenhead	6 Sunflower Close,	Flat 26	23, Dee V
Edmund		Woodchurch	Victoria View,	Road,
Court,			62 Victoria	Heswall
Bromborough			Road, New	i contai
Bronnborough			Brighton	
Flat 13	7a Lingdale Court Lingdale	8 Sunflower Close,	Flat 27	25, Dee V
Edmund	Road, West Kirby	Woodchurch	Victoria View,	Road,
Court,	Road, West Kindy		62 Victoria	Heswall
Bromborough			Road, New	i contai
Bronnborough			Brighton	
Flat 14	7b Lingdale Court Lingdale	10 Sunflower Close,	Flat 28	7, Gramm
Edmund	Road, West Kirby	Woodchurch	Victoria View,	School La
Court,			62 Victoria	Newton
Bromborough			Road, New	
			Brighton	
Flat 15	Studio Flat 1	368 New Hey Road,	Flat 29	73, Churc
Edmund	1 Demesne	Woodchurch	Victoria View,	Road,
Court,	Street,		62 Victoria	Tranmere
Bromborough	Seacombe		Road, New	
			Brighton	
Flat 16	Studio Flat 10 1 Demesne	370 New Hey Road,	Flat 3 Victoria	71, Churc
Edmund	Street, Seacombe	Woodchurch	View, 62	Road,
Court,			Victoria	Tranmere
Bromborough			Road, New	
Ũ			Brighton	
Flat 2 Edmund	Studio Flat 2 1 Demesne	372 New Hey Road,	Flat 30	69, Churc
Court,	Street, Seacombe	Woodchurch	Victoria View,	Road,
Bromborough			62 Victoria	Tranmere
-			Road, New	
			Brighton	
Flat 3 Edmund	Studio Flat 3	48 Bridge Meadow Road,	Flat 31	67, Churc
Court,	1 Demesne	Woodchurch	Victoria View,	Road,
Bromborough	Street,		62 Victoria	Tranmere
	Seacombe		Road, New	
			Brighton	
Flat 4 Edmund	Studio Flat 4	46 Bridge Meadow Road,	Flat 32	65, Churc
Court,	1 Demesne	Woodchurch	Victoria View,	Road,
Bromborough	Street,		62 Victoria	Tranmere
	Seacombe		Road, New	
			Brighton	
Flat 5 Edmund	Studio Flat 5	44 Bridge Meadow Road,	Flat 33	63, Churc
Court,	1 Demesne	Woodchurch	Victoria View,	Road,
Bromborough	Street,		62 Victoria	Tranmere
	Seacombe		Road, New	
			Brighton	
Flat 6 Edmund	Studio Flat 6	50 Bridge Meadow Road,	Flat 34	61, Churc
Court,	1 Demesne	Woodchurch	Victoria View,	Road,
Bromborough	Street,		62 Victoria	Tranmere
	Seacombe		Road, New	
			Brighton	
Flat 7 Edmund	Studio Flat 7	52 Bridge Meadow Road,	Flat 35	59, Churc
Court,	1 Demesne	Woodchurch	Victoria View,	Road, Tranmere

\GLOBALEUROPE\MANCHESTER\JOBS\270000\270539-00 WIRRAL PLANNING POLICY SUPPORT\03 EMPTY HOMES\TASK 2REPORT\TASK 2 REPORT DRAFT FOR ISSUE WITH APPENDICES ISSUE DOCX

Empty Homes Task 2 Report

e View all View all e View all mmar Lane, on urch ere urch ere urch ere urch ere

nurch

iere

hurch ,

nere

nurch

nere

nurch

nere

	Street, Seacombe		Road, New Brighton	
Flat 8 Edmund	Studio Flat 8	54 Bridge Meadow Road,	Flat 36	9, Lighti
Court,	1 Demesne	Woodchurch	Victoria View,	Road,
Bromborough	Street,		62 Victoria	Tranme
Diomborougn	Seacombe		Road, New	Hunne
	Sedeombe		Brighton	
Flat 9 Edmund	Studio Flat 9	56 Bridge Meadow Road,	Flat 37	7 light
		Woodchurch		7, Lightl
Court,	1 Demesne	woodchurch	Victoria View,	Road,
Bromborough	Street,		62 Victoria	Tranme
	Seacombe		Road, New	
			Brighton	
73 Magazine	11a Meadway, Upton	58 Bridge Meadow Road,	Flat 38	5, Lightl
Road,		Woodchurch	Victoria View,	Road,
Bromborough			62 Victoria	Tranme
			Road, New	
			Brighton	
74 Magazine	2a Atherton Street, New	60 Bridge Meadow Road,	Flat 39	2, Seym
Road,	Brighton	Woodchurch	Victoria View,	Street,
Bromborough			62 Victoria	Tranme
C			Road, New	
			Brighton	
75 Magazine	2b Atherton Street, New	64 Bridge Meadow Road,	Flat 4 Victoria	4, Seym
Road,	Brighton	Woodchurch	View, 62	Street,
Bromborough	bhbhton	Woodellaren	Victoria	Tranme
Diomborougn			Road, New	Trainite
	2. Atherter Street New	CC Dridge Meedow Deed	Brighton	C. Course
76 Magazine	2c Atherton Street, New	66 Bridge Meadow Road,	Flat 40	6, Seym
Road,	Brighton	Woodchurch	Victoria View,	Street,
Bromborough			62 Victoria	Tranme
			Road, New	
			Brighton	
77 Magazine	Flat 1 124b Craven Street,	68 Bridge Meadow Road,	Flat 41	8, Seym
Road,	Birkenhead	Woodchurch	Victoria View,	Street,
Bromborough			62 Victoria	Tranme
			Road, New	
			Brighton	
78 Magazine	Flat 2 124b Craven Street,	70 Bridge Meadow Road,	Flat 5 Victoria	34, Chu
Road,	Birkenhead	Woodchurch	View, 62	Road,
Bromborough			Victoria	Tranme
C			Road, New	
			Brighton	
79 Magazine	268b Claughton Road,	72 Bridge Meadow Road,	Flat 6 Victoria	36, Chu
Road,	Birkenhead	Woodchurch	View, 62	Road,
Bromborough	binkerinead	Woodellaren	Victoria	Tranme
Bromborough			Road, New	Trainite
			Brighton	
	154 Crever Chreat Dirkerhand	74 Dridge Maadeur Deed	-	2 1:-64
80 Magazine	154 Craven Street, Birkenhead	74 Bridge Meadow Road,	Flat 7 Victoria	2, Lightl
Road,		Woodchurch	View, 62	Road,
			Victoria	Tranme
Bromborough			Road, New	
Bromborough			Drighton	
-			Brighton	
Bromborough 85 Magazine	45 School Lane, Birkenhead	Flat 10, 55 Bridge Meadow	Flat 8 Victoria	4, Lightl
85 Magazine Road,	45 School Lane, Birkenhead	Flat 10, 55 Bridge Meadow Road, Woodchurch	-	4, Lightl Road,
85 Magazine	45 School Lane, Birkenhead	-	Flat 8 Victoria	
85 Magazine Road,	45 School Lane, Birkenhead	-	Flat 8 Victoria View, 62	Road,

\GLOBALEUROPE\MANCHESTER\JOBS\270000\270539-00 WIRRAL PLANNING POLICY SUPPORT\03 EMPTY HOMES\TASK 2REPORT\TASK 2 REPORT DRAFT FOR ISSUE WITH APPENDICES ISSUE DOCX

Empty Homes Task 2 Report

ghtbound

mere

htbound

, mere

htbound

, mere

ymour et, mere

ymour et, mere

ymour et,

mere

ymour et, mere

hurch

, mere

hurch

, mere

htbound

, mere

nere

htbound

, mere

58 Magazine	72A Park Road South,	Flat 11, 55 Bridge Meadow	Flat 9 Victoria	6, Lightt
Road,	Birkenhead	Road, Woodchurch	View, 62	Road,
Bromborough			Victoria	Tranme
			Road, New	
			Brighton	
56 Magazine	19 The Hawthornes, Rock	Flat 12, 55 Bridge Meadow	Flat 9, 69	3, Lightk
Road,	Ferry	Road, Woodchurch	Albion Street,	Road,
Bromborough	·		New Brighton	Tranme
57 Magazine	20 The Hawthornes, Rock	Flat 14, 55 Bridge Meadow	2A Magazine	1, Lightk
Road,	Ferry	Road, Woodchurch	Avenue, New	Road,
Bromborough			Brighton	Tranme
87 Magazine	21 The Hawthornes, Rock	Flat 15, 55 Bridge Meadow	124 Victoria	20,
Road,	Ferry	Road, Woodchurch	Road, New	Thomps
Bromborough			Brighton	Street,
				Tranme
89 Magazine	22 The Hawthornes, Rock	Flat 16, 55 Bridge Meadow	Flat 1, 86A	18,
Road,	Ferry	Road, Woodchurch	Penkett	Thomps
Bromborough			Road, New	Street,
			Brighton	Tranme
90 Magazine	23 The Hawthornes, Rock	Flat 17, 55 Bridge Meadow	Flat 2, 86A	16,
Road,	Ferry	Road, Woodchurch	Penkett	Thomps
Bromborough			Road, New	Street,
			Brighton	Tranme
88 Magazine	24 The Hawthornes, Rock	Flat 18, 55 Bridge Meadow	Flat 3, 86A	4, Raver
Road,	Ferry	Road, Woodchurch	Penkett	Close,
Bromborough			Road, New	Tranme
			Brighton	
86 Magazine	25 The Hawthornes, Rock	Flat 19, 55 Bridge Meadow	Flat 4, 86A	3, Raver
Road,	Ferry	Road, Woodchurch	Penkett	Close,
Bromborough			Road, New	Tranme
			Brighton	
53 Magazine	26 The Hawthornes, Rock	Flat 1, 55 Bridge Meadow	2a Zig Zag	2, Raver
Road,	Ferry	Road, Woodchurch	Road, New	Close,
Bromborough			Brighton	Tranme
54 Magazine	27 The Hawthornes, Rock	Flat 2, 55 Bridge Meadow	3 South	1, Raver
Road,	Ferry	Road, Woodchurch	Villas, New	Close,
Bromborough			Brighton	Tranme
55 Magazine	28 The Hawthornes, Rock	Flat 3, 55 Bridge Meadow	3A South	56, Chu
Road,	Ferry	Road, Woodchurch	Villas, New	Road,
Bromborough			Brighton	Tranme
44 Burden	571 New Chester Road, Rock	Flat 4, 55 Bridge Meadow	22a Dalton	2A, Harl
Road,	Ferry	Road, Woodchurch	Road, New	Road,
Moreton 76 Deulter	F72 New Chester Deed, Deek	Flat F. FF. Dridge Mandau	Brighton 22b Datas	Tranmer
76 Poulton	573 New Chester Road, Rock	Flat 5, 55 Bridge Meadow	22b Dalton	2B, Harl
Road,	Ferry	Road, Woodchurch	Road, New	Road,
Wallasey	F7F Now Chaster Bood, Book	Flat C. F.F. Bridge Meadow	Brighton	Tranme 7. Harla
61 Rankin	575 New Chester Road, Rock	Flat 6, 55 Bridge Meadow Road, Woodchurch	Flat 1, Rococo	7, Harlan Bood
Street, Wallasey	Ferry			Road,
wallasey			Square,	Tranme
			Virginia Road,	
63 Rankin	577 New Chester Road, Rock	Flat 7, 55 Bridge Meadow	New Brighton Flat 10,	1A, Harl
		Road, Woodchurch	Rococo	
Street, Wallasey	Ferry		Square,	Road, Tranme
vvaliasty			Square, Virginia Road,	manme
			-	
			New Brighton	

| ISSUE | 9 JANUARY 2020

Empty Homes Task 2 Report

ghtbound d, mere ghtbound d, mere ghtbound d, mere mpson et, mere mpson et, mere mpson et, mere avenshaw e, mere avenshaw mere avenshaw e, mere avenshaw e, mere Church d, mere Harland d, mere Harland d, mere arland

d, Imere

Harland

mere

Flat 1 62 King	579 New Chester Road, Rock	Flat 8, 55 Bridge Meadow	Flat 11,	1, Harla
Street,	Ferry	Road, Woodchurch	Rococo	Road,
Wallasey			Square,	Tranme
			Virginia Road,	
			New Brighton	
Flat 2 62 King	581 New Chester Road, Rock	Flat 9, 55 Bridge Meadow	Flat 12,	5A, Harl
Street,	Ferry	Road, Woodchurch	Rococo	Road,
Wallasey			Square,	Tranme
			Virginia Road,	
			New Brighton	
Flat 3 62 King	583 New Chester Road, Rock	5 Sunflower Close,	Flat 14,	5, Harla
Street,	Ferry	Woodchurch	Rococo	Road,
Wallasey			Square,	Tranme
			Virginia Road,	
			New Brighton	
350	30 Seymour Street, Tranmere	3 Sunflower Close,	Flat 15,	22,
Telegraph		Woodchurch	Rococo	Thomps
Road, Heswall			Square,	Street,
			Virginia Road,	Tranme
			New Brighton	
29 Sparks	32 Seymour Street, Tranmere	1 Sunflower Close,	Flat 16,	24,
Croft,		Woodchurch	Rococo	Thomps
Bromborough			Square,	Street,
			Virginia Road,	Tranme
			New Brighton	
31 Sparks	34 Seymour Street, Tranmere	374 New Hey Road,	Flat 17,	3A, Harl
Croft,		Woodchurch	Rococo	Road,
Bromborough			Square,	Tranme
			Virginia Road,	
			New Brighton	
33 Sparks	21A Springwood Way,	376 New Hey Road,	Flat 18,	3, Harla
Croft,	Bromborough	Woodchurch	Rococo	Road,
Bromborough			Square,	Tranme
			Virginia Road,	
	C2 December Street News		New Brighton	2.15.4
12 Sparks	62 Prescot Street, New	378 New Hey Road,	Flat 19,	3, Livers
Croft,	Brighton	Woodchurch	Rococo	Road,
Bromborough			Square,	Tranme
			Virginia Road,	
19 Coortes	CA Proceet Street New	76 Pridge Meedow Deed	New Brighton	46. Chu
18 Sparks Croft,	64 Prescot Street, New	76 Bridge Meadow Road, Woodchurch	Flat 2, Rococo	46, Chu Boad
Bromborough	Brighton	woodchurch		Road, Tranme
Bromborougn			Square, Virginia Road,	Tanine
			New Brighton	
20 Sparks	66 Prescot Street, New	78 Bridge Meadow Road,	Flat 20,	48, Chu
Croft,	Brighton	Woodchurch	Rococo	Road,
Bromborough	Digiton	Woodendien	Square,	Tranme
bromborougn			Virginia Road,	Hanne
			New Brighton	
37 Sparks	1A Lyndhurst Road, Wallasey	75 Bridge Meadow Road,	Flat 21,	50, Chu
Croft,	IA Lynanaist Noad, Wanascy	Woodchurch	Rococo	Road,
Bromborough		Woodentaren	Square,	Tranme
bromborougn			Virginia Road,	Hanne
			New Brighton	
83 Sparks	1B Lyndhurst Road, Wallasey	73 Bridge Meadow Road,	Flat 22,	52, Chu
Croft,	ib Lynanaist Roda, Wanasey	Woodchurch	Rococo	Road,
Bromborough			Square,	Tranme
Distingeroupit				Tanne

\GLOBALEUROPE\MANCHESTER\JOBS\270000\270539-00 WIRRAL PLANNING POLICY SUPPORT\03 EMPTY HOMES\TASK 2REPORT\TASK 2 REPORT DRAFT FOR ISSUE WITH APPENDICES ISSUE DOCX

Empty Homes Task 2 Report

rland

, mere

arland

, nere

rland

nere

npson et, mere

npson et, mere

larland

, mere

rland

nere

ersidge

, mere

hurch

nere

hurch

.

nere

hurch

mere

hurch

, nere

			Virginia Road,	
20 Crearlys	2744 Douber Dood Cooperate	71 Dridge Maadew Deed	New Brighton	C. There
39 Sparks	374A Poulton Road, Seacombe	71 Bridge Meadow Road,	Flat 23,	6, Thom
Croft,		Woodchurch	Rococo	Street,
Bromborough			Square,	Tranme
			Virginia Road,	
			New Brighton	
15 Sparks	87A Eleanor Road, Bidston	69 Bridge Meadow Road,	Flat 24,	8, Thom
Croft,		Woodchurch	Rococo	Street,
Bromborough			Square,	Tranme
-			Virginia Road,	
			New Brighton	
22 Sparks	Foxmere Cottage Chester	67 Bridge Meadow Road,	Flat 25,	12,
Croft,	Road, Gayton	Woodchurch	Rococo	Thomps
	Rodu, Guyton	Woodentaren		
Bromborough			Square,	Street,
			Virginia Road,	Tranme
			New Brighton	
41 Sparks	Pine Ridge House Holmwood	32 Bridge Meadow Road,	Flat 3,	14,
Croft,	Drive, Thingwall	Woodchurch	Rococo	Thomps
Bromborough			Square,	Street,
-			Virginia Road,	Tranme
			New Brighton	
35 Sparks	4A Woodland Road, Upton	65 Bridge Meadow Road,	Flat 4,	6, Rave
Croft,		Woodchurch	Rococo	Close,
		woodenaren		
Bromborough			Square,	Tranme
			Virginia Road,	
			New Brighton	
24 Sparks	7a Lingdale Court Mere Farm	63 Bridge Meadow Road,	Flat 5,	9, Rave
Croft,	Road, Oxton	Woodchurch	Rococo	Close,
Bromborough			Square,	Tranme
			Virginia Road,	
			New Brighton	
43 Sparks	12 Egerton Park, Rock Ferry	61 Bridge Meadow Road,	Flat 6,	5, Rave
Croft,		Woodchurch	Rococo	Close,
Bromborough		Woodenaren	Square,	Tranme
bioinboiougn				Trainite
			Virginia Road,	
			New Brighton	
45 Sparks	Flat 1 251 Price Street,	59 Bridge Meadow Road,	Flat 7,	7, Rave
Croft,	Birkenhead	Woodchurch	Rococo	Close,
Bromborough			Square,	Tranme
			Virginia Road,	
			New Brighton	
47 Sparks	Flat 10 251 Price Street,	57 Bridge Meadow Road,	Flat 8,	8, Rave
Croft,	Birkenhead	Woodchurch	Rococo	Close,
Bromborough	Sinternedu	Woodenaren	Square,	Tranme
Bromborougn			Virginia Road,	Hanne
			New Brighton	
55 Sparks	Flat 11 251 Price Street,	53 Bridge Meadow Road,	Flat 9,	10,
Croft,	Birkenhead	Woodchurch	Rococo	Ravensk
Bromborough			Square,	Close,
			Virginia Road,	Tranme
			New Brighton	
51 Sparks	Flat 12 251 Price Street,	51 Bridge Meadow Road,	Flat 1, 69	11,
Croft,	Birkenhead	Woodchurch	Albion Street,	Ravensl
Bromborough	2		New Brighton	Close,
S. SINSOI OUGII				Tranme
				iranme

| ISSUE | 9 JANUARY 2020

Empty Homes Task 2 Report

ompson et, mere

ompson et, mere

npson et, mere

npson et, mere

venshaw

mere

venshaw

mere

venshaw

mere

venshaw

e, mere

lere

venshaw

e, mere

nshaw

e, mere

nshaw

Tranmere

57 Sparks Croft, Bromborough	Flat 14 251 Price Street, Birkenhead	49 Bridge Meadow Road, Woodchurch	Flat 10, 69 Albion Street, New Brighton
53 Sparks Croft, Bromborough	Flat 15 251 Price Street, Birkenhead	47 Bridge Meadow Road, Woodchurch	Flat 11, 69 Albion Street, New Brighton
49 Sparks Croft, Bromborough	Flat 2 251 Price Street, Birkenhead	45 Bridge Meadow Road, Woodchurch	Flat 12, 69 Albion Street, New Brighton
79 Sparks Croft, Bromborough	Flat 3 251 Price Street, Birkenhead	43 Bridge Meadow Road, Woodchurch	Flat 14, 69 Albion Street, New Brighton
81 Sparks Croft, Bromborough	Flat 4 251 Price Street, Birkenhead	41 Bridge Meadow Road, Woodchurch	Flat 2, 69 Albion Street, New Brighton
61 Sparks Croft, Bromborough	Flat 5 251 Price Street, Birkenhead	39 Bridge Meadow Road, Woodchurch	Flat 3, 69 Albion Street, New Brighton
63 Sparks Croft, Bromborough 59 Sparks Croft,	Flat 6 251 Price Street, Birkenhead Flat 7 251 Price Street, Birkenhead	37 Bridge Meadow Road, Woodchurch 35 Bridge Meadow Road, Woodchurch	Flat 4, 69 Albion Street, New Brighton Flat 5, 69 Albion Street,
Bromborough 65 Sparks	Flat 8 251 Price Street,	Flat 10, 62 Bridge Meadow	New Brighton Flat 6, 69
Croft, Bromborough	Birkenhead	Road, Woodchurch	Albion Street, New Brighton
67 Sparks Croft, Bromborough	Flat 9 251 Price Street, Birkenhead	Flat 11, 62 Bridge Meadow Road, Woodchurch	Flat 7, 69 Albion Street, New Brighton
69 Sparks Croft, Bromborough	243 Price Street, Birkenhead	Flat 12, 62 Bridge Meadow Road, Woodchurch	Flat 8, 69 Albion Street, New Brighton
71 Sparks Croft, Bromborough	245 Price Street, Birkenhead	Flat 14, 62 Bridge Meadow Road, Woodchurch	Flat 1, 202 Rake Lane, Rake Lane, New Brighton
73 Sparks Croft, Bromborough	247 Price Street, Birkenhead	Flat 15, 62 Bridge Meadow Road, Woodchurch	Flat 10, 202 Rake Lane, Rake Lane, New Brighton
71 Bolton Road East, Bromborough	249 Price Street, Birkenhead	Flat 16, 62 Bridge Meadow Road, Woodchurch	Flat 11, 202 Rake Lane, Rake Lane, New Brighton

\GLOBALEUROPE\MANCHESTERUOBS\270000\270539-00 WIRRAL PLANNING POLICY SUPPORT\03 EMPTY HOMES\TASK 2REPORT\TASK 2 REPORT DRAFT FOR ISSUE WITH APPENDICES ISSUE DOCX

Empty Homes Task 2 Report

Tranmere Ravenshaw Close, Tranmere Ravenshaw Close, Tranmere Ravenshaw Close, Tranmere Ravenshaw Close, Tranmere Thompson Street, Tranmere 4, Thompson Street, Tranmere Flat 10, Capital Buildings, 10 Seaview Road, Liscard Flat 11, Capital Buildings, 10 Seaview Road, Liscard Flat 9, Capital Buildings, 10 Seaview Road, Liscard Flat 8, Capital Buildings, 10 Seaview Road, Liscard 1, Alexander Court, Rocky Lane, Heswall 2, Alexander Court, Rocky Lane, Heswall 3, Alexander Court, Rocky

12, Ravenshaw

14,

15,

16,

17,

10,

Close,

73 Bolton	22 Dudley Road, New Brighton	Flat 17, 62 Bridge Meadow	Flat 12, 202	4, Alexar
Road East,		Road, Woodchurch	Rake Lane,	Court, Ro
Bromborough			Rake Lane,	Lane, He
			New Brighton	
69 Bolton	204 Wallasey Road, Wallasey	Flat 18, 62 Bridge Meadow	Flat 14, 202	5, Alexar
Road East,		Road, Woodchurch	Rake Lane,	Court, Ro
Bromborough			Rake Lane,	Lane, He
			New Brighton	
75 Sparks	12 Vyner Croft, Claughton	Flat 19, 62 Bridge Meadow	Flat 15, 202	6, Alexar
Croft,		Road, Woodchurch	Rake Lane,	Court, Ro
Bromborough			Rake Lane,	Lane, He
C			New Brighton	,
28 Sparks	Flat 1 56 Hamilton Street,	Flat 20, 55 Bridge Meadow	Flat 16, 202	7, Alexar
Croft,	Birkenhead	Road, Woodchurch	Rake Lane,	Court, Ro
Bromborough			Rake Lane,	Lane, He
210112010481			New Brighton	24.10) 110
79 Sparks	Flat 2 56 Hamilton Street,	Flat 1, 62 Bridge Meadow	Flat 17, 202	8, Alexar
Croft,	Birkenhead	Road, Woodchurch	Rake Lane,	Court, Ro
Bromborough	birkelinead		Rake Lane,	Lane, He
Bromborougn			New Brighton	Lane, ne
91 Charles	Flat 3 56	Flat 21, 55	Flat 18, 202	
81 Sparks	Hamilton	Bridge	Rake Lane,	9, Alexan
Croft,	Street,	Meadow	Rake Lane,	Court, Ro
Bromborough	Birkenhead	Road,	New	Lane, He
	Dirkenneau	Woodchurch	Brighton	
26 Sparks	Holmville	Flat 22, 55	Flat 19, 202	10, Alexa
Croft,	140 Caldy	Bridge	Rake Lane,	Court, Ro
Bromborough	Road, Caldy	Meadow	Rake Lane,	
Bromborougn	Road, Caldy	Road,	New	Lane, He
		Woodchurch	Brighton	
32 Sparks	161B	Flat 23, 55	Flat 2, 202	7A, Hopf
Croft,	Victoria	Bridge	Rake Lane,	Road,
Bromborough	Road, New	Meadow	Rake Lane,	Moreton
Bromborough	Brighton	Road,	New	WIDICton
	3	Woodchurch	Brighton	
34 Sparks	530 Pensby	Flat 24, 55	Flat 3, 202	Apartme
Croft,	Road,	Bridge	Rake Lane,	20, 21,
Bromborough	Pensby	Meadow	Rake Lane,	Webster
		Road,	New	Avenue,
		Woodchurch	Brighton	Egremon
30 Sparks	7 Oaklea	Flat 25, 55	Flat 4, 202	Apartme
Croft,	Road, Irby	Bridge	Rake Lane,	21, 21,
Bromborough		Meadow	Rake Lane,	Webster
Bromborough		Road,	New	Avenue,
		Woodchurch	Brighton	Egremon
77 Sparks	25 Oakdale	Flat 2, 62	Flat 5, 202	Apartme
Croft,	Road,	Bridge	Rake Lane,	22, 21,
Bromborough	Seacombe	Meadow	Rake Lane,	Webster
Bromborougn	Coucombo	Road,	New	Avenue,
		Woodchurch	Brighton	Egremon
Rockmount'	25A	Flat 3, 62	Flat 6, 202	-
Thorsway,	Oakdale	Bridge	Rake Lane,	Apartme
•	Road,	Meadow	Rake Lane,	23, 21,
Caldy	Seacombe	Road,	New	Webster
		Woodchurch	Brighton	Avenue,
0 Jahr seide	250		-	Egremon
9 Irbyside	25B Oakdala	Flat 4, 62 Bridge	Flat 7, 202	Apartme
Road, Frankby	Oakdale	Bridge	Rake Lane,	24, 21,
	Road, Seacombe	Meadow	Rake Lane,	Webster
	Seacompe			

\GLOBALEUROPE\MANCHESTER\JOBS\270000\270539-00 WIRRAL PLANNING POLICY SUPPORT\03 EMPTY HOMES\TASK 2REPORT\TASK 2 REPORT DRAFT FOR ISSUE WITH APPENDICES ISSUE DOCX

Empty Homes Task 2 Report

xander , Rocky Heswall

exander , Rocky Heswall

opfield ton

ment L, ter Je, nont ment L, ter Je, nont ter Je, nont ter Je, ter Je, nont

nont ment

ter

		Road, Woodchurch	New Brighton	Avenue, Egremont
5 St Andrews Road, Claughton	25C Oakdale Road, Seacombe	Flat 5, 62 Bridge Meadow Road, Woodchurch	Flat 8, 202 Rake Lane, Rake Lane, New Brighton	Apartment 25, 21, Webster Avenue, Egremont
7 St Andrews Road, Claughton	25D Oakdale Road, Seacombe	Flat 6, 62 Bridge Meadow Road, Woodchurch	Flat 9, 202 Rake Lane, Rake Lane, New Brighton	Apartment 26, 21, Webster Avenue, Egremont
44a Prenton Dell Road, Prenton	79a Beresford Road, Oxton	Flat 7, 62 Bridge Meadow Road, Woodchurch	53 Claughton Firs, Oxton	Apartment 27, 21, Webster Avenue, Egremont
18a Woodland Road, Rock Ferry	12a Village Road, West Kirby	Flat 8, 62 Bridge Meadow Road, Woodchurch	Flat 1, 12 Marlborough Road, Oxton	Apartment 28, 21, Webster Avenue, Egremont
18b Woodland Road, Rock Ferry	Deepfield Chester Road, Heswall	Flat 9, 62 Bridge Meadow Road, Woodchurch	Flat 2, 12 Marlborough Road, Oxton	Apartment 29, 21, Webster Avenue, Egremont
47 Caldy Road, Caldy	47a Milner Road, Heswall	16 Sunflower Close, Woodchurch	Flat 3, 12 Marlborough Road, Oxton	Apartment 30, 21, Webster Avenue, Egremont
60a Hoylake Road, Bidston	95a Argyle Street, Birkenhead	18 Bridge Meadow Road, Woodchurch	Flat 4, 12 Marlborough Road, Oxton	Apartment 31, 21, Webster Avenue, Egremont
68A Egerton Street, New Brighton	5 Plumer Drive, Birkenhead	33 Bridge Meadow Road, Woodchurch	Flat 5, 12 Marlborough Road, Oxton	Apartment 32, 21, Webster Avenue, Egremont
68B Egerton Street, New Brighton	7 Plumer Drive, Birkenhead	31 Bridge Meadow Road, Woodchurch	20 Alton Road, Oxton	Apartment 33, 21, Webster Avenue, Egremont
68C Egerton Street, New Brighton	9 Plumer Drive, Birkenhead	29 Bridge Meadow Road, Woodchurch	18A Beresford Road, Oxton	Apartment 34, 21, Webster Avenue, Egremont
3A Waterloo Road, New Brighton	2 Thorneycroft Avenue, Birkenhead	27 Bridge Meadow Road, Woodchurch	1 Fairview Place, Pensby	Apartment 35, 21, Webster Avenue,

\GLOBALEUROPE\MANCHESTER\JOBS\270000\270539-00 WIRRAL PLANNING POLICY SUPPORT\03 EMPTY HOMES\TASK 2REPORT\TASK 2 REPORT DRAFT FOR ISSUE WITH APPENDICES ISSUE DOCX

Empty Homes Task 2 Report

nt ent Avenue, Egremont

3B Waterloo Road, New Brighton

3C Waterloo Road, New Brighton

Flat 1 4 Devonshire Place, Oxton

Flat 2 4 Devonshire Place, Oxton

Flat 3 4 Devonshire Place, Oxton

Flat 4 4 Devonshire Place, Oxton

Flat 5 4 Devonshire Place, Oxton

Flat 6 4 Devonshire Place, Oxton Flat 7 4 Devonshire

Place, Oxton Flat 8 4 Devonshire

Place, Oxton 57 Argyle

Street South, Birkenhead 59 Argyle

Street South, Birkenhead Woodcote

Sandy Lane North, Irby

1 Hadfield Court Hadfield Avenue, Hoylake 4 Thorneycroft Avenue, Birkenhead

6 Thorneycroft Avenue, Birkenhead

8 Thorneycroft Avenue, Birkenhead

10 Thorneycroft Avenue, Birkenhead

12 Thorneycroft Avenue, Birkenhead

Gayton Stables Chester Road, Heswall

> 380 New Hey Road, Woodchurch

> > 382 New Hey Road, Woodchurch

25 Bridge

Meadow

23 Bridge

Meadow

Woodchurch

21 Bridge

Meadow

Woodchurch

Woodchurch

Woodchurch

Woodchurch

15 Bridge

Meadow

Road,

17 Bridge

Meadow

Road,

19 Bridge

Meadow

Road,

Road,

Road,

Woodchurch

Road,

384 New Hey Road, Woodchurch

386 New Hey Road, Woodchurch 388 New

Hey Road, Woodchurch 390 New

Hey Road, Woodchurch

20 Bridge Meadow Road, Woodchurch 22 Bridge Meadow

Woodchurch

Road,

10 Fairview Place, Pensby

> 11 Fairview Place, Pensby

12 Fairview Place, Pensby

14 Fairview Place, Pensby

15 Fairview Place, Pensby

16 Fairview Place, Pensby

17 Fairview Place, Pensby

18 Fairview Place, Pensby

19 Fairview Place, Pensby

2 Fairview Place, Pensby

20 Fairview Place, Pensby

21 Fairview Place, Pensby

3 Fairview Place, Pensby

4 Fairview Place, Pensby

Apartment 36, 21, Webster Avenue, Egremont Apartment 37, 21, Webster Avenue, Egremont Apartment 38, 21, Webster Avenue, Egremont Apartment 39, 21, Webster Avenue, Egremont Apartment 40, 21, Webster Avenue, Egremont Apartment 41, 21, Webster Avenue, Egremont The Copse, 1B, Birchmere, Heswall 4, Hosking Close, Upton 7, Atholl Duncan Drive, Upton 9, Atholl Duncan Drive, Upton 8, Hosking Close, Upton 9, Hosking Close, Upton 3, Hosking Close, Upton 1, Hosking Close, Upton

| Issue | 9 January 2020

VIGLOBALEUROPE/MANCHESTERJOBS/270000/270539-00 WIRRAL PLANNING POLICY SUPPORTI03 EMPTY HOMES/TASK 2/REPORT/TASK 2 REPORT DRAFT FOR ISSUE WITH APPENDICES ISSUE.DOCX

Empty Homes Task 2 Report

2 Hadfield	26 Bridge	5 Fairview	6, Atholl
Court Hadfield	Meadow	Place,	Duncan
Avenue,	Road,	Pensby	Drive, Upton
Hoylake	Woodchurch		
3 Hadfield	26	6 Fairview	8, Atholl
Court Hadfield	Sunflower	Place,	Duncan
Avenue,	Close,	Pensby	Drive, Upton
Hoylake	Woodchurch		
4 Hadfield	24	7 Fairview	4, Atholl
Court Hadfield	Sunflower	Place,	Duncan
Avenue,	Close,	Pensby	Drive, Upton
Hoylake	Woodchurch		
Flat 1 19 Balls	22	8 Fairview	10, Atholl
Road, Oxton	Sunflower	Place,	Duncan
	Close,	Pensby	Drive, Upton
	Woodchurch		
Flat 2 19 Balls	20	9 Fairview	12, Atholl
Road, Oxton	Sunflower	Place,	Duncan
	Close,	Pensby	Drive, Upton
	Woodchurch	10- Fair inv	
Flat 3 19 Balls	18 Sunflower	49a Fairview Way,	14, Atholl
Road, Oxton	Close,	Pensby	Duncan
	Woodchurch	rensby	Drive, Upton
Flat 4 19 Balls	14	49b Fairview	16, Atholl
Road, Oxton	Sunflower	Way,	Duncan
	Close,	Pensby	Drive, Upton
	Woodchurch		
Flat 5 19 Balls	12	28a	2, Malley
Road, Oxton	Sunflower	Bridgenorth	Close, Upton
	Close,	Road,	
	Woodchurch	Pensby	
Flat 6 19 Balls	24 Bridge	7a Napps	1, Atholl
Road, Oxton	Meadow	Way,	Duncan
	Road,	Heswall	Drive, Upton
	Woodchurch	40.0	
15a Kellets	9 Sunflower	18 Seven Acres Lane,	3, Atholl
Place,	Close, Woodchurch		Duncan
Tranmere		Thingwall	Drive, Upton
15b Kellets	11	20 Seven	5, Atholl
Place,	Sunflower	Acres Lane,	Duncan
Tranmere	Close,	Thingwall	Drive, Upton
20 -	Woodchurch	00.0	
28 Bennetts	15	22 Seven	17, Atholl
Hill, Oxton	Sunflower Close,	Acres Lane, Thingwall	Duncan
	Woodchurch	Thingwall	Drive, Upton
30 Bennetts	17	15 Kingsley	15, Atholl
Hill, Oxton	Sunflower	Close,	Duncan
	Close,	Pensby	Drive, Upton
	Woodchurch		Drive, optor
32 Bennetts	19	3a Oaklea	11, Atholl
Hill, Oxton	Sunflower	Road, Irby	Duncan
	Close,	-	Drive, Upton
	Woodchurch		-, -, -, -, -, -, -, -, -, -, -, -, -, -
45b Wallasey	21	Flat 1, 227	4, Malley
Road, Liscard	Sunflower	Prenton Hall	Close, Uptor
	Close,	Road,	
	Woodchurch	Prenton	

\GLOBAL\EUROPEMANCHESTERJOBS\270000\270539-00 WIRRAL PLANNING POLICY SUPPORT\03 EMPTY HOMES\TASK 2REPORT\TASK 2 REPORT DRAFT FOR ISSUE WITH APPENDICES ISSUE DOCX

Empty Homes Task 2 Report

Upton oll Jpton oll Jpton oll Jpton oll Jpton oll Jpton oll Jpton ey Jpton oll Jpton oll Jpton oll Jpton oll Jpton oll Jpton oll Jpton ey Jpton

Cornerstones	Ground floor	Flat 2, 227	10, Malle
16 Gayton	flat, Village	Prenton Hall	Close, Up
Road, Gayton	House, 124	Road,	
Road, Gayton	Ford Road,	Prenton	
	Upton		
3 Lighthouse	19	Flat 3, 227	12, Malle
Cottages	Kirkmount,	Prenton Hall	Close, Up
Boundary	Upton	Road,	
Road, Bidston		Prenton	
8 The Dales,	1 Orret's	Flat 4, 227	14, Malle
Moreton	Mews,	Prenton Hall	Close, Up
	Orrets	Road,	
	Meadow	Prenton	
	Road,		
	Woodchurch		
1 The Dales,	2 Orret's	2 St	16, Malle
Moreton	Mews,	Stephens	Close, Up
	Orrets	Road,	
	Meadow	Prenton	
	Road,		
	Woodchurch		
2 The Dales,	3 Orret's	1 St	18, Malle
Moreton	Mews,	Georges	Close, Up
	Orrets	Gardens, St	
	Meadow	Georges	
	Road,	Avenue,	
	Woodchurch 4 Orret's	Bebington 2 St	20. 14-11-
3 The Dales,			20, Malle
Moreton	Mews, Orrets	Georges Gardens, St	Close, Up
	Meadow	Georges	
	Road,	Avenue,	
	Woodchurch	Bebington	
4 The Dales,	5 Orret's	3 St	22, Malle
Moreton	Mews,	Georges	Close, Up
	Orrets	Gardens, St	
	Meadow	Georges	
	Road,	Avenue,	
	Woodchurch	Bebington	
5 The Dales,	6 Orret's	Flat 5, 227	24, Malle
Moreton	Mews,	Prenton Hall	Close, Up
	Orrets	Road,	
	Meadow	Prenton	
	Road,		
	Woodchurch		
7 The Dales,	7 Orret's	Flat 6, 227	19, Athol
Moreton	Mews,	Prenton Hall	Duncan
	Orrets	Road,	Drive, Up
	Meadow	Prenton	
	Road,		
	Woodchurch	Flot 1 The	C. Mallan
10 The Dales,	8 Orret's	Flat 1, The Egerton, 49-	6, Malley
Moreton	Mews, Orrets	51 Egerton	Close, Up
	Meadow	Park, Rock	
	Road,	Ferry	
	Woodchurch	1 0119	
11 The Dales,	9 Orret's	Flat 10, The	8, Malley
Moreton	Mews,	Egerton, 49-	Close, Up
	Orrets	51 Egerton	
	Meadow	č	

\GLOBALEUROPE\MANCHESTER\JOBS\270000\270539-00 WIRRAL PLANNING POLICY SUPPORT\03 EMPTY HOMES\TASK 2REPORT\TASK 2 REPORT DRAFT FOR ISSUE WITH APPENDICES ISSUE DOCX

Empty Homes Task 2 Report

alley , Upton

holl an Upton

lley , Upton

lley , Upton

	Road, Woodchurch	Park, Rock Ferry	
6 The Dales,	10 Orret's Mews,	Flat 11, The	26, Mal
Moreton	Orrets	Egerton, 49- 51 Egerton	Close, U
	Meadow	Park, Rock	
	Road,	Ferry	
	Woodchurch	lony	
1 Lee Court	11 Orret's	Flat 12, The	28, Mal
Lee Road,	Mews,	Egerton, 49-	Close, L
Hoylake	Orrets	51 Egerton	
	Meadow	Park, Rock	
	Road,	Ferry	
	Woodchurch		
2 Lee Court	12 Orret's	Flat 13, The	30, Mal
Lee Road,	Mews, Orrets	Egerton, 49- 51 Egerton	Close, L
Hoylake	Meadow	Park, Rock	
	Road,	Ferry	
	Woodchurch	lony	
3 Lee Court	14 Orret's	Flat 2, The	32, Mal
Lee Road,	Mews,	Egerton, 49-	Close, L
Hoylake	Orrets	51 Egerton	
	Meadow	Park, Rock	
	Road,	Ferry	
	Woodchurch		
4 Lee Court	15 Orret's	Flat 3, The	34, Mal
Lee Road,	Mews, Orrets	Egerton, 49-	Close, L
Hoylake	Meadow	51 Egerton Park, Rock	
	Road,	Ferry	
	Woodchurch	lony	
5 Lee Court	16 Orret's	Flat 4, The	36, Mal
Lee Road,	Mews,	Egerton, 49-	Close, U
Hoylake	Orrets	51 Egerton	
	Meadow	Park, Rock	
	Road,	Ferry	
	Woodchurch		
6 Lee Court	17 Orret's	Flat 5, The	37, Mal
Lee Road,	Mews, Orrets	Egerton, 49- 51 Egerton	Close, U
Hoylake	Meadow	Park, Rock	
	Road,	Ferry	
	Woodchurch	lony	
7 Lee Court	18 Orret's	Flat 6, The	35 <i>,</i> Mal
Lee Road,	Mews,	Egerton, 49-	Close, U
Hoylake	Orrets	51 Egerton	
	Meadow	Park, Rock	
	Road,	Ferry	
	Woodchurch		22.14
8 Lee Court	19 Orret's	Flat 7, The	33, Mal
Lee Road,	Mews, Orrets	Egerton, 49- 51 Egerton	Close, L
Hoylake	Meadow	Park, Rock	
	Road,	Ferry	
	Woodchurch	,	
9 Lee Court	2 Bridge	Flat 8, The	31, Mal
Lee Road,	Meadow	Egerton, 49-	Close, U
Hoylake		51 Egerton	
-			

\GLOBALEUROPE\MANCHESTER\JOBS\270000\270539-00 WIRRAL PLANNING POLICY SUPPORT\03 EMPTY HOMES\TASK 2REPORT\TASK 2 REPORT DRAFT FOR ISSUE WITH APPENDICES ISSUE DOCX

Empty Homes Task 2 Report

1alley e, Upton

falley e, Upton

falley e, Upton

falley e, Upton

falley e, Upton

1alley e, Upton

falley e, Upton

lalley e, Upton

lalley e, Upton

falley e, Upton

	Road,	Park, Rock	
	Woodchurch	Ferry	
10 Lee Court	4 Bridge	Flat 9, The	29, Malley
Lee Road,	Meadow	Egerton, 49-	Close, Upt
Hoylake	Road,	51 Egerton	
	Woodchurch	Park, Rock	
		Ferry	
11 Lee Court	36 Bridge	33A Poulton	27, Malley
Lee Road,	Meadow	Road,	Close, Upto
Hoylake	Road,	Poulton	
	Woodchurch		
12 Lee Court	34 Bridge	33B Poulton	18, Atholl
Lee Road,	Meadow	Road,	Duncan
Hoylake	Road,	Poulton	Drive, Upto
	Woodchurch		
13 Lee Court	30 Bridge	2 Rake	25, Malley
Lee Road,	Meadow	Lane, Upton	Close, Upt
Hoylake	Road,		
	Woodchurch		
14 Lee Court	28 Bridge	136A Ford	23, Malley
Lee Road,	Meadow	Road, Upton	Close, Upt
Hoylake	Road,		
	Woodchurch		
15 Lee Court	204a	11a South	21, Malley
Lee Road,	Wallasey	Drive, Upton	Close, Upt
Hoylake	Road,		
	Wallasey		
16 Lee Court	149a	19	19, Malley
Lee Road,	Wallasey	Troutbeck	Close, Upto
Hoylake	Village,	Close,	
	Wallasey	Woodchurch	
17 Lee Court	149b	177A Manor	20, Atholl
Lee Road,	Wallasey	Drive, Upton	Duncan
Hoylake	Village,		Drive, Upto
	Wallasey		
18 Lee Court	38 Ashbury	1 Toronto	17, Malley
Lee Road,	Road,	Mews,	Close, Upt
Hoylake	Wallasey	Wallasey	
	Village	Village	
19 Lee Court	Flat 1, 211	2 Toronto	15, Malley
Lee Road,	Seaview	Mews,	Close, Upt
Hoylake	Road, Liscard	Wallasey	
		Village	
20 Lee Court	8 Russell	3 Toronto	11, Malley
Lee Road,	Road,	Mews,	Close, Upto
Hoylake	Wallasey	Wallasey	
	Village	Village	
21 Lee Court	147a	4 Toronto	9, Malley
Lee Road,	Wallasey	Mews,	Close, Upto
Hoylake	Village,	Wallasey	
	Wallasey	Village	
	Village	-	
Flat 1 36	147b	5 Toronto	7, Malley
Waterloo	Wallasey	Mews,	Close, Upto
Road, New	Village,	Wallasey	
Brighton	Wallasey	Village	
Digiton	Village	~	
Flat 2 36	209	240A	5, Malley
Waterloo	Seaview	Wallasey	Close, Upto
		Village,) ••••

\GLOBAL\EUROPEMANCHESTERJOBS\270000\270539-00 WIRRAL PLANNING POLICY SUPPORT\03 EMPTY HOMES\TASK 2REPORT\TASK 2 REPORT DRAFT FOR ISSUE WITH APPENDICES ISSUE DOCX

Empty Homes Task 2 Report

alley , Upton

alley , Upton

:holl an , Upton

alley , Upton

alley , Upton

alley , Upton

alley , Upton

tholl an , Upton

alley , Upton

alley , Upton

alley , Upton

lley , Upton

lley , Upton

lley , Upton

Road, New Brighton	Road, Wallasey	Wallasey Village	
Flat 3 36	209a	439A	3, Malley
Waterloo	Seaview	Telegraph	Close, Uptor
Road, New	Road,	Road, Caldy	
Brighton	Wallasey		
1a Fairview	Ground	20	1, Malley
Avenue,	Floor Flat,	Devonshire	Close, Uptor
Liscard	42 Eaton	Road, West	
	Road, West	Kirby	
	Kirby First Floor	22	
The Old Church Hall 31	Flat, 42	Devonshire	24, Atholl Duncan
Brookfield	Eaton Road,	Road, West	Duncan Drive, Uptor
Gardens,	West Kirby	Kirby	Drive, optor
West Kirby		-	
55A King	Flat 10, The	Holly Tree	22, Atholl
Street,	Hydro, 192	House,	Duncan
Egremont	Banks	Column	Drive, Uptor
-	Road, West	Road,	
	Kirby	Newton	
57A King	3 Croft Drive		10, Simpson
Street,	East, Caldy		Place, Uptor
Egremont St Josephs			14 Cimpon
Place,			14, Simpson Place, Uptor
Birkenhead			
St Josephs			16, Simpson
Place,			Place, Uptor
Birkenhead			
St Josephs			8, The
Place,			Ridgeway,
Birkenhead			Meols
St Josephs			8A, The
Place, Birkenhead			Ridgeway,
St Josephs			Meols 4A,
Place,			4A, Hinderton
Birkenhead			Drive, Gayto
St Josephs			1, Old
Place,			Courthouse,
Birkenhead			Manor Road
			Liscard
St Josephs			2, Old
Place,			Courthouse,
Birkenhead			Manor Road
			Liscard
St Josephs			3, Old
Place,			Courthouse,
Birkenhead			Manor Road
Ot las sales			Liscard
St Josephs			7, Old
Place, Birkenhead			Courthouse,
DIRCINEAU			Manor Road
St Josephs			Liscard
Place,			8, Old Courthouse,
Birkenhead			Manor Road
			Liscard
			Listaiu

\GLOBALEUROPE\MANCHESTER\JOBS\270000\270539-00 WIRRAL PLANNING POLICY SUPPORT\03 EMPTY HOMES\TASK 2REPORT\TASK 2 REPORT DRAFT FOR ISSUE WITH APPENDICES ISSUE DOCX

Empty Homes Task 2 Report

ton ton ton oton on ton on ton on ton yton se, oad, se, oad, se, oad, se, oad, se, oad,

St Josephs 17, Old Place, Courthouse, Birkenhead Manor Road, Liscard St Josephs 18, Old Place, Courthouse, Birkenhead Manor Road, Liscard St Josephs 9, Old Place, Courthouse, Birkenhead Manor Road, Liscard St Josephs 10, Old Place, Courthouse, Birkenhead Manor Road, Liscard St Josephs 4, Old Place, Courthouse, Birkenhead Manor Road, Liscard St Josephs 5, Old Place, Courthouse, Birkenhead Manor Road, Liscard St Josephs 6, Old Place, Courthouse, Birkenhead Manor Road, Liscard St Josephs 11, Old Place, Courthouse, Birkenhead Manor Road, Liscard St Josephs 12, Old Place, Courthouse, Birkenhead Manor Road, Liscard St Josephs 19, Old Place, Courthouse, Birkenhead Manor Road, Liscard St Josephs 20, Old Place, Courthouse, Birkenhead Manor Road, Liscard St Josephs 13, Old Place, Courthouse, Birkenhead Manor Road, Liscard St Josephs 14, Old Place, Courthouse, Birkenhead Manor Road, Liscard St Josephs 21, Old Place, Courthouse, Birkenhead Manor Road, Liscard

| ISSUE | 9 January 2020

Empty Homes Task 2 Report

St Josephs 15, Old Place, Courthouse, Birkenhead Manor Road, Liscard St Josephs 16, Old Place, Courthouse, Birkenhead Manor Road, Liscard St Josephs 411B, Old Place, Chester Birkenhead Road, Birkenhead St Josephs 4, Lilley Croft, Place, Beaumaris Birkenhead Drive, Thingwall St Josephs 5, Lilley Croft, Place, Beaumaris Birkenhead Drive, Thingwall St Josephs 1, Hazeldene Place, Way, Birkenhead Thingwall 581 New 2, Hazeldene Way, Chester Road, Rock Ferry Thingwall 583 New 1, Lilley Croft, Chester Road, Beaumaris Rock Ferry Drive, Thingwall 96 Rock Lane 2, Lilley Croft, East, Rock Beaumaris Ferry Drive, Thingwall 94 Rock Lane 3, Lilley Croft, East, Rock Beaumaris Drive, Ferry Thingwall 92 Rock Lane 6, Phillips East, Rock Way, Heswall Ferry 90 Rock Lane 40, East, Rock Thurstaston Ferry Road, Irby 88 Rock Lane 18, Lingdale East, Rock Road, West Ferry Kirby 86 Rock Lane 18A, Lingdale East, Rock Road, West Ferry Kirby 268 8, Marine Woodchurch Drive, New Road, Ferry Prenton 270 10, Marine Woodchurch Drive, New Road, Ferry Prenton

| Issue | 9 January 2020

\GLOBAL\EUROPE\MANCHESTER\JOBS\2700001270539-00 WIRRAL PLANNING POLICY SUPPORTI03 EMPTY HOMES\TASK 2/REPORT\TASK 2 REPORT DRAFT FOR ISSUE WITH APPENDICES ISSUE DOCX

Empty Homes Task 2 Report

Newton Hall Farm Saughall Massie Road, Saughall Massie 457 Borough Road, Oxton 7 Arrowe Avenue, Moreton 61A Woodchurch Road, Prenton 61B Woodchurch Road, Prenton 7 Cornfield Close, Woodchurch 3 Cornfield Close, Woodchurch 5 Cornfield Close, Woodchurch 10 Cornfield Close, Woodchurch 8 Cornfield Close, Woodchurch 6 Cornfield Close, Woodchurch 1 Cornfield Close, Woodchurch 2 Cornfield Close, Woodchurch 9 Cornfield Close, Woodchurch 12 Cornfield Close, Woodchurch 4 Cornfield Close, Woodchurch 11 Cornfield Close, Woodchurch 42 Bebington Road, New Ferry

2, White New Ferry 4, White New Ferry 8, White New Ferry 20, White New Ferry 22, White New Ferry 24, White

| Issue | 9 January 2020

\GLOBAL\EUROPE\MANCHESTER\JOBS\2700001270539-00 WIRRAL PLANNING POLICY SUPPORT\03 EMPTY HOMES\TASK 2/REPORT\TASK 2 REPORT DRAFT FOR ISSUE WITH APPENDICES ISSUE.DOCX

Empty Homes Task 2 Report

Bridge Road, Bridge Road, Bridge Road, Bridge Road, Bridge Road, Bridge Road, New Ferry 34, White Bridge Road, New Ferry 38, White Bridge Road, New Ferry 40, White Bridge Road, New Ferry 3, White Bridge Road, New Ferry 1, White Bridge Road, New Ferry 7, White Bridge Road, New Ferry 15, White Bridge Road, New Ferry 11, White Bridge Road, New Ferry 9, White Bridge Road, New Ferry 23, White Bridge Road, New Ferry 19, White Bridge Road, New Ferry 21, White Bridge Road, New Ferry

42a Bebington Road, New Ferry 63 King Street, Wallasey 6a Clifton Crescent, Birkenhead 8a Clifton Crescent, Birkenhead 99 Poulton Road, Wallasey 146a Poulton Road, Poulton Flat 1, 10 Cumberland Road, New Brighton Flat 2, 10 Cumberland Road, New Brighton Flat 3, 10 Cumberland Road, New Brighton Flat 4, 10 Cumberland Road, New Brighton Flat 5, 10 Cumberland Road, New Brighton 505a Pensby Road, Thingwall 505b Pensby Road, Thingwall 29 Woodchurch Lane, Woodchurch 84 Ormaston Road, Prenton 78a Eastham Village Road, Eastham 78b Eastham Village Road, Eastham

| Issue | 9 January 2020

\GLOBALEUROPEMANCHESTERJOBS\270000\270539-00 WIRAL PLANNING POLICY SUPPORT\03 EMPTY HOMES\TASK 2REPORT\TASK 2 REPORT DRAFT FOR ISSUE WITH APPENDICES ISSUE DOCX

Empty Homes Task 2 Report

83, Marine Drive, New Ferry 81, Marine Drive, New Ferry 79, Marine Drive, New Ferry 14, Marine Drive, New Ferry 18, Marine Drive, New Ferry 6, White Bridge Road, New Ferry 12, Marine Drive, New Ferry 58, Marine Drive, New Ferry 5, White Bridge Road, New Ferry 75, Marine Drive, New Ferry 73, Marine Drive, New Ferry 71, Marine Drive, New Ferry 69, Marine Drive, New Ferry 67, Marine Drive, New Ferry 77, Marine Drive, New Ferry 17*,* White

Bridge Road, New Ferry 36, White Bridge Road, New Ferry The Willows Gayton Farm Road, Gayton Crofts Bank Thornton Common Road, Thornton Hough

43, Marine Drive, New Ferry 22, Brookfield Gardens, West Kirby 20, Castlefields, Leasowe 26A, Athol Drive, Eastham 16A, Oak Avenue, Upton 1B, Carpenter'S Lane, West Kirby 6A, Vyner Road South, Bidston 6B, Vyner Road South, Bidston 1, Russell Road, Wallasey Village 3, Russell Road, Wallasey Village 5, Russell Road, Wallasey Village 538, New Chester Rd, Rock Ferry 7, Canterbury Road, Rock Ferry 5, Canterbury Road, Rock Ferry 3, Canterbury Road, Rock Ferry 1, Canterbury Road, Rock Ferry

25, Canterbury

| Issue | 9 January 2020

\GLOBALEUROPE\MANCHESTERUOBS\270000\270539-00 WIRRAL PLANNING POLICY SUPPORT\03 EMPTY HOMES\TASK 2REPORT\TASK 2 REPORT DRAFT FOR ISSUE WITH APPENDICES ISSUE DOCX

Empty Homes Task 2 Report

Road, Rock Ferry 19, Canterbury Ferry 546, New Ferry 1, Nelson Ferry 544, New 542, New Rock Ferry 21, Canterbury Ferry 23, Canterbury Ferry 11, Ferry Ferry 540, New Flat 2, 1, Downham Heswall Flat 3, 1, Downham Heswall Road, Moreton 1, Vista Court, 57 Higher Bebington 2, Vista Court, 57 Village Road,

| Issue | 9 January 2020

\GLOBALEUROPE\MANCHESTERUOBS\270000\270539-00 WIRRAL PLANNING POLICY SUPPORT\03 EMPTY HOMES\TASK 2REPORT\TASK 2 REPORT DRAFT FOR ISSUE WITH APPENDICES ISSUE DOCX

Empty Homes Task 2 Report

Road, Rock

Chester Rd, Rock Ferry 2A, Nelson Road, Rock

Road, Rock

Chester Rd, Rock Ferry Chester Rd,

Road, Rock

Road, Rock

Canterbury Road, Rock

9, Canterbury Road, Rock

Chester Rd, Rock Ferry Road South, Road South, 21, Burden Village Road,

Higher 3, Vista Court, 57 Higher 4, Vista Court, 57 Higher 5, Vista Court, 57 Higher 6, Vista Court, 57 Higher 7, Vista Court, 57 Higher 8, Vista Court, 57 Higher 9, Vista Court, 57 Higher 10, Vista Court, 57 Higher 1 Church Wallasey Village, Wallasey Village 2 Church Wallasey Village, Wallasey Village Lane,

| Issue | 9 January 2020

\GLOBALEUROPE\MANCHESTERUOBS\270000\270539-00 WIRRAL PLANNING POLICY SUPPORT\03 EMPTY HOMES\TASK 2REPORT\TASK 2 REPORT DRAFT FOR ISSUE WITH APPENDICES ISSUE DOCX

Empty Homes Task 2 Report

Bebington Village Road, Bebington View, 222A, View, 222A, 5A, Allport

Bromborough

Flat 1, Kirby Flat 2, Kirby Flat 3, Kirby 2, Lincoln Drive, Egremont 2, Ribble Street, Street, Steet, 7, Station Road, 25, Tyrer Street, 27, Tyrer Street, 21, Tyrer Street,

| Issue | 9 January 2020

\GLOBALEUROPE\MANCHESTERUOBS\270000\270539-00 WIRRAL PLANNING POLICY SUPPORT\03 EMPTY HOMES\TASK 2REPORT\TASK 2 REPORT DRAFT FOR ISSUE WITH APPENDICES ISSUE DOCX

Empty Homes Task 2 Report

Heathfield, 106 Meols Drive, West Heathfield, 106 Meols Drive, West Heathfield, 106 Meols Drive, West Apartment 1, Apartment 2, Apartment 3, Apartment 4, Apartment 5, Birkenhead 44, Buccleuch Birkenhead 2, Shannon Birkenhead Birkenhead Birkenhead Birkenhead Birkenhead

19, Tyrer Street, Steet, Steet, Steet, Steet, Steet, Steet, Steet, Steet, 11, Tyrer Street, 9, Tyrer Street, Steet, Steet, Steet, Steet, Steet, Steet, Steet, Steet,

| Issue | 9 January 2020

\GLOBALEUROPE\MANCHESTERUOBS\270000\270539-00 WIRRAL PLANNING POLICY SUPPORT\03 EMPTY HOMES\TASK 2REPORT\TASK 2 REPORT DRAFT FOR ISSUE WITH APPENDICES ISSUE DOCX

Empty Homes Task 2 Report

Birkenhead 1, Shannon Birkenhead 3, Shannon Birkenhead 5, Shannon Birkenhead 4, Shannon Birkenhead 16, Shannon Birkenhead 18, Shannon Birkenhead 20, Shannon Birkenhead 22, Shannon Birkenhead Birkenhead Birkenhead 17, Shannon Birkenhead 15, Shannon Birkenhead 11, Shannon Birkenhead 9, Shannon Birkenhead 7, Shannon Birkenhead 6, Shannon Birkenhead 8, Shannon Birkenhead 10, Shannon Birkenhead

Steet, Steet, Steet, 5, Tyrer Street, 1, Station Road, 15, Tyrer Street, 17, Tyrer Street, 13A, Atherton Drive, 91A, Mews, Barnston Lane, Moreton Mews, Barnston

| Issue | 9 January 2020

\GLOBALEUROPE\MANCHESTERUOBS\270000\270539-00 WIRRAL PLANNING POLICY SUPPORT\03 EMPTY HOMES\TASK 2REPORT\TASK 2REPORT\TASK

Empty Homes Task 2 Report

12, Shannon Birkenhead 14, Shannon Birkenhead 24, Shannon Birkenhead Birkenhead Birkenhead Birkenhead Birkenhead Woodchurch Ridgemere Road, Pensby 193, Withens Lane, Liscard 8, Barnston 7, Barnston 6, Barnston 5, Barnston 4, Barnston 3, Barnston

Lane, Moreton Mews, Barnston Lane, Moreton Mews, Barnston Lane, Moreton Mews, Barnston Lane, Moreton Mews, Barnston Lane, Moreton Oxton Flat 1, 19, Road, Hoylake Flat 2, 19, Road, Hoylake . Flat 3, 19, Road, Hoylake 6B, Vyner Bidston The Dairy, Frankby Apt 22, Hamilton Street,

| Issue | 9 January 2020

\GLOBALEUROPE\MANCHESTERUOBS\270000\270539-00 WIRRAL PLANNING POLICY SUPPORT\03 EMPTY HOMES\TASK 2REPORT\TASK 2REPORT\TASK

Empty Homes Task 2 Report

2, Barnston 1, Barnston 10, Barnston 9, Barnston Annexe, 24, Lorne Road, Drummond Drummond Drummond Road South, 3A, Sandfield Park, Heswall Birch Heys, Plaza, Duncan Birkenhead 94, Seaview Road, Liscard 4, Harefields Way, Upton 185, Manor Drive, Upton 187, Manor Drive, Upton

189, Manor Pleasant Lane, Birkenhead 80C, Seaview Flat C, 8A, Flat A, 8A, Borough Road, Birkenhead

| Issue | 9 January 2020

\GLOBALEUROPE\MANCHESTERUOBS\270000\270539-00 WIRRAL PLANNING POLICY SUPPORT\03 EMPTY HOMES\TASK 2REPORT\TASK 2REPORT\TASK

Empty Homes Task 2 Report

Drive, Upton 3, Webster Drive, Upton 5, Webster Drive, Upton 7, Webster Drive, Upton 4, Webster Drive, Upton 90, Mount Road, Liscard Woodchurch

Road, Liscard 80A, Seaview Road, Liscard Upton Road, Claughton Upton Road, Claughton Flat 1, 466, Birkenhead Flat 2, 466, Birkenhead Flat 3, 466, Birkenhead Flat 4, 466, Birkenhead Flat 5, 466, Birkenhead Flat 6, 466, Birkenhead Flat 7, 466, Birkenhead Flat 8, 466,

Borough Road, Borough Road, Borough Road, Borough Road, Borough Road, Borough Road, Road, Road, Flat 4, 70, Park Road South, Flat 5, 70, Park Road South, Flat 7, 70, Park Road South, South, 10, 90A, Road, Green,

| Issue | 9 January 2020

\GLOBALEUROPE\MANCHESTERUOBS\270000\270539-00 WIRRAL PLANNING POLICY SUPPORT\03 EMPTY HOMES\TASK 2REPORT\TASK 2REPORT\TASK

Empty Homes Task 2 Report

Flat 9, 466, Birkenhead Flat 10, 466, Birkenhead Flat 11, 466, Birkenhead Flat 12, 466, Birkenhead Flat 13, 466, Birkenhead Flat 14, 466, Birkenhead 54A, Hoylake Birkenhead 54B, Hoylake Birkenhead Birkenhead Birkenhead Birkenhead Flat 6A, 70, Park Road Birkenhead 68C, Seaview Road, Liscard Heathfield Road, Oxton Houghton Woodchurch 14, Crewe Woodchurch

1A, Coronation Drive, 64A, New Chester Ferry Road, Moreton Road, Moreton Flat 6, 90, Lane, Kirby Heswall Flat, 25, Flat 1, 77, Egerton Brighton Flat 2, 77, Egerton Brighton Flat 3, 77, Egerton Brighton 17B, Balls Road, Flat 1, 95, Flat 2, 95, Flat 3, 95, Flat 4, 95, Brackley

| Issue | 9 January 2020

\GLOBALEUROPE\MANCHESTERUOBS\270000\270539-00 WIRRAL PLANNING POLICY SUPPORT\03 EMPTY HOMES\TASK 2REPORT\TASK 2REPORT\TASK

Empty Homes Task 2 Report

Bromborough Road, New 1, Knutsford 1A, Knutsford Woodchurch Birkenhead 103A, Banks Road, West 5, May Road, Argyle Street, Birkenhead Street, New Street, New Street, New Birkenhead Rock Lane, Rock Ferry Rock Lane, Rock Ferry Rock Lane, Rock Ferry Rock Lane, Rock Ferry Annexe, 15, Close, Liscard

2B, Upper Rice Lane, Liscard Flat 1, 25, Warwick Drive, Egremont Flat 2, 25, Warwick Drive, Egremont Chester Road, Eastham Chester Road, Eastham Street, Birkenhead

| Issue | 9 January 2020

\GLOBALEUROPE\MANCHESTER\JOBS\270000\270539-00 WIRRAL PLANNING POLICY SUPPORT\03 EMPTY HOMES\TASK 2REPORT\TASK 2 REPORT DRAFT FOR ISSUE WITH APPENDICES ISSUE DOCX

Empty Homes Task 2 Report

1196A, New 1198A, New 130A, Duke

Appendix C

Past Windfall Delivery Potential for Double Counting Analysis

2011/12 to 2018/19

C1 Double Counting Analysis on Past Windfall Delivery

201	1/12	201	2/13	201	13/14	2014,	/15	2015,	/16	201	.6/17	201	7/18	201	8/19
Windfalls 44 WELL LANE, Gayton	Empty Homes 11 Liversidge Road , Tranmere	Windfalls Land to the rear of 2-16, ST GEORGES AVENUE, Tranmere	Empty Homes Flat 2 176 Poulton	Windfalls 155 MOUNT ROAD, New Brighton	Empty Homes 36 Kings Court Hoylake	Windfalls Rear of 149 WALLASEY VILLAGE, CH45 3LF	Empty Homes 50 Crofton Road Tranmere	Windfalls Land Adjacent 1A BIRCHMERE, Heswall	Empty Homes 80 Withens Lane Liscard	Windfalls Barleyfield House, BARLEYFIELD, Pensby	Empty Homes 13 Stonehouse Road Wallasey Village	Windfalls Whistling Sands, 15 DALESWAY, Heswall	Empty Homes 19 Manor Road Hoylake	Windfalls 22-80 CLIFTON AVENUE, Eastham	Empty Homes Flat 2 66 Bidston Road Oxton
8 WOODBURN DRIVE, Gayton	Flat 1 55 Liscard Road, Egremont	80 DOWNHAM ROAD SOUTH, Heswall	65 Big Meadow Road Woodchurch	64 BIG MEADOW ROAD, Woodchurc h	71A Market Street Hoylake	Little Brighton Inn, 2 ROWSON STREET, NEW BRIGHTON, CH45 5AT	10 Beverley Road New Ferry	Summerville, FRANKBY STILES, Frankby	14 Eleanor Court Withens Lane Liscard	Sawrey Knotts, 18 CROFT DRIVE, Caldy	28 Craven Street Birkenhead	Holly Bank, 53 FARR HALL DRIVE, Heswall	23 Bridge Road West Kirby	Old Anselmians Rugby Club, EASTHAM VILLAGE ROAD, Eastham	Flat 23, The Grange, 506 Old Chester Road Rock Ferry
Land adjacent 26 BENNETTS HILL, Oxton	94 Curlew Way , Moreton	Prince Alfred Hotel, CHURCH ROAD, Seacombe	Flat 2 5 Stanley Road New Ferry	Boat Storage Yard, BACK SEA VIEW, Hoylake	168 Bolton Road East New Ferry	Unused Land, LEES AVENUE, ROCK FERRY, CH42 2BJ	Larton China Farm Lane Newton	LAND AT NEW CHESTER ROAD, New Ferry	8 Briardale Road Oxton	5 CLIFF ROAD, Liscard	9 Galtres Court Galtres Park Higher Bebington	216 GREASBY ROAD, Greasby	5 Victoria Gardens Shrewsbury Road Oxton	Heath Grange, KINGS DRIVE, West Kirby and Thurstaston	Top Floor, 2 Shrewsbury Road West Kirby
292 LAIRD STREET, Birkenhead	Rimmer East 4 King George Drive, Egremont	Esher House, ESHER CLOSE, Beechwood	Flat 4 5 Stanley Road New Ferry	Willow Tree STAVORDAL E ROAD, Moreton	55 Allport Lane Bromboroug h	Land at Leighton Road, Kelvin Road and Hillside Road, TRANMERE, CH41 9EP	Flat 1 70 Park Road SoAu1th Birkenhead	Unused Land, KENILWORTH GARDENS, Upton	13 Shrewsbury Road Oxton	20 CASTLEFIELDS ESTATE, Leasowe	26 Craven Street Birkenhead	1 DEVON DRIVE, Pensby	22 Shackleton Road Leasowe	33 ARROWE AVENUE, Moreton West and Saughall Massie	Flat A 46 Waterloo Road New Brighton
11 ST KILDAS ROAD, Moreton	11 Allerton Grove , Tranmere	19 LANG LANE, West Kirby	58 Clover Drive Bidston	Land opposite 29 DEVONSHIR E ROAD, West Kirby	16 Coniston Avenue Noctorum	Unused Land, SEVEN ACRES LANE, THINGWALL, CH61 7XY	Flat 5 14 Slatey Road Oxton	Cleared Site (Grassed), PATTEN STREET, Birkenhead	57 Victoria Road Tranmere	1A TOWNFIELD ROAD, West Kirby	Grange Hill Cottage Grange Old Road West Kirby	Highfield, THE MOUNT, Heswall	23 Harvey Avenue Greasby	37 BIDSTON VILLAGE ROAD, Bidston and St James	1 Myrtle Wa Woodchurcl
Wade Cottage, 10 FARR HALL DRIVE, Heswall	7 Finstall Road , Spital	East Farm Bungalow, 171 CALDY ROAD, Caldy	Flat 3 4 Devonshire Place Oxton	94A IRBY ROAD, Heswall	219A Hoylake Road Moreton	Land at Edgehill Road, Moreton, Wirral, CH46 7UQ	Social Services Res Home 96 Manor Road Liscard	Flaybrick Hill Reservoir, BOUNDARY ROAD, Bidston	Flat 2 102 Victoria RoaAd1 Tranmere	LAND ADJACENT TO 7 RUSSELL ROAD, Wallasey Village	12 Morley Avenue Birkenhead	2 BERYL ROAD, Noctorum	22 Woodburn Boulevard Higher Bebington	Cherry Cottage, WALLRAKE, Heswall	30 Lowfields Avenue Eastham
Redwood, 18 FARR HALL DRIVE, Heswall	72 Rock Lane West , Rock Ferry	Shepherds Rest, 43 DARLINGTON STREET, Egremont	Flat 4 4 Devonshire Place Oxton	9 ST KILDAS ROAD, Moreton	11 Larch Road Tranmere	Anchor Cottage, WALLASEY VILLAGE, CH45 3LP	114 Manor Road Liscard	Cleared Site, CAMERON ROAD, LEASOWE, CH46 1PL, Leasowe	Flat 3 102 Victoria RoaAd1 Tranmere	Newton House, 18 WELL LANE, Gayton	11 Thorstone Drive Irby	Crafnant, 10 CROFT DRIVE, Caldy	8 Mossy Bank Road Egremont	10 BRANCOTE ROAD, Claughton	32 Withens Lane Liscard
Cornerways, 16 GAYTON ROAD, Gayton	50 Clover Drive , Bidston	Heathers, 14 GAYTON ROAD, Gayton	Flat 5 4 Devonshire Place Oxton	Belvidere, 2 SANDFIELD PARK, Heswall	10 Willow Court Grosvenor RoadNew Brighton	Bromborough Car Sales, 576- 578 NEW CHESTER ROAD, ROCK FERRY, CH42 2AF	25 Ashford Road Oxton	Barncroft, LARCHWOOD CLOSE, Pensby	Flat 5 102 Victoria RoaAd1 Tranmere	21 BURDEN ROAD, Moreton	34 Larch Road Tranmere	Garage to the rear of 107 CHURCH ROAD, Tranmere	9 Devon Avenue Liscard	11 LANG LANE, West Kirby and Thurstaston	49a Arrowe Park Road Upton
1-146 Sandbourne, STAVORDALE	37 Rake Lane , Liscard	Greencroft, 46 MILL LANE, Greasby	85 St David Road Eastham	William and Benjamin, 235 TELEGRAPH	27 Harcourt Street Birkenhead	Unused Land formerly 96, BIDSTON ROAD,	6 Tudor Road Tranmere	THE LYDIATE, Heswall	1A Cleveland Street Birkenhead	The Sundial, 61 CALDY ROAD, Caldy	4 Town Road Tranmere	Braeside, 2 LANG LANE, West Kirby	22 Seaview Avenue Eastham	South Cottage, SOUTH VIEW,	Flat B 68 Balls Road Oxton

| Issue | 9 January 2020

\GLOBALEUROPE\MANCHESTERUOBS\270000\270539-00 WIRRAL PLANNING POLICY SUPPORT\03 EMPTY HOMES\TASK 2REPORT\TASK 2 REPORT DRAFT FOR ISSUE WITH APPENDICES ISSUE DOCX

ROAD, Moreton				ROAD, Heswall		OXTON, CH43 6TW								Bromboroug h	
Flat 1, 507 OLD CHESTER ROAD, Rock Ferry	Flat 5 38 Kingsland Road, Oxton	77 BERMUDA ROAD, Moreton	87 Harrowby Road Tranmere	4A THE VILLAGE, Bebington	46 Buccleuch Street Birkenhead	Unused Land fomerly 76, BIDSTON ROAD, OXTON, CH43 6TN	10 Patten Street Birkenhead	Land off ARROWE PARK ROAD, Upton	8 Daffodil Road Claughton	Heatherland Court Restaurant, 100 THURSTASTO N ROAD, Thurstaston	20 Lycett Road Wallasey Village	43 WALKER STREET, Hoylake	8 Alexandra Appartments 41 Victoria Road Tranmere	Vacant Land to the rear of 240-240b Wallasey Village, Wallasey	Flat C 68 Balls Road Oxton
Rowardennan , 3 CROFT DRIVE EAST, Caldy	Flat 2 20 King Street, Egremont	294 TELEGRAPH ROAD, Heswall	88 Market Street Hoylake	Gayton Stables, CHESTER ROAD, Gayton	16 Patten Street Birkenhead	LAND ADJACENT TO 10 THE RIDGEWAY, MEOLS, CH47 9SA	4 Marfords Avenue Bromboroug h	LAND ADJACENT TO DENECOURT, 37 OLDFIELD DRIVE, Heswall	18A St Anne Street Birkenhead	4 BEECH AVENUE, Upton	122 Derby Road Tranmere	BRIGHT SMILES DAY NURSERY, 2 MORPETH ROAD, Hoylake	7 Salacre Terrace Upton	216 GREASBY ROAD, Greasby Frankby and Irby	20 Hope Street New Brighton
Lookers Car Dealers, URMSON ROAD, Liscard	609 Woodchurch Road , Prenton	Land adjacent to 46 GLOVER STREET, Birkenhead	7 Ambleside Avenue Moreton	Orchard Cottage, STATION ROAD, Thurstaston	60 Moorland Road Tranmere	Westways, 16 LINGDALE ROAD, WEST KIRBY, CH48 5DQ	7 Rockville Street Rock Ferry	LAND AT 46 FORD ROAD, Upton	75 Mount Road Tranmere	British Legion Club, PASTURE ROAD, Moreton	2 Rake Lane Liscard	The Blue Anchor, MARKET STREET, Hoylake	13 Wellington Road Oxton	70 SEAVIEW ROAD, Liscard	Gables End Cottage 1A West Close
Land adjacent to 47 WRIGHT STREET, Egremont	42 Hinderton Road , Tranmere	11 MEADWAY, Upton	2A Alpha Drive Rock Ferry	Holmfield, 7 OAKLEA ROAD, Irby	47 Cross Hey Avenue Noctorum	VACANT PLOT BETWEEN 32&42 THURSTASTON ROAD, HESWALL, CH60 6RY	34 Demesne Street Seacombe	Holly Tree House, COLUMN ROAD, Newton	28 Greenville Close Bebington	Ty Gwyn, 3 SANDFIELD PARK, Heswall	193 Pensby Road Heswall	The Forge, LANG LANE SOUTH, West Kirby	32 Demesne Street Seacombe	Land adjacent to Oak Cottage, ST DAVIDS LANE, Claughton	64 Windermere Road Noctorum
21 WEBSTER AVENUE, Egremont	16 Solway Street , Birkenhead	Land adjacent to 16-20 GRANGE ROAD, Heswall	Flat 2 21 Kingsland Road Oxton	90 SIDNEY TERRACE, Tranmere	9 Belmont Road New Brighton	LAND TO THE REAR OF 56 KING STREET, EGREMONT, CH44 8AU	Flat 28, The Grange 506 Old Chester Road Rock Ferry	Dormy, 100 BROOKHURST ROAD, Bromborough	95 Pensby Road Heswall	The Open Arms, BIDSTON AVENUE, Claughton	Flat 9 1 Stanley Road New Ferry	7 LEASOWE ROAD, Wallasey Village	96 Serpentine Road Liscard	Land Between 20 and 22 PARKLANDS DRIVE, Heswall	26 Sherwood Road Meols
The Abbotsford Hotel, NEW CHESTER ROAD, Rock Ferry	153 Paterson Street , Birkenhead	7 WEXFORD CLOSE, Oxton	1 Thorburn Court Thorburn Road New Ferry	Bird In Hand, 25 OAKDALE ROAD, Seacombe	Flat 3 97 Westbourne RAo1ad Birkenhead	Bay View Nursing Home, 69 ALBION STREET, NEW BRIGHTON, CH45 9JG	3 Cedar Street Tranmere	Beacon Tor, VILLAGE ROAD, West Kirby	Flat 2 7 Queens Road Rock Ferry	Newhall B M W, CALDY ROAD, West Kirby	49 Rappart Road Egremont	WHYTETHORNE , 74 CALDY ROAD, Caldy	78A Trafalgar Road Egremont	37 CLIFTON ROAD, Birkenhead and Tranmere	19 Priory Wharf Birkenhead
Grayswood, 89 PIPERS LANE, Heswall	91 Victoria Road , Tranmere	Land adjacent to 2 MOCKBEGGA R WHARF, Wallasey Village	34 Elderwood Road Tranmere	Cedar Cottage, 10 CROFT DRIVE WEST, Caldy	Flat 3 9 Allerton Road Tranmere	4 SPRINGFIELD AVENUE, NEWTON, CH48 9UZ	136A Seabank Road New Brighton	65 BIDSTON ROAD, Oxton	Flat 6 292 Laird Street Birkenhead	Westways, 16 LINGDALE ROAD, West Kirby	29 Wright Street Egremont	24 ACRES ROAD, Bebington	7 Heywood Boulevard Thingwall	12 GRAMMAR SCHOOL LANE, West Kirby and Thurstaston	27 Lyndale Avenue Eastham
244 IRBY ROAD, Irby	7 Oakdale Road , Seacombe	48 MORETON ROAD, Upton	Flat 1 5 Stanley Road New Ferry	3 BRADMAN ROAD, Moreton	596A New Chester Road Rock Ferry	Grange Villa, 1 ROCKY LANE, HESWALL, CH60 0BY	1 Wilton Road Rock Ferry	Nursery and Allotment Gardens, DEE VIEW ROAD, Heswall	2 Brentwood Street Poulton	The Windmill, FOURTH AVENUE, Beechwood	22 Fearnley Road Tranmere	Formerly The Archers, MARK RAKE, Bromborough	65 Grove Road Wallasey Village	Conifers, 24 KYLEMORE DRIVE, Pensby and Thingwall	Flat 1 3 Sandcliffe Road Wallasey Village
Vacant Shop, 582 OLD CHESTER ROAD, Rock Ferry	3 Arnold Street , Liscard	Heathers, 14 GAYTON ROAD, Gayton	1A Yelverton Road Tranmere	Rear of 47/47A MILNER ROAD, Heswall	22 Castle Street Birkenhead	LAND TO THE REAR OF, 22 PRENTON LANE, PRENTON, CH42 9NX	211a Seaview Road Liscard	Amenity Open Space Site 1, New Ferry	23 Birchwood Avenue Birkenhead	9A, 9B, 11A, & 11B WEBSTER AVENUE, Egremont	8 Devon Avenue Liscard	The Co Operative Pharmacy, 20 VILLAGE ROAD, Heswall	2 Charlesville Court Charlesville Oxton	Woodcote, 15 NORTH DRIVE, Heswall	2 Mostyn Street Poulton
Melrose, 90 OLDFIELD ROAD,, Heswall	5 Hill View Drive , Upton	21 SPRINGWOO D WAY, New Ferry	99 Palm Grove Oxton	19 BARNSTON LANE, Moreton	18 Patten Street Birkenhead	The Cygnet, 21 WATSON STREET,	14 St Marks Court Devonshire Road Oxton	Amenity Open Space Site 1, New Ferry	65 Sumner Road Claughton	77 PIPERS LANE, Heswall	34 Westbourne Road Birkenhead	THE GEORGE 57 VILLAGE ROAD, Road	74 Davenham Avenue Oxton	Land south west of Grangewood,	4 Bower House Manorside Close Upton

\GLOBALEUROPE\MANCHESTER\JOBS\270000\270539-00 WIRRAL PLANNING POLICY SUPPORT\03 EMPTY HOMES\TASK 2REPORT\TASK 2 REPORT DRAFT FOR ISSUE WITH APPENDICES ISSUE DOCX

Name Ar Quidford SAB Ascord QLQUY 6 Wheefedd, SS 3 Games QHADON 25 Games 26	Woodland Hey, 463 TELEGRAPH ROAD, Caldy	2 Solway Street , Birkenhead	10 THE RIDGE, Heswall	51 Lymington Road Liscard	Willow Cottage, BANKS ROAD, Heswall	61 Bridle Road Eastham	BIRKENHEAD, CH41 3JU Amenity Open Space, BECKWITH STREET, BIRKENHEAD	13 Cecil Road Liscard	Alexander Hall, ROCKY LANE, Heswall	7 Mather Road Oxton	43 OVERCHURCH ROAD, Upton	4 Riversdale Court Meols Drive West Kirby	LAND AT CORNER OF DOULTON CLOSE & FOURTH AVENUE,	2 Ro
12 BoutonaTabot RidgeFiel 51 Pie 512Makes25 WertTrammereRoosleeStartStarten25 CHURH8.38.38.4	59 THURSTASTO	Street ,		Road Rock	ROAD, West	Melloncroft	BARNSTON ROAD, BARNSTON,	Road	CORNER OF BEECHWOOD DRIVE AND FENDER WAY,	Road	LANE,	Road New	CORNER OF DENSTON CLOSE & FOURTH AVENUE,	Q Ro
PoultonRoad TrannereEat FireAnce TrannereDrive, Moral, CHA BirkenheadPark Road Norral, CHA BirkenheadPark Road Norral, CHA BirkenheadPark Road Norral, CHA BirkenheadPark Road Norral, CHA BirkenheadPark Road BirkenheadPark Road Birkenhead<		Avenue ,		7A Fairclough		Forest Road	Service Centre, URMSON ROAD, LISCARD, CH45	Street	Tranmere United Reformed Church, OLD CHESTER ROAD,	Roselee Court New Chester RoaAd1 Rock		Street	25 CHURCH ROAD, West	Ro
Birkenhead Ferry Leasowe BRIGHTON, CHAS SBG Egremont 26 Orchard 17B Beresford ISMAY DRIVE, Road, Liscard 16 Orchard Flat 2 108 2 Alpha Drive 20 Pool Bank Holly Tree 34 Parkstone ismailerton Road, Sicsard Moreton 7B Beresford ISMAY DRIVE, Egremont 15 Victoria Rock Ferry Port Sunight Holly Tree 34 Parkstone ismailerton Flat 4 19 ismailerton Road Road 7 Road 7 Road 7 Road Road ismailerton ismailerton Road ismailerton Road ismailerton ismailerton ismailerton ismailerton ismailerton Road ismailerton ismailerton </td <td></td> <td>, Poulton</td> <td></td> <td>Road Tranmere</td> <td></td> <td>East Birkenhead</td> <td>Drive, Moreton Wirral, CH46 0QY</td> <td>Park Road SoAu1th Birkenhead 5 Kinglake</td> <td>38 THURSTASTON</td> <td></td> <td></td> <td>Street</td> <td>THURSTASTON</td> <td></td>		, Poulton		Road Tranmere		East Birkenhead	Drive, Moreton Wirral, CH46 0QY	Park Road SoAu1th Birkenhead 5 Kinglake	38 THURSTASTON			Street	THURSTASTON	
VictoriaRockFerryPort SunlightHouse, COLUMNRoadFlat 4 19Road, NewBrightonROAD,TranmereMillhouse, 79KingslandS4 Moorland7Brighton10 ShepherdHome FarmCar Park,10 SeymourDashal1RoadRoad110 ShepherdGreasbyCar Park,10 SeymourDastonTranmereFlat 2.3MiddlewoodClose16 Mill LaneKextStreetFlat 2.3Flat 2.3NoctorumGreasbyGreasbyROAD, OXTONTranmereFlat 2.3StreetNoctorumGreasbyGreasbyROAD, OXTONTranmereFlat 2.3StreetNoctorumGreasbyGreasbyROAD, OXTONTranmereFlat 2.3StreetNoctorumFerryJa WinstanleyNe Paddock,49StreetStreetStreetNoctorumStave Ferry9 WinstanleyNe Paddock,49StreetStreetStreetROAD, LiscardWoodburchFerryLANE, OXTON,RoadDealers,62 Westbank83 Hinderton42ClaughtonFerryLANE, OXTON,RoadDealers,62 Westbank83 Hinderton42Flat 2.32 ElmThird FloorZ5 lvydaleWoodbine5 HartismereLand at CHURCHTranmereTranmereKingsingFlat 2.32 ElmThird FloorZ5 lvydaleKoadineStavetStreetStreetStreetStreetStreetGrove,Fla							BRIGHTON,		18 Rullerton	Road				
MiddlewoodClose16 Mill Lan GreasbyHEATHFIELD GreasbyStreetNoctorumGreasbyGreasbyNOAD, OXTONTranmereFlat 2 26Road,FartyFartyFartyStreetStreetStreetNoctorumFartyFartyFartyStreetStreetStreetNoctorumFartyFartyFartyStreetStreetStreetNoctorumFartyFartyFartyStreetStreetStreetStreetFartyFartyFartyStreetStreetStreetClose,Road NewNoctorumVoctorUMWethersfiedCokers CarStreetClose,Road NewRoad NewNOCTORUMWethersfiedLookers CarStreetClose,FerryFerryLANE, OXTON,RoadRoadRoadRoadRoadFlat 2 32 ElmThird FloorSt VydaleWoodbineSt HartismereLand at CHURCHTranmereTranmereStreetGrove,Flat 24RoadCottage,RoadRoAD,StreetFerryLANE, OXTON,StreetStreetStreetFerryStreetStreetFerryLANE, OXTON,Street </td <td></td> <td>Victoria Road, New</td> <td></td> <td>•</td> <td></td> <td></td> <td>House, COLUMN ROAD, NEWTON, CH48</td> <td>Road</td> <td>MILLHOUSE</td> <td>Kingsland RoaAd1</td> <td></td> <td>Road</td> <td></td> <td>Ro</td>		Victoria Road, New		•			House, COLUMN ROAD, NEWTON, CH48	Road	MILLHOUSE	Kingsland RoaAd1		Road		Ro
Noctorum5 ChevertonRudgrave4 Augrave4 Augrave		Middlewood Noctorum		Close		16 Mill Lane	HEATHFIELD	Street						
Close , ClaughtonRoad NewRoad NewRoad NewNOCTORUMWethersfieldLookers CarClaughtonFerryLANE, OXTON, CH43 9TZRoadDealers, CH43 9TZ62 Westbank83 Hinderton47MoctorumURMSON ROAD, LiscardRoadRoadRoadRoadRoadRoadFlat 2 32 ElmThird Floor25 lvydaleWoodbine5 HartismereLand at CHURCHTranmereTranmereGrove, Grove, TranmereFlat 24RoadCottage, TranmereRoadROAD,		Noctorum								Close		Rudgrave Square		Dı
Grove,Flat 24RoadCottage,RoadROAD,TranmereHamiltonTranmereHOLMSIDESeacombeSEYMOURSquareLANE, OXTON,STREET &12 St MarksBirkenheadCH43 2NLTHOMPSONCourt5STREET,Devonshire4 SycamoreCourt		Close ,		Road New		Road New	NOCTORUM LANE, OXTON,	Wethersfield Road	Dealers, URMSON ROAD,	Road		Road		Ro
Birkenhead CH43 2NL THOMPSON Court 5 STREET, Devonshire 4 Sycamore Court		Grove,		Flat 24 Hamilton		Road	Cottage, HOLMSIDE	Road	ROAD, SEYMOUR	12 St Marks				
				•					THOMPSON STREET,	Court Devonshire				Co

\GLOBAL\EUROPEMANCHESTERJOBS\270000\270539-00 WIRRAL PLANNING POLICY SUPPORT\03 EMPTY HOMES\TASK 2REPORT\TASK 2 REPORT DRAFT FOR ISSUE WITH APPENDICES ISSUE DOCX

2 St Johns Road Eastham	6 ANTHONYS WAY, Heswall 2 DONNE AVENUE, Clatterbridge	Flat B 46 Waterloo Road New Brighton
76 East Float Quay Dock Road Seacombe	45 GRANGE CROSS LANE, West Kirby and Thurstaston	3 Hornby Court Croft Avenue
87 Prenton Road East Tranmere	3 HILLSIDE ROAD, West Kirby and Thurstaston	18 Hillcroft Road Poulton
113 Market Street Hoylake 11A Grosvenor Street Liscard	Land adj 71 DAWSTONE ROAD, Heswall Arrowecroft, 79 THINGWALL ROAD EAST, Pensby and Thingwall	3 Spurstow Close Oxton 52 Parkside Road Tranmere
7 Palatine Road Seacombe	11 HEYGARTH ROAD, Eastham Stonehill, Lower Garden at 3 Portland	250 Bedford Road Rock Ferry
41 Macdona Drive West Kirby	Street and Pilots Way, New Brighton St Nicholas Vicarage, 22	18 Ascot Drive Bebington
47 Albemarle Road Seacombe	GROVELAND ROAD, Wallasey	94 Maybank Road Tranmere

5 Lambeth	29 & 31	21 Larch
Court Queens	NORWICH	Road
Road Hoylake	DRIVE, Upton	Tranmere

27 Brackendale New Hey	40 Liscard Road Egremont	9 Arrowe Avenue Moreton	Land to the rear of 1-4 MILL ROAD,	10 Allerton Grove Tranmere	LAND AT	14 Compass	28 Demesne
Road, Woodchurch 48 Clover Drive , Bidston	21 Napier Road New Ferry	24 Lucerne Road Seacombe	THINGWALL Land adjacent to 11 South Drive, UPTON, CH49	54 Poulton Road Seacombe	HAZELDENE WAY, Thingwall Bromborough Paint and Building	Court North Drive	Street Seacombe
			6LF		Supplies, Harrisons Yard, BRIDLE ROAD, Eastham	2 Woodhey Road Higher Bebington	9 Albemarle Road Seacombe
8 Woodburn Drive , Gayton	7 Dee View Road Heswall	523 Price Street Birkenhead	LAND TO THE REAR OF 48 MORETON ROAD, UPTON, CH49 4NS	1 Castleway North Leasowe	Land adjacent to 60 FENDER VIEW ROAD, Moreton	23 Hamlet Road Liscard	Flat 68 Oxton Road Birkenhead
15 Mulberry Road , Rock Ferry	Flat 1 56-58 Market StrAee1t Birkenhead	7 Liege House Manorside Close Upton	38 FORD ROAD, UPTON, CH49 OTF	7 The Creek Wallasey Village	Car Park, SOUTH VIEW,	6 Molyneux Drive New	17 The Woodlands
39 Howson Street , Rock Ferry	19 Hampden Road Tranmere	4 Carrow Close Moreton	1 TOLEMAN AVENUE, BEBINGTON, CH63 7QA	3 Rosedale Road Tranmere	Bromborough	Brighton	Upton
					Green Gables, 7 RIVERBANK ROAD, Heswall	5 Grange Place Birkenhead	54 Harrowby Road Tranmere
27 Onslow Road , New Ferry	50 Craven Street Birkenhead	Flat 2, 123 - 125 Grange Road Birkenhead	INGLEBOROUGH ROAD, TRANMERE, CH42 6RD	46 Patricia Avenue Bidston	THE MUSHROOM FARM GRANGE OLD ROAD, Wort Kirku	73 Cliff Road	2 Prices Lane
575 Price Street , Birkenhead	14 King Street Egremont	Ground Floor Flat 7 Lincoln Drive Egremont	1A GRANGE ROAD, WEST KIRBY, CH48 4DY	120 Elmswood Road Tranmere	West Kirby Land opposite 2 The Stables, Manor Drive Upton, Upton	Liscard 7 The Summit Liscard	Oxton 100 Kings Road Higher Bebington
Flat 3 631 Borough Road, Oxton	Flat 14 140 Reeds Lane Leasowe	Flat 5 123 - 125 Grange Road West	The Chase, NOCTORUM ROAD, NOCTORUM, CH43 9UQ	4 Harrowby Road South Tranmere	Land opposite 2 The Stables, Manor Drive, Upton	97 Fishers Lane Pensby	Flat 5 12 Alexandra Road Birkenhead
1 Highfield Grove , Rock Ferry	1 Graham Road West Kirby	20 Whitfield Street Tranmere	Beech House, NOCTORUM ROAD, NOCTORUM, CH43 9UG	2 Valerian Road Claughton	Westward, 54 MORETON ROAD, Upton	79 Victoria Road Tranmere	36 Curlender Close Bidston
Flat 1 83 Egerton Street, New Brighton	Flat 1 69 Poulton Road Seacombe	3 Sandringham Close New Ferry	124 VICTORIA ROAD, NEW BRIGHTON, CH45 9LD	42 Exeter Road Liscard	1 CASTLE DRIVE, HESWALL, Heswall	62 Brassey Street Birkenhead	26 Mount Grove Oxton

17 Whiteside Close Upton	Colvend, Meols Parade, Hoylake and Meols 8 NETHERTON ROAD, Moreton West and	8 Legh Road New Ferry
37 Walker Street Hoylake	Saughall Massie	1 Daventree Road Liscard
17B Park Road West Kirby 3 Fieldway Higher Bebington	1-7 LEASOWE ROAD, Wallasey Elrig, 27 MOUNT ROAD, West Kirby and Thurstaston EMBEES SHOWROOM S AND YARD, 31-41 MOUNT PLEASANT	100 Harrowby Road Tranmere 149 Cleveland Street Birkenhead
21 Stevenson Drive Spital	ROAD, New Brighton	Road Tranmere
84 Parkside Road Tranmere 26 Bayswater Road Wallasey	98 UPTON ROAD, Claughton Land adj, 13 ELM TERRACE, Hoylake and	12 Wheatland Lane Seacombe 16 Rose Mount Park Rose Mount
Village 9 Albert Road Oxton	Meols Intabene Manor, 170 UPTON ROAD, Bidston and St James	ClosAe1 12 Beverley Road New Ferry
3 Heather Brow Claughton	Westgate, NOCTORUM LANE, Claughton Ha	Flat 2 10 Westbourne RAo1ad West Kirby
4 Alwyn Gardens Moreton	Pennyfield, NOCTORUM LANE, Claughton	7 Jarrow Close Oxton

4 Wellington Road , Oxton	553 New Chester Road Rock Ferry	160 Belvidere Road Liscard	Charnwood Residential Home, 68 BIDSTON ROAD, OXTON, CH43	19 Lingham Lane Moreton	The Haven, BLAKELEY ROAD, Raby	Ground Floor Flat, 165 Poulton	17 Elmtree Court Birkenhead
82 Wheatland Lane , Seacombe	96 Hillburn Drive Bidston	23 Larchwood Drive Higher Bebington	6UW Garden north of 2 OAKLEA ROAD, IRBY, CH61 3US	54 Fender View Road Moreton	Mere	RPoauditon	Road Hoylake
					133 KINGS DRIVE, Irby	49 Storeton Road Oxton	54 Fairbrook Drive Bidston
377-385 Borough Road (379) , Oxton	48 Shore Drive New Ferry	9 Walby Close Woodchurch	Land at Corner of King Street and Church Street, KING STREET,	39 Bennetts Hill Oxton		22 Harland	
15 Curlender Close ,	Flat 14 Rosscourt	101 Beaconsfield	EGREMONT, CH44 8HF Car Park, STRINGHEY	6 Victoria Parade New	12 BRADMAN ROAD, Moreton	Road Tranmere	39 Manor Road Liscard
Bidston	View Rock Park	Road New Ferry	ROAD, EGREMONT	Brighton	3 GRAMMAR SCHOOL LANE, Newton	9 Paterson Street Birkenhead	67 The Dell Rock Ferry
298 Old Chester Road , Rock Ferry	Flat 7 4 Devonshire PlaAc1e Oxton	The Jade Garden 75 Market Street Hoylake	Prenton Day Centre, 227 PRENTON HALL ROAD, PRENTON, CH43	28 Buxton Road Rock Ferry	Land South of ,		
			3AG		6 CENTRAL AVENUE, Bromborough	56 Craven Street Birkenhead	73 Seymour Street Tranmere
33 Parkside Road , Tranmere	First Floor Flat 6 King Street Egremont	40 Stuart Avenue Moreton	Prenton Day Centre, 227 PRENTON HALL ROAD,	140 Ganneys Meadow Road Woodchurch		55 Rodney	
			PRENTON, CH43 3AG		8 OLD MEADOW ROAD, Pensby	Street Tranmere	24a Hoylake Road Bidston
41 Howson Street , Rock Ferry	Flat 6 5 Stanley Road New Ferry	36 Kingsville Road Higher Bebington	Melrose & Thornridge Heights STAVORDALE	1 Clydesdale Road Egremont			
			ROAD, MORETON, CH46 9PG		Sonning, 75 OLDFIELD DRIVE, Heswall	40 Lucerne Road Seacombe	3 Patten Street Birkenhead
21 Rodney Street , Tranmere	28 Craven Street Birkenhead	5 Dee View Road Heswall	Vacant Building, 58 ALBION STREET, NEW BRIGHTON,	Flat 15, Wepre Court 43778 Caroline	LAND ADJACENT TO 91 THE		50 Frodsham
29 Hampden	56 Fairway	70	CH45 9JH 837-839	PlaAc1e Oxton 7 Warrender	MEADOW, Woodchurch	29 Woodville Road Oxton	Street Tranmere
Road , Tranmere	North Bromboroug h	Woodchurch Road Oxton	CORPORATION ROAD, BIRKENHEAD	Drive Birkenhead	Springfield, 34 GORSE LANE, Newton	17 Wellesley Road Liscard	8 Snowden Road Moreton
377-385 Borough	89 Harrowby Road Tranmere	17 Oakridge Road	1A EATON ROAD, WEST KIRBY, CH48 3HE	39 Wentworth	7 HOPFIELD ROAD, Moreton	87 The Woodlands Tranmere	89 Harrowby Road Tranmere

\GLOBALEUROPE\MANCHESTER\JOBS\270000\270539-00 WIRRAL PLANNING POLICY SUPPORT\03 EMPTY HOMES\TASK 2REPORT\TASK 2 REPORT DRAFT FOR ISSUE WITH APPENDICES ISSUE DOCX

2 Parkside Road Tranmere 10 Grenville Drive Pensby	Glenbank, 12 MILL HILL ROAD, Greasby Frankby and Irby Land at corner of New Hey Road and Ferny Brow Road, Upton	35 Wycliffe Street Rock Ferry Flat 2 3 Sandcliffe Road Wallasey Village
27 Cheverton Close Woodchurch	Land at 26 CORNELIUS DRIVE, Pensby and Thingwall rear of 89 RIDGEMERE	29 Mulberry Road Rock Ferry
9 Norman Road Seacombe	ROAD, Pensby and Thingwall Land Adjacent to St Peters CE Primary School,	27 Station Road Liscard
4 Falkland Street Birkenhead	Thurstaston Road, Heswall	11 Grove Road Hoylake
Flat 66 New Chester AR1oad New Ferry	2 EDINBURGH DRIVE, Prenton	123 Prenton Village Road Prenton
25 Victoria Road Tranmere	Wreckers Cottage, 115 MARKET STREET, Hoylake and Meols	90A Wallasey Village Wallasey Village
16 Ash Grove New Brighton 4 Violet Road Claughton	4 HOPFIELD ROAD , Leasowe and Moreton East SANDHEY ROAD , Hoylake and Meols	4 Birket Close Leasowe 11 Yew Tree Close Woodchurch
24 Harcourt Avenue Seacombe		Flat 34 Balls Road Oxton

Seacombe

Road (385) , Oxton		Bromboroug h		Avenue New Brighton			
23 Valentia	11 Mulberry	6 Harrowby	Land Adjacent to	20 Lancelyn			
Road ,	Road Rock	Road	13 New Chester	Court			
Hoylake	Ferry	Egremont	Road, New	Mobberley	Brackenwood,	21 Falkland	28 Newling
noyake	i city	Laremont	Ferry,Wirral,	Way Spital	COLUMN ROAD,	Street	Street
			CH62 1DG	ira, opiai	Newton	Birkenhead	Birkenhead
Flat 1 19	33 Paignton	81 Easton	Greenheys	23 Rappart		2	2
Westbank	Road	Road New	Nursery, 41	Road			
Road,	Wallasey	Ferry	THURSTASTON	Egremont	Land Adjacent	49 Shamrock	10 Melbourne
Tranmere	Village		ROAD, IRBY,	0	to 9 Acton Lane,	Road	Street New
	C C		CH61 0HF		Saughall Massie	Claughton	Brighton
14 Ascot	Flat 5 5	28 St James	LAND ADJACENT	Jay Myers 15	-	-	-
Grove ,	Stanley Road	Road New	TO 123	Larch Road			
Bebington	New Ferry	Brighton	LIVINGSTONE	Tranmere			Flat 2 12
			STREET,		Ronald Dene, 16	28 Croxteth	Alexandra
			BIRKENHEAD,		CROFT LANE,	Avenue	Road
			CH41 4HQ		Bromborough	Liscard	Birkenhead
58 King	Flat 3 5	6 Wheatland	Land Adjacent to	Flat 4 38			
Street ,	Stanley Road	Lane	Winkie Wood,	Kingsland			
Egremont	New Ferry	Seacombe	11 MILL ROAD,	RoaAd1	Little Orchard,		270 Claughton
			BROMBOROUG	Oxton	HILL TOP LANE,	85 Beresford	Road
			H, CH62 2BE		Gayton	Road Oxton	Birkenhead
200	Flat 3 10	6 Wilton	38	9 Lowwood			
Cleveland	Rock Lane	Road Rock	THURSTASTON	Road		40 L - ind	
Street,	West Rock	Ferry	ROAD, IRBY,	Tranmere		40 Laird	21 Ambleside
Birkenhead	Ferry		CH61 OHF		2 OAKLANDS	Street	Close
45 Sherlock	551 New	28 Water	The Nage Head	0 Pinon	DRIVE, Heswall	Birkenhead	Thingwall
	Chester Road	Street	The Nags Head, RAKE LANE,	9 Ripon	Land North	Bedsit 1 40	Top Flat 8
Lane , Poulton	Rock Ferry	Birkenhead	NEW BRIGHTON,	Street Tranmere	West to 1 THE	Laird Street	Silverdale
Foulton	NockTerry	Dirkenneau	CH45 1JP	Indifficie	KNAP, Gayton	Birkenhead	Road Oxton
Railway 67	547 New	Flat 5 38	Treetops,	24 Glover	Kin , Guyton	birkeimeud	Nodu Oxton
St Pauls	Chester Road	Kingsland	CHURCH ROAD,	Street Oxton			
Road, Rock	Rock Ferry	RoaAd1	THORNTON		Gayton House,	Bedsit 2 40	32 Cavendish
Ferry		Oxton	HOUGH, CH63		46 WELL LANE,	Laird Street	Drive Rock
			1JN		Gayton	Birkenhead	Ferry
105C Church	21 Bethany	3 Perrin	42 SPARKS	119 Manor			
Road,	Court Moss	Road	LANE,	Road Liscard	LAND ADJACENT	6 Sycamore	41 Groveland
Tranmere	Hey Spital	Wallasey	THINGWALL,		TO 3 MORPETH	Road	Avenue
		Village	CH61 7XG		ROAD, Hoylake	Tranmere	Hoylake
54 Poulton	541 New	9 Gorsebank	48 MILLHOUSE	41 Mossley	Land Adjacent		
Road,	Chester Road	Street	LANE,	Road	to 20 & 24		
Seacombe	Rock Ferry	Poulton	MORETON,	Tranmere	LUDLOW		6A Grange
			CH46 6HN		GROVE,	Flat 1 Cygnet Court Watson	Mount
					Bromborough	Street Birkenhead	Birkenhead
72 Craven	Flat 1 176	25 South	1 Mere	4 Rudgrave			
Street,	Poulton	Parade West	Cottages, MERE	Place			
Birkenhead	RoaAd1	Kirby	FARM ROAD,	Egremont	Broomlands, 38		27 Harrowby
	Poulton		OXTON, CH43		VYNER ROAD	Flat 2 Cygnet Court Watson	Road
18 Armula	66 Singleton	30 Poole	9TX Brown Cow 47	16 Exeter	SOUTH, Bidston	Street Birkenhead	Tranmere
48 Argyle Street South	66 Singleton Avenue	Road	Brown Cow, 47 BROMBOROUG	Road Liscard	Farm Cottage,		
, Tranmere	Prenton	Egremont	H ROAD,		33 DOWNHAM		Middle Flat 9
, mannere	enton	-Bremont	BEBINGTON,		ROAD NORTH,	Flat 3 Cygnet Court Watson	Eaton Road
			CH63 7RD		Heswall	Street Birkenhead	Birkenhead

VIGLOBALLEUROPEMANCHESTERJOBS/270000/270539-00 WIRRAL PLANNING POLICY SUPPORTIO3 EMPTY HOMES/ITASK 2 REPORT/TASK 2 REPORT DRAFT FOR ISSUE WITH APPENDICES ISSUE DOCX

Empty Homes Task 2 Report

42 Grassville Road Tranmere

8 Wrenbury Close Prenton

19 Thornton Street Birkenhead

5 Barker Road Irby

Wyle Cop 126 Caldy Road Caldy

Newholme 33 Thurstaston RAo1ad Irby

Flat C 70 Balls Road Oxton

57A Osmaston Road Prenton

14 Cecil Road New Ferry

21 Seaton Road Tranmere

1 Paterson Street Birkenhead 8 Kingsdown Street Tranmere

4 Harland Road Tranmere

Flat 1 225 Seaview RoaAd1 Liscard

Flat 5 110 Egerton Park Rock Ferry Flat 12 Bebington RoAad1 Tranmere CH42 6PU

48 Portland Street Birkenhead

Flat C 46 Waterloo RoaAd1 New Brighton

34 Waterloo Road New Brighton

6 Ingleby Road Liscard

43 Frodsham Street Tranmere

14 Rathmore Close Oxton

30 Argyle Street South , Tranmere	63 Whetstone Lane Tranmere	30 Clifton Road Tranmere	Morgen, NOCTORUM ROAD, NOCTORUM, CH43 9UG	Flat 11 Somerset House New Chester RoaAd1 Rock	Hillside, SANDY LANE NORTH,	Flat 4 Cygnet Court Watson	20 Easton Road New
441 Old Chester Road , Rock Ferry	549 New Chester Road Rock Ferry	18 Nicola Court Penkett Road Liscard	Punch Bowl Inn, 77 MARKET STREET, HOYLAKE, CH47	Ferry Flat 12 Somerset House New Chester	Irby St Lukes Tennis	Street Birkenhead	Ferry 58 Bedford
			2BH	RoaAd1 Rock Ferry	Club, CHARLES ROAD, Hoylake	Flat 5 Cygnet Court Watson Street Birkenhead	Drive Rock Ferry
48 Hinderton	29 Allerton Road	31 Northbrook	Milners Bar &	50 Malvern Road			
Road , Tranmere	Tranmere	Road	Restaurant, 59 MILNER ROAD,	Wallasey	Foxearth, ST		10 Bramble
nammere	Tannere	Poulton	HESWALL, CH60 5RU	Village	DAVIDS LANE, Noctorum	Flat 6 Cygnet Court Watson Street Birkenhead	Avenue Claughton
127 Seaview	53 Chesnut	33 Sunfield	Land to the rear	4 Withington			
Road ,	Grove	Road	of 24 PINE	Road			
Liscard	Tranmere	Moreton	WALKS, PRENTON, CH42	Poulton	Heathercroft, 4 HINDERTON	Flat 7 Cygnet Court Watson	13 Percy Road
			8NE		DRIVE, Gayton	Street Birkenhead	Seacombe
62	70 Holt Road	114	Land adjacent to	Flat 214	,,		
Brackendale	Tranmere	Harrowby	Rivermead,	Bebington			
New Hey		Road	STRATHEARN	RAod Rock			
Road,		Tranmere	ROAD, GAYTON,	Ferry	78 DAWSTONE	Flat 8 Cygnet Court Watson	Rooklands Thornton Common
Woodchurch	02 Duchanan	10 The	CH60 8PT	22 1 1	ROAD, Gayton	Street Birkenhead	Road Thornton Hough
103A Church Road ,	82 Buchanan Road	12 The Beeches	21 THE RAKE, BROMBOROUG	33 Upper Brassey			
Tranmere	Egremont	Highfield	H, CH62 7AE	Street	Brickfield Farm,		
Trainiere	Egement	South Rock Ferry		Birkenhead	Station Road, Storeton	Flat 9 Cygnet Court Watson Street Birkenhead	24 Lea Road Egremont
Flat 3 34	18	Flat 4 7	FORMER	Flat 2 70			0
King Street,	Holmwood	Salisbury	VICTORIA	Park Road	MARLFIELD		
Egremont	Avenue	Road New	HOTEL, VICTORIA	SoAu1th	COTTAGE, 4		
54.0.0.00	Thingwall	Brighton	ROAD, NEW BRIGHTON	Birkenhead	MARLFIELD LANE, Pensby	Flat 10 Cygnet Court Watson Street Birkenhead	6 Well Lane Rock Ferry
54 Holt Hill , Tranmere	543 New Chester Road	42 Port Causeway	Lock Up Garages	19 Pelham Road Liscard	land adjacent to		First Floor Flat
Traimere	Rock Ferry	Bromboroug	(6), WHITFIELD STREET,	KUdu LISCalu	High Lawn, 24 BIRCH ROAD,	Flat 11 Cygnet Court Watson	8 Sefton Road
	Rockreity	h	TRANMERE		Bebington	Street Birkenhead	New Ferry
20 Barncroft	545 New	35	Woodland Hey,	30 Clee Hill	0		,
Latchwood	Chester Road	Greenwood	463 TELEGRAPH	Road	29 THORNTON		20
Close,	Rock Ferry	Lane	ROAD, CALDY,	Prenton	CRESCENT,	Flat 12 Cygnet Court Watson	Knaresboroug
Pensby		Egremont	CH48 1NY		Gayton	Street Birkenhead	h Road Liscard
92B Market Street ,	8 St Marys Street	Flat 9 1 Demesne	Honister, RABY DRIVE, RABY	49 Newling Street	1 DARMONDS		4a Shrewsbury
Hoylake	Liscard	StreeAt1	MERE, CH63	Birkenhead	GREEN, West	Flat 14 Cygnet Court Watson	Road West
noyiane	Listara	Seacombe	0NQ	Birkerineuu	Kirby	Street Birkenhead	Kirby
80	Flat 3 32 Elm	Flat 8 1	St Winifreds	Flat 8 Royal	,		
Shrewsbury	Grove	Demesne	Church Of	Court Rock			
Road,	Tranmere	StreeAt1	Wales,	Lane West			
Oxton		Seacombe	WESTBOURNE	Rock Ferry	Abbeystead, 23	Flat 15 Overat Count Water	37 Rudgrave
			ROAD, BIRKENHEAD		ABBEY ROAD, West Kirby	Flat 15 Cygnet Court Watson Street Birkenhead	Square Egremont
34 Buxton	33 Mount	Flat 7 1	Land Adjacent to	1B Britannia	St Minver,	37 Ackers	-Bremont
Road , Rock	Grove Oxton	Demesne	16-20 GRANGE	Road Liscard	GREENFIELD	Road	13 Picton
Ferry			ROAD,		LANE, Heswall	Woodchurch	Close Oxton

\GLOBALEUROPE\MANCHESTERJOBS\270000\270539-00 WIRAL PLANNING POLICY SUPPORT\03 EMPTY HOMES\TASK 2REPORT\TASK 2 REPORT DRAFT FOR ISSUE WITH APPENDICES ISSUE DOCX

Empty Homes Task 2 Report

4 Cambridge Road Prenton

14 The Beeches Highfield South Rock Ferry

81 Aspinall Street Birkenhead

96 Kingsway Liscard

76 Rodney Street Tranmere

5 Walsingham Court Liscard Road Egremont

20 Leasowe Road Wallasey Village 4 Walsingham Court Liscard Road Egremont 7 Walsingham Court Liscard 8 Walsingham Court Liscard Road Egremont

65 Lea Road Egremont

5 Haddon Drive Pensby 6 The Anzacs New Ferry

Flat 2 70 Banks Road West

15 Tennyson Avenue Rock Ferry

Bracken House 63 Caldy Road Caldy

288 Poulton Road Poulton

Flat 12 Royal Court Rock Lane West

3 Hawthorne Cottages Dee View Road

72 Earlston Road Liscard

39 Highfield South Rock Ferry

77 Egerton Street New Brighton

12 Cholsey Close Upton

Flat 3 3 Mount

		StreeAt1 Seacombe	HESWALL, CH60 7RZ				
10 Olive	36 Patten	Flat 6 1	2 CLAUGHTON	34 Millhouse			
Mount ,	Street	Demesne	GREEN, OXTON,	Close	Dunard, 10	58 Laird	100 Willmer
Tranmere	Birkenhead	StreeAt1 Seacombe	CH43 1YA	Moreton	VYNER ROAD SOUTH, Bidston	Street Birkenhead	Road Tranmere
Middle Flat	18 Craven	Flat 5 1	10 THE RIDGE,	152 Argyle			
671 Borough	Street	Demesne	HESWALL, CH60	Street South	Dunard, 10	Bedsit 3 40	364 Laird
Road,	Birkenhead	StreeAt1	6SP	Tranmere	VYNER ROAD	Laird Street	Street
Tranmere		Seacombe			SOUTH, Bidston	Birkenhead	Birkenhead
26 Paterson	32 Stanley	Flat 4 1	Land opposite	92 Harrowby	Land at		
Street ,	Road New	Demesne	29 DEVONSHIRE	Road	Springbank,	Flat 2 The	
Birkenhead	Ferry	StreeAt1 Seacombe	ROAD, WEST KIRBY, CH48 7HR	Tranmere	FRANKBY STILES, Frankby	Village Bebington	31 Challis Street Bidston
34 Vincent Naughton Court		Flat 3 1	Belvidere, 2	1B			
Rodney Street, Tranmere	Street	Demesne	SANDFIELD	Addington		58 Norman	
	Birkenhead	StreeAt1	PARK, HESWALL,	Street	296 TELEGRAPH	Street	9 Larch Road
		Seacombe	CH60 9HX	Seacombe	ROAD, Heswall	Birkenhead	Tranmere
25 Ilchester	44 Worcester	Kilburn	Land adjacent to	31 Tancred			
Road,	Road Bidston	House 33	The Shieling, 60	Road Liscard			
Seacombe		Penkett	PIPERS LANE,		Unused Land,	324 Park	
		Road Liscard	HESWALL, CH60		PARK STREET,	Road North	11 Percy Road
			9HN		Birkenhead	Birkenhead	Seacombe
53 Liscard	Flat 1 10	168 Rodney	High Hedges, 18	157a Laird			
Road,	Rock Lane	Street	SEVEN ACRES	Street			
Egremont	West Rock	Tranmere	LANE,	Birkenhead		420 M/th	19 Napier
	Ferry		THINGWALL,		8 GREEN LANE,	139 Withens	Road New
2 Warrington	84 Curzon	Flat 1 33	CH61 7XY	41 Mount	Wallasey Village Land to the rear	Lane Liscard	Ferry
3 Warrington	8A Curzon Road	Penkett	Willow Cottage,	41 Mount			
Street , Tranmara	Hoylake	Road Liscard	BANKS ROAD, HESWALL, CH60	Road	of 87 & 89 SANDHAM	69 Oakdale	168a Borough
Tranmere	Hoylake	RUdu LISCALU	9JS	Tranmere	GROVE,	Avenue	Road
			515		Barnston	Seacombe	Seacombe
32 Parkside	Flat 1 72	Flat 2 33	63 ACRE LANE,	8 Manor	Damiston	6 The	Seacombe
Road ,	Park Road	Penkett	BROMBOROUG	Road Liscard	LAND AT	Beeches	
Tranmere	South	Road Liscard	Н		BIDSTON	Highfield	10 Dundonald
	Birkenhead				VILLAGE ROAD,	South Rock	Street
					Bidston	Ferry	Birkenhead
Flat 1 13	23 Gulls Way	18 Thingwall	Citizens Advice	12 Gresford			
Queens	Heswall	Drive Irby	Bureau, 1-3	Avenue	LAND AT		
Road, Rock			ACACIA GROVE,	Newton	WEBSTER	35 Wakefield	
Ferry			WEST KIRBY,		AVENUE,	Drive	9 Percy Road
			CH48 4DD		Egremont	Leasowe	Seacombe
Flat 3 38	14 Heathfield	28 The	5 VILLAGE	Flat 7			
Kingsland	Road Oxton	Summit	ROAD, OXTON,	Regency			
Road,		Liscard	CH43 5SR	Court Rock	CAR PARK,	40 Newling	Hamelin 7
Oxton				Lane West	SLATEY ROAD,	Street	Pipers Lane
				Rock Ferry	Oxton	Birkenhead	Heswall
51 A Column	Flat 1 9	2 Mount	60 SANDY LANE,	22 St Marks			
Road,	Allerton	Grove Oxton	WEST KIRBY,	Court			
Newton	Road		CH48 3JA	Devonshire	Rock Bottom,	24 Newling	Flat 70
	Tranmere			Road Oxton	KINGS DRIVE,	Street	Martins Lane
					Caldy	Birkenhead	Liscard
55 Albemarle	Flat 8 4	27 Westdale	Care	39 Maybank			
Road,	Devonshire	Road Rock	Launderette,	Road	LAND ADJACENT		
Seacombe	Place Oxton	Ferry	125-127	Tranmere	TO 411A OLD		14 Cavendish
			NORMAN		CHESTER ROAD,	Flat 5 Toronto Court Toronto	Street
			STREET,		Rock Ferry	Mews Seacombe	Birkenhead

\GLOBALEUROPE\MANCHESTERJOBS\270000\270539-00 WIRRAL PLANNING POLICY SUPPORT\03 EMPTY HOMES\TASK 2REPORT\TASK 2 REPORT DRAFT FOR ISSUE WITH APPENDICES ISSUE DOCX

PleasanAt 1Road New

7 Kimberley Road Liscard

41 Stringhey Road Egremont 845 Corporation Road Birkenhead

34a Seaview Road Liscard

Flat D 61 Bidston Road Oxton

12 Shakespeare Avenue Rock Ferry

10 Eccleshall Road New Ferry

Flat 2 13 Poulton Road Seacombe

47 Derby Road Tranmere

4 Belgrave Avenue Liscard Napps Croft 21 Downham RoAad1 North Heswall

41 Bermuda Road Moreton

25A Bennetts Hill Oxton

21 Charlotte Road Egremont

67 Cliff Road Liscard

23 Wallacre Road Wallasey Village

8 Fearnley Hall The Woodlands Tranmere

62 Frodsham Street Tranmere

48 Frodsham Street Tranmere

25 Harland Road Tranmere

49 Annesley Road Poulton

8 Walsingham Court Liscard Road Egremont

Flat 2 3 Lorne Road Oxton

30 Boundary Road Newton

			BIRKENHEAD, CH41 0AT				
44 Priory	Flat 6 4	43 Maybank	90A	25 Ilford	Land fronting	119A	
Wharf ,	Devonshire	Road	WOODCHURCH	Avenue	Love Lane to the	Poulton	44 Hinderton
Birkenhead	Place Oxton	Tranmere	LANE, PRENTON,	Poulton	rear of Mill	Road	Road
			CH42 9PD		Lane, Liscard	Poulton	Tranmere
115 Priory	Flat 2 154	7 Sullivan	Coach House to	5 Yew Tree	,		
, Wharf ,	Falkland	Avenue	the rear 34	Court		15 Howbeck	
Birkenhead	Road	Upton	STANLEY ROAD,	Highfield	Apple Acre,	Court	88 Grassville
	Egremont		HOYLAKE, CH47	South Rock	PHILLIPS WAY,	Bidston Road	Road
			1HP	Ferry	Heswall	Oxton	Tranmere
24 Norwood	23	21 Clifford	Brighton Street	35 Ivy Lane	LAND AT		
Road,	Devonshire	Street	Cafe, 194	Moreton	BEAUFORT		
Poulton	Road Liscard	Birkenhead	BRIGHTON		ROAD		
			STREET,		ADJOINING TO	7 Hoyle	
			EGREMONT,		CORPORATION	Court Trinity	30A New
			CH44 8DY		ROAD,	Road	Ferry Road
					Birkenhead	Hoylake	New Ferry
179 Poulton	3 Kinross	3 Holt	33 HAMILTON	64 Albemarle			Elm Tree
Road,	Road	Avenue	SQUARE,	Road	29 GRAMMAR	14 Litherland	Cottage 12A
Poulton	Wallasey	Moreton	BIRKENHEAD	Seacombe	SCHOOL LANE,	Avenue	Rocky Lane
	Village	51 . 0 7	25.0.20		Newton	Moreton	Heswall
14 Adelaide	Flat 2 9	Flat 3 7	35 & 36	11 St Marks	6a, 6b, & 8a, 8b,		242.11
Street,	Allerton	Queens Road	HAMILTON	Court	CUNARD	55A	312 Upton
Poulton	Road	Rock Ferry	SQUARE,	Devonshire	AVENUE,	Woodchurch	Road
26 Drospost	Tranmere	77 Cravan	BIRKENHEAD	Road Oxton	Egremont	Road Oxton	Noctorum
26 Prospect Vale ,	Flat 1 4 Devonshire	77 Craven Street	1A PASTURE AVENUE,	54 Church Street	Cleared Site, LEASOWE	12 Silverburn	17 Valerian
Liscard	Place Oxton	Birkenhead	MORETON,	Birkenhead	ROAD, Wallasey	Avenue	Road
Liscalu	Flace Oxton	DIIKelilleau	CH46 8SG	DIIKelilledu	Village	Moreton	Claughton
157 Price	26 St Peters	8 Morley	94-96	8 Sidney	Land adjacent	Worecom	Claughton
Street ,	Mews Rock	Road	WALLASEY	Avenue New	to 38	447 Old	
Birkenhead	Ferry	Poulton	ROAD, LISCARD,	Brighton	THURSTASTON	Chester Road	37 Alderley
birkennedd	icity	routon	CH44 2AE	Digiton	ROAD, Irby	Rock Ferry	Road Hoylake
37	124	40 Riviera	The Ellis	60 Wright	110/12/1107	noekreny	noud no plane
Wentworth	Elmswood	Drive Rock	McComb	Street			
Drive ,	Road	Ferry	Partnership, 3	Egremont			
Bromboroug	Tranmere	,	MORTIMER	0			
h			STREET,		Copper Beech,	35 Grove	4 Alton Court
			BIRKENHEAD,		99 ELEANOR	Street New	Alton Road
			CH41 5EU		ROAD, Bidston	Ferry	Oxton
3 Thorburn	39 Cross Hey	1 Lloyd	21 PARK ROAD,	94 Harrowby			
Court	Avenue	Avenue	WEST KIRBY,	Road			
Thorburn	Noctorum	Birkenhead	CH48 4DN	Tranmere	44 ST ANDREWS	71 Bermuda	30 New Ferry
Road, New					ROAD,	Road	Road New
Ferry					Bebington	Moreton	Ferry
4 Thorburn	52A Liscard	Redcroft 18	Vacant Office,	11 Manor			
Court	Road	Meols Drive	83	Hill			
Thorburn	Egremont	Hoylake	WOODCHURCH	Claughton	ANCHOR		
Road, New			LANE, PRENTON,		COTTAGE,	20 Newland	33 Grove
Ferry			CH42 9PL		Wallasey Village	Drive Liscard	Road Hoylake
5 Thorburn	Flat 2 10	10 Rufford	68 SEAVIEW	73	Birkenhead		
Court	Rock Lane	Road	ROAD, LISCARD,	Northbrook	Community Fire		
Thorburn	West Rock	Poulton	CH45 4LB	Road	Station,	22.5	
Road, New	Ferry			Poulton	EXMOUTH	2B Deveraux	143 Home
Ferry					STREET,	Drive	Farm Road
					Birkenhead	Poulton	Woodchurch

\GLOBALEUROPE\MANCHESTERUOBS\270000\270539-00 WIRRAL PLANNING POLICY SUPPORT\03 EMPTY HOMES\TASK 2REPORT\TASK 2 REPORT DRAFT FOR ISSUE WITH APPENDICES ISSUE DOCX

Empty Homes Task 2 Report

79 Tern Way Moreton

60 Withens Lane Liscard

60 Mill Lane Liscard

25 Sandy Lane West Kirby

62 Mill Lane Liscard

30 St Peters Mews Rock Ferry

16 Clive Road Oxton

101 Albany Road Rock Ferry

7 Woodchurch Lane Prenton

Flat 7 32 Christchurch RAo1ad Oxton

Flat D 70 Balls Road Oxton 2 East Way Moreton

21C Osborne Road Birkenhead

180 Mosslands Drive Wallasey Village

107 Manor Road Liscard

34 Mavis Drive Woodchurch

20 Browning Avenue Rock Ferry

3 May Avenue Poulton

77 Burford Avenue Liscard

Flat 15 12 Balls Road Oxton

Flat 1 60 Market Street Birkenhead

Flat 1 12 Balls Road Oxton

6 Thorburn	8 Seabank	6 Castlerigg	2A MAGAZINE	12			
Court	Avenue	Court	AVENUE, NEW	Wheatland	LAND ADJACENT		
Thorburn	Egremont	Prospect	BRIGHTON,	Lane	TO,10 THE	Flat B 68	12 Mereheath
Road, New		Road	CH45 5AH	Seacombe	RIDGEWAY,	Balls Road	Moreton
Ferry		Prenton			Meols	Oxton	Wirral
9 Thorburn	Flat 2 72	22 Kings	3 MORPETH	36		11	
Court	Park Road	Court	ROAD,	Westbourne	Westways, 16	Somerville	
Thorburn	South	Hoylake	HOYLAKE, CH47	Road	LINGDALE	Close	
Road, New	Birkenhead		4AT	Birkenhead	ROAD, West	Bromboroug	General Trading Store 90 Bidst
Ferry				_	Kirby	h	Avenue Claughton
10 Thorburn	24	21 Seabank	5 GRANGE	10 Lever			
Court	Leominster	Road	MOUNT,	Avenue			
Thorburn	Road Liscard	Egremont	BIRKENHEAD,	Seacombe	Land North of	11 Salisbury	8 The Groves
Road, New			CH43 4XN		151 GROVE	Drive New	Beresford
Ferry					ROAD, Road	Ferry	Road Oxton
Apartment 22 Pier House	107 New	Ground Floor	Vacant Shop, 14	43A Arrowe			
Tower Promenade , New	Chester Road	69	EASTBOURNE	Park Road		2 Brotherton	
Brighton	New Ferry	Woodchurch	ROAD,	Upton		Close	9 Bankville
		LAne	BIRKENHEAD,		11 BIRCH	Bromboroug	Road
		Prenton	CH41 4DT		AVENUE, Upton	h	Tranmere
1 Mumsford	98 Whitfield	First Floor 69	Wirral Alcohol	31 Woodville	Unused Land		
Grove ,	Lane	Woodchurch	Service, 25	Road Oxton	adjacent to 70		
Meols	Barnston	LAne	HAMILTON		MEADOWBROO	45.000	
		Prenton	SQUARE,		K ROAD,	15 Hilton	
			BIRKENHEAD,		Meadowbrook	Grove West	10 Challis
C Frances		20.6-14	CH41 6AY	1 Coursesht	Road	Kirby	Street Bidston
6 Egan Court	14A Market	39 Saltburn	3- 5 TOBIN	1 Connaught	LAND ADJACENT	2 Disharan d	
Price Street,	Street	Road	STREET,	Way	TO 26	2 Richmond	30 Patricia
Birkenhead	Hoylake	Wallasey	EGREMONT,	Birkenhead	EDINBURGH	Way	Avenue
	FO Lateral	Village	CH44 8DF	2.14/2	DRIVE, Prenton	Thingwall	Bidston
152 Rodney	50 Laird	35 Dromburg od	211 SEAVIEW	3 Woodville		52	
Street ,	Street	Brentwood	ROAD, LISCARD,	Road Oxton	INGLEBOROUGH	Westbourne	North Gray Dublic House 204
Tranmere	Birkenhead	Street	CH45 4PD		ROAD,	Road West	North Star Public House 294
2 Egon Court	24 Sherlock	Poulton	Orightal Delight	Flat 2 10 King	Tranmere	Kirby	Laird Street Birkenhead
3 Egan Court		8 Hinderton	Oriental Delight	Flat 3 10 King	Land at Carner		
Price Street,	Lane Poulton	Road	Restaurant, 188-	Street	Land at Corner		
Birkenhead		Tranmere	190 BEBINGTON ROAD,	Egremont	of King Street and Church	98 Thorns	38 Hornby
					Street,	Drive	
			BEBINGTON, CH63 7NX				Avenue Bromborough
257 A	58 Westbank	2 Rice Hey	Vacant Shop, 66	9 Kingsway	Egremont Car Park, 16	Greasby Apartment 7	Bioinborougn
Poulton	Road	Road	KING STREET,	Higher	EASTBOURNE	Pier House	29 Portland
Road,	Tranmere	Egremont	EGREMONT,	Bebington	ROAD,	Tower	Street
Poulton	Indiminere	Lgremont	CH44 8AU	Debiligton	Birkenhead	Promenade	Birkenhead
51 The	49 Grove	Top Flat 161	Salvation Army	82 Rock Lane	Melrose &	11 Liddell	Birkelinead
Meadow ,	Road	Laird Street	Hall, EGERTON	East Rock	Thornridge	Court Cross	
Woodchurch	Hoylake	Birkenhead	ROAD, NEW	Ferry	Heights,	Lane	
Woodenaren	Hoylake	Dirkennedu	FERRY, CH62	reny	STAVORDALE	Wallasey	6 Duncan
			1AT		ROAD, Moreton	Village	Drive Greasby
Willow Farm Thornton	73 Paterson	Flat 167	Hoylake Cottage	84 Rock Lane	none, morecon	VindBe	Drive Greabby
Common Road, Thornton	Street	Laird Street	Hospital,	East Rock			
Hough	Birkenhead	Birkenhead	BIRKENHEAD	Ferry	837 - 839		
			ROAD,	,	CORPORATION	1 Lichfield	83 Inglemere
			HOYLAKE, CH47		ROAD,	Street New	Road Rock
			5AQ		Birkenhead	Brighton	Ferry
34 Lancelyn	46 Woodville	FLAT 2 Flat 2	Sandhey, 25	86 Rock Lane	1A EATON	4 22 Oak	129 Priory
Court	Road Oxton	Grosvenor	REDSTONE	East Rock	ROAD, West	Bank Church	Wharf
		Road		Ferry	Kirby	Road	Birkenhead
				,	,		

\GLOBAL\EUROPE\MANCHESTER\JOBS\2700001270539-00 WIRRAL PLANNING POLICY SUPPORTI03 EMPTY HOMES\TASK 2/REPORT\TASK 2 REPORT DRAFT FOR ISSUE WITH APPENDICES ISSUE DOCX

Empty Homes Task 2 Report

24 Rice Lane Egremont

56 Birkenhead Bidston Road Seacombe

> Brockenhurst Dale End Road Barnston

Flat 7, Somerset House New Chester Road Rock Ferry

7 Brockley Avenue New Brighton

14 Larcombe Avenue Upton 3 Westwood Court Waterford Road Oxton

12 Windsor Street New Brighton

5A Tynwald Road West Kirby

5 Oakland Vale New Brighton

49 Parkside Road Tranmere

5 Meadway Liscard 71 Maybank Road Tranmere

Flat 14 12 Balls Road Oxton 34 Homespray House 8 Riversdale RoaAd1 West

First Floor Flat 8 Kings Mount

12 Balmoral Gardens Prenton Hall RoaAd1 Prenton

62 Trinity Road Hoylake

47 Bridle Close Beechwood

Flat 4 5 Palm Grove Claughton 16 Village Mews Wallasey Village

182 Plymyard Avenue Eastham

20 Hanover Close Claughton

2 Woodfield Avenue

Mobberley			CLOSE, MEOLS,				
Way, Spital			CH47 5AL				
77 Alderley	Flat 3 72	86 Raffles	Vacant Shop, 60	88 Rock Lane	Woodend	38 Osborne	
, Road ,	Park Road	Road	KING STREET,	East Rock	Cottage, MARSH	Court Central	
Hoylake	South	Tranmere	EGREMONT,	Ferry	LANE, Higher	Road Port	32 Sandbrook Court Sandbrook
,	Birkenhead		CH44 8AU	,	Bebington	Sunlight	Lane Moreton
21 Rochester	Flat 6 72	Flat 3 3	91 EASTHAM	90 Rock Lane	Heswall Bar &	C	
Road, Rock	Park Road	Grosvenor	VILLAGE ROAD,	East Rock	Courtyard, 59	5	53 Priory
Ferry	South	RoaAd1	EASTHAM, CH62	Ferry	MILNER ROAD,	Flowermead	Wharf
	Birkenhead	Birkenhead	0AW		Heswall	Close Meols	Birkenhead
17 Rochester	72 Poulton	25 Oakmere	Harsant Services	92 Rock Lane			
Road, Rock	Road	Close	and Newton	East Rock			
Ferry	Seacombe	Leasowe	Systems Ltd, 321	Ferry		The Coach	
			PENSBY ROAD,		330 ST ANNE	House 4	Flat 2 98
			PENSBY, CH61		STREET,	Blakeley Dell	Oakdale Road
			9ND		Birkenhead	Raby Mere	Seacombe
11 Rochester	Flat 1 3	32 Briardale	85 ST PAULS	94 Rock Lane			
Road, Rock	Grosvenor	Road Higher	ROAD,	East Rock	Land Adjacent	Flat 7 52	15 Rectory
Ferry	Road	Bebington	SEACOMBE,	Ferry	to 20 HOWBECK	Talbot House	Close
	Birkenhead	Ū.	CH44 7AL		ROAD, Oxton	Mather Road	Tranmere
7 Thorburn	Flat 5 72	53A Eltham	23 WHITFIELD	96 Rock Lane			
Court	Park Road	Green	LANE, HESWALL,	East Rock		Manor Farm	14
Thorburn	South	Woodchurch	CH60 7SA	Ferry		Barnston	Westbourne
Road, New	Birkenhead				POOL LANE,	Road	Road
Ferry					Bromborough	Barnston	Birkenhead
26	20 Patten	51A Eltham	204 WALLASEY	581 Old	Royal Extrusions		
Grosvenor	Street	Green	ROAD, LISCARD,	Chester Road	Aluminium, 99A		
Road,	Birkenhead	Woodchurch	CH44 2AG	Higher	DUKE STREET,	3 Wroxham	62 Manor
Birkenhead				Bebington	Birkenhead	Close Upton	Drive Upton
7 Gautby	21	82 Holt Road	43 EGREMONT	583 Old		Flat, 217	
Road,	Gainsboroug	Tranmere	PROMENADE,	Chester Road	Unused Land,	Seabank	
Bidston	h Road		EGREMONT,	Higher	BERESFORD	Road New	8 Riverside
	Upton		CH44 8BQ	Bebington	ROAD, Oxton	Brighton	West Kirby
45A Arrowe	Flat 2 97	Flat 3 15	97 LISCARD	10 Fairfield	Cleared Site		
Park Road,	Westbourne	Douglas	ROAD,	Road	Grassed		
Upton	Road	StreeEtP01	EGREMONT,	Tranmere	Adjacent 54,		
	Birkenhead	Birkenhead	CH44 9AE		OLD BIDSTON	33 Rowson	51 Prenton
					ROAD,	Street New	Road East
					Birkenhead	Brighton	Tranmere
Flat A 34	364 Park	Flat 1 123 -	744A BOROUGH	5 Brinsworth	Trafalgar Garage		
Liscard Road,	Road North	125 Grange	ROAD,	House	Service Station,	1 Homebank	
Egremont	Birkenhead	Road West	TRANMERE,	Grosvenor	GARDENS	House	
			CH42 9JF	Road	ROAD,	Bidston Road	22 Townsend
				Claughton	Bebington	Oxton	Street Bidston
49 Merton	24 Patten	7 Harrington	87 MANOR	24/26 King			
Road,	Street	View	ROAD, LISCARD,	Street			
Liscard	Birkenhead	Seabank	CH44 1BX	Egremont	92B KING	Flat 15 The	
		Road			STREET,	Pavilions	Flat 1, Ground Floor Flat 24
60 A.W		Egremont			Egremont	Talbot Road	Village Road Heswall
63 Albany	30 Patten	28 Lucerne	Blockbuster	374 Old			
Road (First	Street	Road	Video Hire, 139-	Chester Road			
Floor Flat) ,	Birkenhead	Seacombe	141 WALLASEY	Rock Ferry		Flat 8 The	46 Albemarle
Rock Ferry			VILLAGE, CH45		Four Foxes, Park	Pavilions Talk at Based	Road
	11 Claughter	F2 Charack	3LF		Road, Meols	Talbot Road	Seacombe
47 Poulton	41 Claughton	52 Church	92 PRENTON	Flat 1 18		15 Swan	2C Queens
Road,	Drive	Street	ROAD EAST,	Queens Road	10 THE RIDGE,	Court	Court Queens
Seacombe	Poulton	Birkenhead	TRANMERE	Rock Ferry	Heswall	Woodchurch	Road Hoylake

\GLOBALEUROPE\MANCHESTERJOBS\270000\270539-00 WIRAL PLANNING POLICY SUPPORT\03 EMPTY HOMES\TASK 2REPORT\TASK 2 REPORT DRAFT FOR ISSUE WITH APPENDICES ISSUE DOCX

Empty Homes Task 2 Report

Higher Bebington

> 120A Market Street Hoylake

88 Market Street Hoylake

14 Royden House Park Road North Birkenhead

Flat A 70 Balls Road Oxton

33 Guildford Street Egremont

23 Fender Court New Hey Road

180 Birkenhead Road Meols

46 Heathbank Avenue Irby

7 Birket Close Leasowe

16 Lower Green Woodchurch

100 Claughton Road Birkenhead

63 Forest Road Meols 2 Elm Grove Tranmere

4 Sussex Close Pensby

35 Denton Drive Egremont

16 Mossy Bank Road Egremont

41 Rathmore Road Oxton

14 Arno Road Oxton

5 Marksway Pensby

37 Rakersfield Road New Brighton

45 Rocklands Avenue Higher Bebington First Floor Flat 8 Windsor

65 Cleveley Boad Meols

Road Meols

1 Torrington

Road Liscard

						RoaAd1	
						Prenton	
12	Flat 2 56	4 Grange	28 ASBURY	16 Dinmore			
Cumberland	Saughall	Mount	ROAD AND 29	Road Liscard			
Road (Flat 4)	Road	Birkenhead	BAYSWATER				
, New	Saughall		ROAD,		LAND AT	101	Sylvandale
Brighton	Massie		WALLASEY		DEVONSHIRE	Buchanan	191 Spital
			VILLAGE, CH45		ROAD, West	Road	Road
			8NJ		Kirby	Egremont	Bromborough
8 Thorburn	19 Lathom	128 Price	38C BEBINGTON	22 Cotswold			
Court	Avenue	Street	ROAD, NEW	Road			
Thorburn	Liscard	Birkenhead	FERRY, CH62	Prenton	Highbury, 12	84 Littledale	
Road, New			5BH		WOODLANDS	Road	17 Boswell
Ferry					DRIVE, Barnston	Egremont	Road Prenton
9 Maybank	43A Poulton	15 Harrowby	33A POULTON	75		2 Rosebery	
Road ,	Road	Road	ROAD,	Woodchurch	20	Court	
Tranmere	Seacombe	Tranmere	SEACOMBE,	Lane Prenton	28	Rosebery	146 New Hey
			CH44 9DD		BRIDGENORTH	Avenue	Road
		75.0	00 141100		ROAD, Pensby	Liscard	Woodchurch
34 King	Flat 4 72	75 Harrowby	99 MANOR	26 Quigley	Landat 220		51-+ 2.4
Street (Flat	Park Road	Road	ROAD, LISCARD	Street	Land at 328	4.14/2	Flat 2 1
1), Farament	South Birkenhead	Tranmere	WIRRAL CH44 1BX	Tranmere	TELEGRAPH	4 Woburn	Virginia Road
Egremont	64 Rodney	Flat FO	123 SOMERSET	32 Patten	ROAD, Heswall	Road Liscard	New Brighton
8 Crosfield Road ,	Street	Flat, 50 Liscard Road	ROAD, PENSBY,	Street			
Poulton	Tranmere	Egremont	CH61 8SS	Birkenhead	20 GROSVENOR	Flat 3 2 Ash	
Foulton	Hannere	Lgreinont	CH01 855	Dirketitleau	ROAD, New	Road	2 Sandhey
					Brighton	Tranmere	Road Meols
16 Hawthorn	4 Sussex	2 Kingsmead	18 GRAMMAR	48	Dirgitton	Hummere	Nodu Micolo
Lane,	Close Pensby	Road South	SCHOOL LANE,	Westbourne			
Bromboroug	close r chisby	Oxton	NEWTON, CH48	Road		14 Mallaby	
h		enter:	8AY	Birkenhead	62 PIPERS LANE,	Street	61 Lea Road
					Heswall	Birkenhead	Egremont
Flat 3	77 Pasture	65 Brassey	Land Adjacent to	60 Littledale			0
Consulta and a				Road			
Sandbanks	Avenue	Street	36 Ludlow				
Sandbanks The Kings	Avenue Moreton	Street Birkenhead	36 Ludiów Grove,	Egremont	Land at		
The Kings					Land at KINGSLEY		18 Richmond
			Grove,			40 Oakwood	18 Richmond Street New
The Kings Gap ,			Grove, Bromborough,		KINGSLEY	40 Oakwood Drive Bidston	
The Kings Gap ,			Grove, Bromborough, Wirral, CH62		KINGSLEY CLOSE, Kingsley		Street New
The Kings Gap , Hoylake	Moreton	Birkenhead	Grove, Bromborough, Wirral, CH62 2DL	Egremont	KINGSLEY CLOSE, Kingsley		Street New
The Kings Gap , Hoylake 43 Elmswood	Moreton 56 Gorsefield	Birkenhead 12 Patten	Grove, Bromborough, Wirral, CH62 2DL 71 BEBINGTON	Egremont 163 East	KINGSLEY CLOSE, Kingsley Close	Drive Bidston	Street New Brighton
The Kings Gap , Hoylake 43 Elmswood Road ,	Moreton 56 Gorsefield	Birkenhead 12 Patten Street Birkenhead	Grove, Bromborough, Wirral, CH62 2DL 71 BEBINGTON ROAD, ROCK	Egremont 163 East Float Quay	KINGSLEY CLOSE, Kingsley Close 21 GAYTON	Drive Bidston 12 Mulberry	Street New Brighton 33 Raffles
The Kings Gap , Hoylake 43 Elmswood Road , Tranmere 3 Moorland	Moreton 56 Gorsefield Road Oxton 111 Craven	Birkenhead 12 Patten Street Birkenhead 242	Grove, Bromborough, Wirral, CH62 2DL 71 BEBINGTON ROAD, ROCK FERRY, CH42 4PX 17 TROUTBECK	Egremont 163 East Float Quay Dock Road	KINGSLEY CLOSE, Kingsley Close 21 GAYTON PARKWAY, Gayton Hillgrove	Drive Bidston 12 Mulberry Road Rock	Street New Brighton 33 Raffles Road
The Kings Gap , Hoylake 43 Elmswood Road , Tranmere	Moreton 56 Gorsefield Road Oxton 111 Craven Street	Birkenhead 12 Patten Street Birkenhead 242 Claughton	Grove, Bromborough, Wirral, CH62 2DL 71 BEBINGTON ROAD, ROCK FERRY, CH42 4PX 17 TROUTBECK CLOSE,	Egremont 163 East Float Quay Dock Road Seacombe	KINGSLEY CLOSE, Kingsley Close 21 GAYTON PARKWAY, Gayton Hillgrove Residential	Drive Bidston 12 Mulberry Road Rock Ferry	Street New Brighton 33 Raffles Road Tranmere
The Kings Gap , Hoylake 43 Elmswood Road , Tranmere 3 Moorland	Moreton 56 Gorsefield Road Oxton 111 Craven	Birkenhead 12 Patten Street Birkenhead 242 Claughton Road	Grove, Bromborough, Wirral, CH62 2DL 71 BEBINGTON ROAD, ROCK FERRY, CH42 4PX 17 TROUTBECK CLOSE, WOODCHURCH,	Egremont 163 East Float Quay Dock Road Seacombe 89 Grasswood Road	KINGSLEY CLOSE, Kingsley Close 21 GAYTON PARKWAY, Gayton Hillgrove Residential Home, 79	Drive Bidston 12 Mulberry Road Rock Ferry 41 Town	Street New Brighton 33 Raffles Road Tranmere First Floor Flat
The Kings Gap , Hoylake 43 Elmswood Road , Tranmere 3 Moorland Road ,	Moreton 56 Gorsefield Road Oxton 111 Craven Street	Birkenhead 12 Patten Street Birkenhead 242 Claughton	Grove, Bromborough, Wirral, CH62 2DL 71 BEBINGTON ROAD, ROCK FERRY, CH42 4PX 17 TROUTBECK CLOSE,	Egremont 163 East Float Quay Dock Road Seacombe 89 Grasswood	KINGSLEY CLOSE, Kingsley Close 21 GAYTON PARKWAY, Gayton Hillgrove Residential Home, 79 ELEANOR ROAD,	Drive Bidston 12 Mulberry Road Rock Ferry 41 Town Lane Higher	Street New Brighton 33 Raffles Road Tranmere First Floor Flat 55 Malpas
The Kings Gap , Hoylake 43 Elmswood Road , Tranmere 3 Moorland Road , Tranmere	Moreton 56 Gorsefield Road Oxton 111 Craven Street Birkenhead	Birkenhead 12 Patten Street Birkenhead 242 Claughton Road Birkenhead	Grove, Bromborough, Wirral, CH62 2DL 71 BEBINGTON ROAD, ROCK FERRY, CH42 4PX 17 TROUTBECK CLOSE, WOODCHURCH, CH49 5NJ	Egremont 163 East Float Quay Dock Road Seacombe 89 Grasswood Road Woodchurch	KINGSLEY CLOSE, Kingsley Close 21 GAYTON PARKWAY, Gayton Hillgrove Residential Home, 79 ELEANOR ROAD, Bidston	Drive Bidston 12 Mulberry Road Rock Ferry 41 Town Lane Higher Bebington	Street New Brighton 33 Raffles Road Tranmere First Floor Flat 55 Malpas Road Liscard
The Kings Gap , Hoylake 43 Elmswood Road , Tranmere 3 Moorland Road , Tranmere Shop 47A	Moreton 56 Gorsefield Road Oxton 111 Craven Street Birkenhead 8 Exeter	Birkenhead 12 Patten Street Birkenhead 242 Claughton Road Birkenhead Flat 2 15	Grove, Bromborough, Wirral, CH62 2DL 71 BEBINGTON ROAD, ROCK FERRY, CH42 4PX 17 TROUTBECK CLOSE, WOODCHURCH, CH49 5NJ Land adjacent to	Egremont 163 East Float Quay Dock Road Seacombe 89 Grasswood Road Woodchurch Flat 4 292	KINGSLEY CLOSE, Kingsley Close 21 GAYTON PARKWAY, Gayton Hillgrove Residential Home, 79 ELEANOR ROAD, Bidston Land north of 18	Drive Bidston 12 Mulberry Road Rock Ferry 41 Town Lane Higher Bebington 2 Orchard	Street New Brighton 33 Raffles Road Tranmere First Floor Flat 55 Malpas Road Liscard 22 Rose
The Kings Gap , Hoylake 43 Elmswood Road , Tranmere 3 Moorland Road , Tranmere Shop 47A Arrowe Park	Moreton 56 Gorsefield Road Oxton 111 Craven Street Birkenhead	Birkenhead 12 Patten Street Birkenhead 242 Claughton Road Birkenhead Flat 2 15 Douglas	Grove, Bromborough, Wirral, CH62 2DL 71 BEBINGTON ROAD, ROCK FERRY, CH42 4PX 17 TROUTBECK CLOSE, WOODCHURCH, CH49 5NJ Land adjacent to 1 Border Road,	Egremont 163 East Float Quay Dock Road Seacombe 89 Grasswood Road Woodchurch Flat 4 292 Laird Street	KINGSLEY CLOSE, Kingsley Close 21 GAYTON PARKWAY, Gayton Hillgrove Residential Home, 79 ELEANOR ROAD, Bidston Land north of 18 GRAMMAR	Drive Bidston 12 Mulberry Road Rock Ferry 41 Town Lane Higher Bebington 2 Orchard Place	Street New Brighton 33 Raffles Road Tranmere First Floor Flat 55 Malpas Road Liscard 22 Rose Mount Park
The Kings Gap , Hoylake 43 Elmswood Road , Tranmere 3 Moorland Road , Tranmere Shop 47A Arrowe Park Road ,	Moreton 56 Gorsefield Road Oxton 111 Craven Street Birkenhead 8 Exeter	Birkenhead 12 Patten Street Birkenhead 242 Claughton Road Birkenhead Flat 2 15 Douglas StreeEtP03	Grove, Bromborough, Wirral, CH62 2DL 71 BEBINGTON ROAD, ROCK FERRY, CH42 4PX 17 TROUTBECK CLOSE, WOODCHURCH, CH49 5NJ Land adjacent to 1 Border Road, Heswall, Wirral	Egremont 163 East Float Quay Dock Road Seacombe 89 Grasswood Road Woodchurch Flat 4 292	KINGSLEY CLOSE, Kingsley Close 21 GAYTON PARKWAY, Gayton Hillgrove Residential Home, 79 ELEANOR ROAD, Bidston Land north of 18 GRAMMAR SCHOOL LANE,	Drive Bidston 12 Mulberry Road Rock Ferry 41 Town Lane Higher Bebington 2 Orchard Place Bromboroug	Street New Brighton 33 Raffles Road Tranmere First Floor Flat 55 Malpas Road Liscard 22 Rose Mount Park Rose Mount
The Kings Gap , Hoylake 43 Elmswood Road , Tranmere 3 Moorland Road , Tranmere Shop 47A Arrowe Park Road , Upton	Moreton 56 Gorsefield Road Oxton 111 Craven Street Birkenhead 8 Exeter Road Liscard	Birkenhead 12 Patten Street Birkenhead 242 Claughton Road Birkenhead Flat 2 15 Douglas StreeEtP03 Birkenhead	Grove, Bromborough, Wirral, CH62 2DL 71 BEBINGTON ROAD, ROCK FERRY, CH42 4PX 17 TROUTBECK CLOSE, WOODCHURCH, CH49 5NJ Land adjacent to 1 Border Road, Heswall, Wirral CH60 2TN	Egremont 163 East Float Quay Dock Road Seacombe 89 Grasswood Road Woodchurch Flat 4 292 Laird Street Birkenhead	KINGSLEY CLOSE, Kingsley Close 21 GAYTON PARKWAY, Gayton Hillgrove Residential Home, 79 ELEANOR ROAD, Bidston Land north of 18 GRAMMAR	Drive Bidston 12 Mulberry Road Rock Ferry 41 Town Lane Higher Bebington 2 Orchard Place Bromboroug h	Street New Brighton 33 Raffles Road Tranmere First Floor Flat 55 Malpas Road Liscard 22 Rose Mount Park
The Kings Gap , Hoylake 43 Elmswood Road , Tranmere 3 Moorland Road , Tranmere Shop 47A Arrowe Park Road , Upton 4	Moreton 56 Gorsefield Road Oxton 111 Craven Street Birkenhead 8 Exeter Road Liscard 53 Willmer	Birkenhead 12 Patten Street Birkenhead 242 Claughton Road Birkenhead Flat 2 15 Douglas StreeEtP03 Birkenhead Flat 1 31	Grove, Bromborough, Wirral, CH62 2DL 71 BEBINGTON ROAD, ROCK FERRY, CH42 4PX 17 TROUTBECK CLOSE, WOODCHURCH, CH49 5NJ Land adjacent to 1 Border Road, Heswall, Wirral CH60 2TN 6 OAKLEA ROAD,	Egremont 163 East Float Quay Dock Road Seacombe 89 Grasswood Road Woodchurch Flat 4 292 Laird Street Birkenhead 78 Town	KINGSLEY CLOSE, Kingsley Close 21 GAYTON PARKWAY, Gayton Hillgrove Residential Home, 79 ELEANOR ROAD, Bidston Land north of 18 GRAMMAR SCHOOL LANE,	Drive Bidston 12 Mulberry Road Rock Ferry 41 Town Lane Higher Bebington 2 Orchard Place Bromboroug h 4 Bexley	Street New Brighton 33 Raffles Road Tranmere First Floor Flat 55 Malpas Road Liscard 22 Rose Mount Park Rose Mount Close Oxton
The Kings Gap , Hoylake 43 Elmswood Road , Tranmere 3 Moorland Road , Tranmere Shop 47A Arrowe Park Road , Upton 4 Merseyview ,	Moreton 56 Gorsefield Road Oxton 111 Craven Street Birkenhead 8 Exeter Road Liscard 53 Willmer Road	Birkenhead 12 Patten Street Birkenhead 242 Claughton Road Birkenhead Flat 2 15 Douglas StreeEtP03 Birkenhead Flat 1 31 Devonshire	Grove, Bromborough, Wirral, CH62 2DL 71 BEBINGTON ROAD, ROCK FERRY, CH42 4PX 17 TROUTBECK CLOSE, WOODCHURCH, CH49 5NJ Land adjacent to 1 Border Road, Heswall, Wirral CH60 2TN	Egremont 163 East Float Quay Dock Road Seacombe 89 Grasswood Road Woodchurch Flat 4 292 Laird Street Birkenhead 78 Town Road	KINGSLEY CLOSE, Kingsley Close 21 GAYTON PARKWAY, Gayton Hillgrove Residential Home, 79 ELEANOR ROAD, Bidston Land north of 18 GRAMMAR SCHOOL LANE, Newton	Drive Bidston 12 Mulberry Road Rock Ferry 41 Town Lane Higher Bebington 2 Orchard Place Bromboroug h 4 Bexley Court	Street New Brighton 33 Raffles Road Tranmere First Floor Flat 55 Malpas Road Liscard 22 Rose Mount Park Rose Mount Close Oxton Flat B 101
The Kings Gap , Hoylake 43 Elmswood Road , Tranmere 3 Moorland Road , Tranmere Shop 47A Arrowe Park Road , Upton 4	Moreton 56 Gorsefield Road Oxton 111 Craven Street Birkenhead 8 Exeter Road Liscard 53 Willmer	Birkenhead 12 Patten Street Birkenhead 242 Claughton Road Birkenhead Flat 2 15 Douglas StreeEtP03 Birkenhead Flat 1 31	Grove, Bromborough, Wirral, CH62 2DL 71 BEBINGTON ROAD, ROCK FERRY, CH42 4PX 17 TROUTBECK CLOSE, WOODCHURCH, CH49 5NJ Land adjacent to 1 Border Road, Heswall, Wirral CH60 2TN 6 OAKLEA ROAD,	Egremont 163 East Float Quay Dock Road Seacombe 89 Grasswood Road Woodchurch Flat 4 292 Laird Street Birkenhead 78 Town	KINGSLEY CLOSE, Kingsley Close 21 GAYTON PARKWAY, Gayton Hillgrove Residential Home, 79 ELEANOR ROAD, Bidston Land north of 18 GRAMMAR SCHOOL LANE,	Drive Bidston 12 Mulberry Road Rock Ferry 41 Town Lane Higher Bebington 2 Orchard Place Bromboroug h 4 Bexley	Street New Brighton 33 Raffles Road Tranmere First Floor Flat 55 Malpas Road Liscard 22 Rose Mount Park Rose Mount Close Oxton

| Issue | 9 January 2020 \GLOBAL\EUROPE\MANCHESTER\JOBS\2700001270539-00 WIRRAL PLANNING POLICY SUPPORTI03 EMPTY HOMES\TASK 2/REPORT\TASK 2 REPORT DRAFT FOR ISSUE WITH APPENDICES ISSUE DOCX Empty Homes Task 2 Report

Close Greasby

35 Kale Close West Kirby

65 Parkside Road Bebington

33 Mulberry Road Rock Ferry

96 Slingsby Drive Upton

19 Dawson Avenue Birkenhead

5 Poplar Terrace New Brighton

Flat B 1 Grange Mount Birkenhead

3 Linden Grove New Brighton

16 Victoria Road Tranmere 94-94A Bidston Avenue Claughton

The Wilderness 32 Quarry Road 78 Gautby AE1ast Heswall

8 Pinfold Pinfold Lane West Kirby

65 Whitfield Lane Heswall

50 Livingstone Road Leasowe

11 Poulton Road Seacombe 4 Beechwood Avenue Wallasey Village 4A Beechwood Avenue Wallasey Village

14 Francis Avenue Moreton

40 Stuart Avenue Moreton

31 South Road West Kirby

51 Derby Road Tranmere

Road Bidston

31 Tudor	Flat 1 34	29 Brunswick	Land at 103	Flat 2 292		11 Dawpool	
Road ,	Sandstone	Mews	PIPERS LANE,	Laird Street		Cottages	1 Roxburgh
Tranmere	Drive	Birkenhead	HESWALL, CH60	Birkenhead	104 PENSBY	Telegraph	Avenue
51	Newton	500 D ·	9HR	51 + 4 07	ROAD, Heswall	Road Caldy	Tranmere
Flat 2 34	18 Haydock	539 Price	Land to the	Flat 1 97			
King Street,	Road	Street	north/west of	Westbourne			
Egremont	Egremont	Birkenhead	Windygates, 28	RAo1ad			215.1
			NORTH DRIVE,	Birkenhead		5 Dunraven	3 Victoria
			GAYTON, CH60		30 FLETCHER	Road West	Drive West
			OBD		CLOSE, Upton	Kirby	Kirby
11 Seafield	13 The	89 Bedford	Land Adjacent to	40 Clarence			
Road, New	Wiend	Road Rock	48	Road	Rear of 125	74.1111.00	
Ferry	Tranmere	Ferry	BRIDGENORTH	Seacombe		7A Hilbre	1 Darmonds
			ROAD, PENSBY,		BERESFORD	Road West	Green West
		1711-1-11	CH61 8SJ		ROAD, Oxton	Kirby	Kirby
Flat 1A 18	301 Spital	17 Holt Hill	504 LEASOWE	Flat 2 3	Turnhama 2	01 .	
Bidston	Road	Terrace	ROAD,	Waterloo	Turnberry, 3	91 Arrowe	
Road, Oxton	Bromboroug	Tranmere	LEASOWE, CH46	Road New	THE RIDGEWAY,	Park Road	30 Rufford
	h	Of Dealfaud	3RD	Brighton	Gayton	Upton	Road Poulton
2 Thorburn	Flat 2 4	91 Bedford	30 FLETCHER	34 Belmont		44 Th -	
Court	Devonshire Disco Outor	Road Rock	CLOSE, UPTON,	Drive Pensby		11 The	171 Casharda
Thorburn	Place Oxton	Ferry	CH49 5PH			Beacons	171 Seabank
Road, New						South Drive	Road New
Ferry				. .		Gayton	Brighton
GFF 63	28 Patten	93 Bedford	LAND ADJACENT	Greenacre Cou			
albany Road,	Street	Road Rock	TO 8 RONE	Hosm Meeols	Drive Hoylake		
Rock Ferry	Birkenhead	Ferry	CLOSE,				38 Charlotte
			MORETON,			2 The Village	Road
			CH46 OUF	53.5		Bebington	Egremont
2 Glyn Road ,	7 Mossy	4 Cresson	Land to the rear	52 Broadway			
Liscard	Bank Road	Bidston Road	of 51 and 53	Greasby			
	Egremont	Oxton	BIRCH AVENUE,				222.1
			UPTON, CH49			2 The Village	239 Leasowe
77 Стана	100 Baskwith	50	4LS	2C Demost		Bebington	Road Leasowe
77 Grove	199 Beckwith	58 Faurantiana	Rear of 125	26 Rappart			Flat 3 15
Road, Rock	Street	Faversham	BERESFORD	Road			Lawrence
Ferry	Birkenhead	Way Rock	ROAD, OXTON,	Egremont		2 The Village	Court Highfield
		Ferry	CH43 2JD			Bebington	South
12 Victoria	Flat 2 12	60		74 Darby		DEDITIBION	
13 Victoria	Flat 2 12	60 Fourseham	12 HAWTHORNE DRIVE,	74 Derby			Flat 15A
Road, Tranmoro	Alexandra Road	Faversham Way Book	NEWTON, CH48	Road		2 The Village	Broadway
Tranmere		Way Rock		Tranmere		2 The Village	Higher
12 Thorburn	Birkenhead Flat 9 137	Ferry 34 Windsor	9XJ 33 ARROWE	Flat 8 Somerse	at House New	Bebington	Bebington
Court	Borough	Street New	AVENUE,	Chester RoaA			
Thorburn	Road		MORETON,	CHESLEI KUAAL	IT KOCK PETTY		7C Holland
Road, New	Seacombe	Brighton	CH46 ORY			2 Tho Villago	Road
•	Seacombe					2 The Village	
Ferry 17	2B Briardale	240	177 MANOR	24 Richan		Bebington	Egremont
17 Queenswood	Road			34 Bishop Road			
Avenue ,	Seacombe	Claughton Road	DRIVE, UPTON, CH49 4PQ	Poulton		11 Banff	
Higher	Seacombe	Birkenhead	CH49 HrQ	routon		Avenue	107 Liscard
-		Dirketitteau				Eastham	Road Liscard
Bebington 539 New	51B Poulton	39 Edith	25 SYCAMORE	6 Lever		Lastiiaiii	RUdu LISCald
Chester Road	Road	Road	AVENUE,	Avenue		55	
	Seacombe	Seacombe	UPTON, CH49	Seacombe		Wheatland	7 Seaview
, Bromboroug	Seacompe	SedCONDE	4QJ	Seaconnue		Lane	Avenue
h			ΨQJ			Seacombe	Liscard
						JEaconine	Listaiu

\GLOBALEUROPE\MANCHESTERUOBS\270000\270539-00 WIRRAL PLANNING POLICY SUPPORT\03 EMPTY HOMES\TASK 2REPORT\TASK 2 REPORT DRAFT FOR ISSUE WITH APPENDICES ISSUE DOCX

Empty Homes Task 2 Report

3 Kingsdale Avenue Rock Ferry

4 Springfield Avenue Newton

10 Norton Road West Kirby

Flat B 70 Balls Road Oxton

48 Burford Avenue Liscard

66 Durley Drive Prenton

89 Cheviot Road Prenton

30 Radley Road Liscard 184 Tollemache Road Birkenhead

6 Edenhurst Avenue Egremont

47 Gilroy Road Newton

33 Ridgemere Road Pensby 15 Patricia Avenue Bidston

10 Portland Street Birkenhead

5 Brow Road Bidston

12 Gordon Road New Brighton

52 Park Road North Birkenhead

Flat 1 5 Palm Grove Claughton

1 Ingleby Road Liscard

10 Clive Road Oxton

44 Highgreen Road Oxton

Flat 58 Argyle Street AS1outh Tranmere

12 Ashfield Crescent Bromboroug h Maisonette 225 Seaview RoaAd1 Liscard CH45 4PD

Flat 1 15	3 Clifton	LAND ADJACENT	83		
Douglas	Road	TO,1 HALSTEAD	Grosvenor	2 Without	42 Cedar
Street	Tranmere	ROAD,	Road	3 Witley	Avenue
Birkenhead		POULTON, CH44 4BH	Claughton	Close Moreton	Higher Bebington
108A Argyle	35 Hinderton	Land to the rear	40 Harrowby		
Street	Road	of 14 VILLAGE	Road		
Birkenhead	Tranmere	ROAD, HIGHER	Tranmere	Ground Floor	
		BEBINGTON, CH63 8PT		Flat, 5 Meols DriveHoylake	70 Royden Road Upton
Flat A, 23	15 Kings	Garden rear of	25	,	
Hamilton	Court Kings	Turnberry, 3 THE	Brentwood		
Square	Mount	RIDGEWAY,	Street	26 Crofton	
Birkenhead	Oxton	GAYTON, CH60 8NB	Poulton	Road Tranmere	105 Fishers Lane Pensby
Flat 4 15	Flat 2 43	Land Adjacent	Flat 1 82	i annere	Lanci choby
Douglas	Brougham	to, St Peters CE	Birkenhead		
Street	Road	Primary	RAod		
Birkenhead	Seacombe	School,Nursery	Seacombe		
		Allotment			
		Gardens,			
		THURSTASTON			
		ROAD,		15 Charlotte	
		HESWALL, CH60		Road	2 Sandridge
		4SA		Egremont	Road Pensby
Flat D 23	3 Richmond	Greenboughs,	Ballynanty Court Residential	Premier Care	
Hamilton	Street New	17 LINKS HEY	Ho1m Heertford Drive	Ltd 43683	
Square	Brighton	ROAD, CALDY,	Egremont	Clifton	Ground Floor Flat 2 5 Euston
Birkenhead		CH48 1NA		Crescent	Grove Birkenhead
204	495 Old	Coppins Hey, 8	58 Bridle		
Cleveland	Chester Road	WOODLANDS	Road		
Street	Rock Ferry	DRIVE,	Eastham	10 Gordon	206 Cleveland
Birkenhead		BARNSTON,		Road New	Street
		CH61 1AL		Brighton	Birkenhead
34 The Grove	Flat 46 King	18 BERESFORD	10 Paterson	30 Portland	
Poulton	Street	ROAD, OXTON,	Street	Street	9 Frankby
	Egremont	CH43 1XG	Birkenhead	Birkenhead	Road Meols
26 Harrowby	20 Sherlock	Corbiere,	41A Arrowe		5 Stonehill
Road	Lane Poulton	THORSWAY,	Park Road	24 Aylsham	Avenue
Tranmere First Floor	10 Fradsham	CALDY, CH48 2JJ Paton View, 439	Upton	Drive Upton	Bebington
First Floor Flat 8 Lorne	19 Frodsham Street	TELEGRAPH	Flat 15 Somerset House New Chester RoaAd1 Rock Ferry	37 West	30 Rocklands
Road Oxton	Tranmere	ROAD, CALDY,	chester Roadul Rock Perry	Knowe	Avenue
Noad Oxton	Italillere	CH48 1NZ		Bidston Road	Higher
				Oxton	Bebington
27 Buccleuch		104 PENSBY	38 Larch	Gayton	Desington
Street		ROAD,	Road	House 46	Stone Court
Birkenhead		HESWALL, CH60	Tranmere	Well Lane	Ingestre Road
		7RF		Gayton	Oxton
18 Avon		19 QUEENSBURY	10 Churchill		
Street		AVENUE,	Avenue		
Birkenhead		BROMBOROUG	Birkenhead	34 Nursery	20 Alfred
		Н, СН62 7НВ		Close Oxton	Road Oxton
43 Menai		Longview, 271	103		
Street		TELEGRAPH	Harrowby		
Birkenhead		ROAD,	Road	Flat 1 2 Ash	7 Alexandra
		HESWALL, CH60	Tranmere	Road	Road
		6RN		Tranmere	Birkenhead

\GLOBAL\EUROPE\MANCHESTER\JOBS\2700001270539-00 WIRRAL PLANNING POLICY SUPPORTI03 EMPTY HOMES\TASK 2/REPORT\TASK 2 REPORT DRAFT FOR ISSUE WITH APPENDICES ISSUE DOCX

Empty Homes Task 2 Report

Flat 3 53 Grange MounAt 1 Birkenhead

129 Brimstage Road Barnston

68 Church Road Tranmere

73 Brookhurst Avenue Bromborough

9 Tilston Road Liscard

9 Heys Avenue Bromborough 7 Grampian Avenue Moreton 5 Spencer Avenue Moreton Flat 3 Broadway Higher BebingtonCH6 3

28A Bebington Road Tranmere

12 Newling Street Birkenhead

61A Seaview Road Liscard 87 Downham Road Tranmere

24 Briardale Road Oxton

3 Pasture Road Moreton

50 Mosslands Drive Wallasey Village

30 Winchester Drive Liscard

35 Sudworth Road New Brighton 106 Laird Street Birkenhead 114 Parkside Road Bebington

14 Beech Road Higher Bebington

21 Gothic Street Rock Ferry Flat 2 112 Rodney StreAet1 Tranmere

Flat 2 26 Hampden RoaAd1 Tranmere 30 Paterson Cleared Site, 2A 10 Mersey MACDONALD Street Walk Birkenhead ROAD, MORETON 38 Lincoln LAND TO THE Street REAR OF 9 DAWPOOL Birkenhead DRIVE, BROMBOROUG H, CH62 6DE LAND ADJACENT 48 Gautby 208 Cleveland TO,65 BIG Street MEADOW Birkenhead ROAD, WOODCHURCH, CH49 9AG 14 64A STANLEY Kenilworth ROAD, HOYLAKE, CH47 Road Egremont 1HZ 53 Wright Glendale Manor, 47 CROFT DRIVE Street EAST, CALDY, Egremont CH48 1LS 40 10 Kenilworth Road Egremont 2 Kinglake Road Egremont 80 Greenwood Lane Egremont Top Floor Flat 20 Crescent Road Egremont 6 Ripon Street Tranmere 38 Hampden Road Tranmere 17 Westbank Road Tranmere

Tranmere Flat 1 292 Laird Street Birkenhead Road Bidston 16 Malvern Road Wallasey Village Flat 4 8 Caroline Place Oxton Grosvenor Place Claughton 75 Holt Hill Tranmere Flat 1 102 Victoria RoaAd1 Tranmere 148 East Float Quay Dock Road Seacombe 138 East Float Quay Dock Road Seacombe 41 Priory Wharf Birkenhead 9 Ilchester Road Seacombe 97 Paterson Street Birkenhead

2 Rose Mount Park Rose Mount ClosAe1 Oxton Flat 4 6 Hamilton SquaEr Birkenhead

14 Willmer Road Tranmere 34 Gothic Street Rock Ferry Flat 4 11 Ashville Road Birkenhead

Egerton StreeEt P03 New Brighton Flat 1 59 Wright Street Egremont 47 Whitford Road

Tranmere

Flat 3 83

53 Whitford Road Tranmere 54 Fountain Street Tranmere 8 Alvanley Place Birkenhead 1 Clarence Road Seacombe Flat 4, 140 Whetstone Lane

Tranmere

37 Rivington Road Poulton

Flat 3 132 Mill Lane Liscard

21 Prospect Vale Liscard

57 Murrayfield Drive Leasowe

Underhill Hill Top Lane Gayton

72 Derby Road Tranmere

Flat 3 26 Park Road South Birkenhead

19 Carlton Road Oxton

18 Albemarle Road Seacombe Flat 20 Royal Court Rock Lane West Rock Ferry 91 Briardale

Road Oxton The Shieling 60 Pipers Lane Heswall The Porch Raby Road Thornton Hough

| Issue | 9 January 2020

\GLOBAL\EUROPE\MANCHESTER\JOBS\270000\270539-00 WIRRAL PLANNING POLICY SUPPORT\03 EMPTY HOMES\TASK 2/REPORT\TASK 2/REPORT DRAFT FOR ISSUE WITH APPENDICES ISSUE.DOCX

8E North Drive New Brighton

53 Oakleigh Grove Bebington

155 Leasowe Road Wallasey Village

40 Kirkland Avenue Tranmere

76 New Ferry Road New Ferry

69 Corniche Road Port Sunlight

3 Shaw Street Hoylake

6 Anstey Close Moreton

22 Kingsmead Road South Oxton

109 Mark Rake Bromborough Flat 12 Village Court Village Road

13B Kings Mount Oxton

7 Sandcliffe Road Wallasey Village

4 Rowson Street New Brighton

3 William Street Seacombe

52 Primrose Road Claughton

96 Home Farm Road Woodchurch

28 Castle Street Birkenhead

7 Pasture Road Moreton

19 Wycliffe Street Rock Ferry

121 Gorsefield Road Oxton

105 Temple Road Prenton

Flat 2 5 Palm Grove Claughton 23 Yelverton Road Tranmere 15 Downham Road Tranmere 11 Bramblewoo d Close Noctorum

143 East Float Quay Dock Road Seacombe Kenilworth Road Egremont Flat, 102 Vittoria Street Birkenhead 71 Poulton Road Seacombe Flat 5 Royal Court Rock Lane West Rock Ferry 20 Sunfield Road Moreton Faversham Way Rock Ferry Flat 4 43 Brougham RoEaPd03 Seacombe Top Flat, 14 Wellington Road Oxton 6 Brinsworth House Grosvenor Road Claughton Flat A 22 King Street Egremont 34 Rudgrave Square Egremont 115 Priory Wharf Birkenhead 9 Lever Avenue Seacombe

23

62

Flat 4 5 Cearns Road Oxton Westbourne Road Birkenhead Flat 2 37 Grange MounEt P04 Birkenhead 35 Edith Road Seacombe 63A Poulton Road Seacombe 380 Laird Street Birkenhead Flat 5 22 Tapestry GardEePn0s5 Birkenhead 130 Conway Street Birkenhead Bedsit 1 130 Conway StreEePt 5 Birkenhead Bedsit 2 130 Conway StreEePt 5 Birkenhead Bedsit 3 130 Conway StreEePt 5 Birkenhead Bedsit 4 130 Conway StreEePt 5 Birkenhead Bedsit 5 130 Conway StreEePt 5 Birkenhead

128

Road

Hinderton

Tranmere

62

Queens Road Rock Ferry 44 Harrowby Road Tranmere 105 St David Road Eastham 32 Berwick Avenue Eastham 32 Rowson Street New Brighton Flat 6 45 **Bidston Road**

Flat 2 18

Oxton Flat 11 The Kings Gap Hoylake

151 New Chester Road New Ferry

52 Frobisher Road Leasowe

13 Elm Terrace Hoylake

36 Elm Avenue Upton

26 Arkwood Close Bromborough

7 Priory Wharf Birkenhead

18 School Lane Meols

\GLOBAL\EUROPE\MANCHESTER\JOBS\270000\270539-00 WIRRAL PLANNING POLICY SUPPORT\03 EMPTY HOMES\TASK 2/REPORT\TASK 2/REPORT DRAFT FOR ISSUE WITH APPENDICES ISSUE.DOCX

Flat B 7 Alpha Drive Rock

84A Seabank Road Egremont

14 Felicity Grove Moreton 16c Cumberland Road New Brighton

12 Oakridge Road Bromborough First Floor Flat 2 Beresford Road Oxton

33 Highfield Grove Rock Ferry

1 Longfield Close Greasby

8 Ferndale Avenue Frankby

89 Briardale Road Oxton

25 Priory Road Seacombe

34 Guildford Street Egremont

3 Hilton Grove West Kirby

16 Victoria Gardens Shrewsbury RoadCH43 1TH 46 Woodville Road Oxton

Flat A 66 Balls Road

114 Telegraph Road Heswall First Floor Flat, 12 Slatey Road Oxton

Flat 2 55 The WoodlandAs 1 Tranmere 1 Willmer Road Tranmere 45 Wellington Road New Brighton Flat 1 Holmes Court MeAr1lin Road Oxton

38 Kirkway Greasby

Hillview 10 Broad Lane Heswall

8 Steel Avenue Liscard

19a Upton Road Moreton

8 Dundonald Street Birkenhead

Flat B 64 Balls Road Oxton

319 Wheatland Lane Seacombe 26 Patten Street Birkenhead Flat 1 43 Brougham RoEaPd03 Seacombe 17 Alwen Street Birkenhead Flat 2 1 John Street Birkenhead First Floor Flat, 14 Wellington RoOaxdton Flat 3 7 Euston Grove Birkenhead 62 Priory Wharf Birkenhead 10 Brimstage Street Oxton 42 Mulberry Road Rock Ferry Flat 3 44 Waterloo RoaEdP03 New Brighton Flat 2 44 Waterloo RoaEdP03 New Brighton Flat 1 44 Waterloo RoaEdP03 New Brighton Ground Floor Front, 14

174 Rodney Street Tranmere 12 Napier Road New Ferry Flat 3 33 Hamilton SquEarPe05 Birkenhead 30 Larch Grove Bidston 1 Bedford Avenue Rock Ferry Flat 2 175 Bedford RoaEdP05 Rock Ferry 5 Watson Court Argyle Street Birkenhead 56 Holt Road Tranmere 13 Lever Terrace Tranmere 23 Park Road Poulton HMP1 Mersey Lane South 29 Liversidge Road Tranmere HMT1 18a Grange Mount Birkenhead

SL01

20 Shaw

Street

14 Dawson Avenue Birkenhead

52 Sandridge Road New Brighton

120 Norwood Road Poulton

13 Cambridge Road Bromborough

Barnston Towers Mansion Flat 5 10 Barnston ToweCrsH

50 Derwent Road Higher Bebington

91 Quarry Avenue Bebington

56 Dalmorton Road New Brighton

30 Vicarage Grove Egremont

53 Lea Road Egremont

Flat 1 1B St Margarets Sisters Of Charity Sandon Road Mersey Lane South Egremont

> Flat 3 18 Queens Road Rock Ferry

Rock Ferry

52 King Street Egremont 9 Parkbridge Road Tranmere

| Issue | 9 January 2020

\GLOBAL\EUROPE\MANCHESTER\JOBS\2700001270539-00 WIRRAL PLANNING POLICY SUPPORT\03 EMPTY HOMES\TASK 2/REPORT\TASK 2/R

95 Beaconsfield Road New Ferry

4 Acuba Grove Tranmere

Flat 3, The Grange, 506 Old Chester Road, Rock Ferry Ganilly 9 Gayton ParkwaAy1 Gayton Bergblick Cottage Drive EaAs1t Gayton

1 The Beeches Highfield South Rock

839 Borough Road Tranmere

40 Heathdale Manor Heath Road Bebington

170 Leasowe Road Wallasey Village 457 Woodchurch Road Prenton

4 Crosfield Road Poulton

52 Geneva Road Seacombe

103 Paterson Street Birkenhead 4 Claughton Place Birkenhead

Dromore Fleck Lane Newton CH48 1LB 18 Claremont Road West Kirby 88 Rodney Street Tranmere 92 Church Road Bebington 94 Gorsefield Road Oxton 6 High Mount Mount Avenue Heswall Flat 3A 13 Alexandra RoAad1 Birkenhead Somerville The Moorings Heswall CH60 9JU 2A Woodfield Road Bebington 31 Rathmore Road Oxton

Flat 1 78 Victoria Road New Brighton

Flat 2 78 Victoria Road New Brighton

146 Mill Park Drive Eastham Flat 5 55 The WoodlandAs 1 Tranmere

Wellington Road Oxton Ground Floor Rear, 14 Wellington Road Oxton 9 St Elmo Egremont 36C Liscard Egremont Flat 1 2 Hinderton Tranmere Flat 3 2 Hinderton Tranmere 29 Townsend Bidston 68 Bidston Road Oxton Flat 4 31 Devonshire REoaPd03 17 Ethel Seacombe 17 Cole Birkenhead Flat 3 43 Brougham RoEaPd03 Seacombe 34 Patten Birkenhead 19 Wycliffe Street Rock

Road

Road

Road

Road

Street

Oxton

Road

Street

Street

Ferry

Tranmere SL01 6 The Lindens Alfred Road SL01 Oxton 117 Grange Road West Birkenhead SL01 Flat 5 3 Alexandra RoaSdL01 Birkenhead Westbourne Road Birkenhead SL01 Flat 7, 140 Whetstone Lane Tranmere SL01 71 Whitford Road Tranmere SL02 6 Harrowby Road Tranmere SL02 7 Hood Street Poulton SL03 14 Liscard Road Seacombe SL03 Flat 1 18 King Street SL04 Egremont 7 St Elmo Road Egremont SL04 22 Church Gardens Egremont SL04 9 St Lucia Road

Egremont

SL04

82

Ground Floor Flat 1 South Road West Kirby First Floor Flat 1 South Road West Kirby 72 Acre Lane Bromborough 142 Rodney Street Tranmere 141 Hinderton Road Tranmere 3 Aigburth Grove Moreton Flat 3 6 Salisbury Road New Brighton 4b Shrewsbury Road West Kirby Flat 20, The Links Howbeck Road Oxton 12 Lea Road Egremont 27A Egremont Promenade Egremont Flat 4 17 Alexandra

Road

Birkenhead

73 Circular

Drive Greasby

| Issue | 9 January 2020

\GLOBAL\EUROPE\MANCHESTER\JOBS\270000\270539-00 WIRRAL PLANNING POLICY SUPPORT\03 EMPTY HOMES\TASK 2/REPORT\TASK 2/REPORT DRAFT FOR ISSUE WITH APPENDICES ISSUE.DOCX

Empty Homes Task 2 Report

Flat 184 Borough RoaEdP04 Seacombe

57 Harrowby Road Tranmere

52 Harrowby Road Tranmere

5 Dundonald Street Birkenhead

34 Water Street Birkenhead

44 Argyle Street South Tranmere Flat 4 56-58 Market StrEeePt05 Birkenhead

54 Holt Hill Tranmere Flat 3 56-58 Market StrEeePt05 Birkenhead

16 Water Street Birkenhead

1 Water Street Birkenhead

37 Napier Road New Ferry

22 Caerwys Grove Tranmere

7 Grange Place Birkenhead Greenfields West Grove Heswall CH60 0DR

Flat 2 14 Rock Lane WAes1t Rock

Flat 3 14 Rock Lane WAes1t Rock

Flat 1 14 Rock Lane WAes1t Rock

142 Boundary Road Bidston

23 Felicity Grove Moreton Pisces Takeaway 35-37 Milner RoaAd1 Heswall

70 Charlotte Road Egremont

18 Carnsdale Road Moreton 63A Wellington Road New Brighton

34 Agnes Grove Liscard

Flat 1 12 Kings Mount Oxton

25 Jessamine Tranmere Vacant Shop 63 Brassey StreeHtMB1 Birkenhead 94 Craven Birkenhead 25 Morley Birkenhead 18 Trentham 57 Palatine Seacombe 12A King Egremont 1 Holborn Tranmere

Road

Street

Avenue

Road

Road

Street

Hill

Poulton

Flat 6 17 Alexandra Road Birkenhead

20 Elmswood Road Tranmere 19 Brownlow Road New Ferry

8 Osborne Road New Brighton

169 Berkeley Court Childwall Green Woodchurch 28 Rockville Street Rock Ferry

376 Laird Street Birkenhead

29 Bayswater Road Wallasey Village

539 Price Street Birkenhead

9 Harlech Street Seacombe

4 Carr House Lane Moreton

2A Grove Road Hoylake

3 Mostyn Street Poulton

Flat 15, Dures Court 8 Park Road West Claughton 2 Compass Court North Drive

| Issue | 9 January 2020

VIGLOBALEUROPE/MANCHESTERJOBS/270000/270539-00 WIRRAL PLANNING POLICY SUPPORTI03 EMPTY HOMES/TASK 2/REPORT/TASK 2 REPORT DRAFT FOR ISSUE WITH APPENDICES ISSUE.DOCX

12 Hawarden Avenue Birkenhead

11 Radnor Place Birkenhead Flat 122 Oxton RoadSL01 Birkenhead

43 Grange Mount Birkenhead Flat 1 17 Alexandra RoSadL01 Birkenhead Flat 11 Grange MounSt Birkenhead

104 Harrowby Road Tranmere

31 Walker Place Tranmere

106 Harrowby Road Tranmere

115 Elmswood Road Tranmere

41 Fountain Street Tranmere

142 Harrowby Road Tranmere

58 Harrowby Road Tranmere 43 Whitford Road Tranmere 70 Harrowby Road Tranmere

131 Elmswood Road Tranmere 863 Corporation Road Birkenhead 27 Falkland Road Egremont 96A Grange Road West Birkenhead SL01 Flat 1 37 Oxton Road SL01 Birkenhead Flat 6 123 -125 SL01 Grange 17 Harrowby Road South Tranmere SL02 53 Harrowby Road Tranmere SL02 62 Church Road Tranmere SL02 8 Harrowby Road Tranmere SL02 107 Elmswood Road Tranmere SL02 75 Harrowby Road Tranmere SL02 61 Harrowby Road Tranmere SL02 97 Bell Road Egremont SL03 96 Bell Road Egremont SL03

14A Claughton Firs Oxton 12 Howbeck Close Oxton 56 Birch Road Oxton 126 Harrowby Road Tranmere 69 Gotham Road Spital Flat 5 17 Alexandra Road Birkenhead 38 Nursery Close Oxton 26 Anderson Close Irby Flat 1 Dures Court Park Road West 23 Bertram Drive Meols 263 Spital Road Bromborough 42 St Andrews Road Bebington 41 Lower Green Woodchurch 73 Harrowby Road Tranmere 47 Talbot Court Village Road Oxton Flat 11 15 Lawrence Court Highfield South

| Issue | 9 January 2020

\GLOBAL\EUROPE\MANCHESTER\JOBS\2700001270539-00 WIRRAL PLANNING POLICY SUPPORTI03 EMPTY HOMES\TASK 2/REPORT\TASK 2 REPORT DRAFT FOR ISSUE WITH APPENDICES ISSUE DOCX

116 Harrowby Road Tranmere

117 Elmswood Road Tranmere

124 Derby Road Tranmere 56 Harrowby Road Tranmere 20 Florence Road Seacombe

65A Poulton Road Seacombe Flat 1 1 Hood Street Poulton 33 Florence Road Seacombe

41 Edith Road Seacombe 49A Poulton Road Seacombe 75 Brougham Road Seacombe 36 Ilchester Road Seacombe 35 Mainwaring Road Seacombe 78 Trafalgar Road Egremont Flat 1 70 King Street Egremont

24 Wright Street Egremont 53 Brougham Road Seacombe SL03 Flat 2 59 Wright StreetSL04 Egremont 15A Kinglake Road Egremont SL04 Flat 34 Derby Road T1 Tranmere

Appendix D

Past Demolitions Potential for Double Counting Analysis 2011/12 to 2018/19

D1 Double Counting Analysis on Past Demolitions

		2011/12			2012/13			2013/14			2014/15			2015/16			2016/17			2017/18			2018/19
Demoli tions	Numb er of Dwelli ngs Demol	Empty Homes	Demoli tions	Numb er of Dwelli ngs Demol ished	Empty Homes	Demoli tions	Numb er of Dwelli ngs Demol ished	Empty Homes	Demolt ions	Numb er of Dwelli ngs Demol ished	Empty Homes	Demol itions	Numb er of Dwelli ngs Demol ished	Empty Homes	Demoli tions	No. of Dwelli ngs Demol ished	Empty Home s	Demoliti ons	Numb er of Dwelli ngs Demol ished	Empty Home s	Demol itions	Numb er of Dwelli ngs Demol ished	Empty Homes
6-8 Elm Road	ished 1	11 Liversid ge Road , Tranme re	21 Carring ton Street, Birken head	1	Flat 2 176 Poulton	Longac re Cottag e Lane, Gayton	1	36 Kings Court Hoylak e	East Farm Bungal ow, 171 Caldy Road, Caldy	1	50 Crofton Road Tranme re	Mews 1 Belmo nt, Birken head	1	80 Withen s Lane Liscard	2 Belmon t, Birkenh ead	1	13 Stoneh ouse Road Wallas ey Village	34 King Street, Egremo nt	1	19 Manor Road Hoylak e	33, Arrow e Avenu e, Moret on Moret on	1	Flat 2 66 Bidston Road Oxton
Brookl ands Brook Street, Birken head	78	Flat 1 55 Liscard Road, Egremo nt	23 Carring ton Street, Birken head	1	65 Big Meado w Road Woodc hurch	Spring bank Frankb Y Stiles, Frankb Y	1	71A Market Street Hoylak e	16 Greenfi elds Crescen t, Bromb orough	1	10 Beverle y Road New Ferry	Mews 2 Belmo nt, Birken head	1	14 Eleanor Court Withen s Lane Liscard	4 Belmon t, Birkenh ead	1	28 Craven Street Birken head	311 Borough Road, Birkenhe ad	1	23 Bridge Road West Kirby	Heath erland Court Restau rant, 100 Thurst aston Road Thurst aston	1	Flat 23, The Grange, 506 Old Chester Road Rock Ferry
19 Carring ton Road, Birken head	1	94 Curlew Way , Moreto n	27 Carring ton Street, Birken head	1	Flat 2 5 Stanley Road New Ferry	141 Hoylak e Road	1	168 Bolton Road East New Ferry	Glendal e Manor, 47 Croft Drive East, Caldy	1	Larton China Farm Lane Newto n	33A Churc h Road, Tranm ere	1	8 Briardal e Road Oxton	6 Belmon t, Birkenh ead	1	9 Galtre s Court Galtre s Park Higher Bebing	313 Borough Road, Birkenhe ad	1	5 Victori a Garden s Shrews bury Road	50, Collins Road Bidsto n	1	Top Floor, 2 Shrews bury Road West Kirby
Heathfi eld, 244 Irby Road, Irby	1	Rimmer East 4 King George Drive, Egremo nt	29 Carring ton Street, Birken head	1	Flat 4 5 Stanley Road New Ferry	94A Irby Road, Heswal I	1	55 Allport Lane Bromb orough	High Hedges , 18 Seven Acres Lane,	1	Flat 1 70 Park Road SoAu1t h Birkenh ead	25A Churc h Road, Tranm ere	1	13 Shrews bury Road Oxton	8 Belmon t, Birkenh ead	1	ton 26 Craven Street Birken head	315 Borough Road, Birkenhe ad	1	Oxton 22 Shackl eton Road Leasow e	52, Collins Road Bidsto n	1	Flat A 46 Waterl oo Road New

| ISSUE | 9 January 2020

Thingw

al	I
----	---

8 Wood burn Drive, Gayto n	1	11 Allerto n Grove , Tranme re	26 Carring ton Street, Birken head	1	58 Clover Drive Bidston	2 Laird Street, Birken head	1	16 Conisto n Avenue Noctor um	Coppin s Hey, 8 Woodla nds Drive, Barnsto n	1	Flat 5 14 Slatey Road Oxton	29A Churc h Road, Tranm ere	1	57 Victoria Road Tranme re	Corbier e Thorsw ay, Caldy	1	Grang e Hill Cottag e Grang e Old Road West Kirby	317 Borough Road, Birkenhe ad
The Well House, 44 Well Lane, Gayton	1	7 Finstall Road , Spital	32 Carring ton Street, Birken head	1	Flat 3 4 Devons hire Place Oxton	4 Laird Street, Birken head	1	219A Hoylak e Road Moreto n	Greenb ough, 17 Links Hey Road, Caldy	1	Social Service s Res Home 96 Manor Road Liscard	27A Churc h Road, Tranm ere	1	Flat 2 102 Victoria RoaAd1 Tranme re	4 Springfi eld Avenue , Newto n	1	12 Morle y Avenu e Birken head	319 Borough Road, Birkenhe ad
Briarfie Id, 350 Telegra ph Road, Heswal I	1	72 Rock Lane West , Rock Ferry	44 Carring ton Street, Birken head	1	Flat 4 4 Devons hire Place Oxton	7 Oaklea Road, Irby	1	11 Larch Road Tranme re	104 Pensby Road, Heswall	1	114 Manor Road Liscard	37A Churc h Road, Tranm ere	1	Flat 3 102 Victoria RoaAd1 Tranme re	10 Vyner Road South, Birkenh ead	1	11 Thorst one Drive Irby	Sawrey Knotts, 18 Croft Drive, Caldy
Bedsits , Hoose Court Market Street, Hoylak e	1	50 Clover Drive , Bidston	31 Carring ton Street, Birken head	1	Flat 5 4 Devons hire Place Oxton	212 Park Road North, Birken head	1	10 Willow Court Grosve nor RoadNe w Brighto n	325A Boroug h Road, Birkenh ead	1	25 Ashford Road Oxton	43A Churc h Road, Tranm ere	1	Flat 5 102 Victoria RoaAd1 Tranme re	St Minver Greenfi eld Lane, Heswall	1	34 Larch Road Tranm ere	Gayton Stables Chester Road, Gayton
2 Hoose Court Market Street, Hoylak e	1	37 Rake Lane , Liscard	2 Carring ton Street, Birken head	1	85 St David Road Eastha m	214 Park Road North, Birken head	1	27 Harcou	327A Boroug h Road, Birkenh ead	1	6 Tudor Road Tranme re	39A Churc h Road, Tranm ere	1	1A Clevela nd Street Birkenh ead	29 Gramm ar School Lane	1	4 Town Road Tranm ere	40 Caldy Road, West Kirby
11 Hoose Court Market Street, Hoylak e	1	Flat 5 38 Kingsla nd Road, Oxton	4 Carring ton Street, Birken head	1	87 Harrow by Road Tranme re	1 Plumer Street, Birken head	1	46 Buccleu ch Street Birkenh ead	329A Boroug h Road, Birkenh ead	1	10 Patten Street Birkenh ead	31A Churc h Road, Tranm ere	1	8 Daffodil Road Claught on	Hillside Sandy Lane North	1	20 Lycett Road Wallas ey Village	305 Borough Road, Birkenhe ad

| Issue | 9 January 2020

\GLOBAL\EUROPEMANCHESTERJOBS\270000\270539-00 WIRRAL PLANNING POLICY SUPPORT\03 EMPTY HOMES\TASK 2REPORT\TASK 2 REPORT DRAFT FOR ISSUE WITH APPENDICES ISSUE.DOCX

Empty Homes Task 2 Report

Brighto n

1	23	54,	1	1
	Harvey	Collins		Myrtle
	Avenu	Road		Way
	е	Bidsto		Woodc
	Greasb	n		hurch
	У			

1	22 Woodb urn Boulev ard Higher Bebing ton	56, Collins Road Bidsto n	1	30 Lowfiel ds Avenue Eastha m
1	8 Mossy Bank Road Egrem ont	58, Collins Road Bidsto n	1	32 Withen s Lane Liscard
1	9 Devon Avenu e Liscard	60, Collins Road Bidsto n	1	49a Arrowe Park Road Upton

1	22 Seavie	62, Collins	1	Flat B 68 Balls
	w Avenu e Eastha	Road Bidsto n		Road Oxton
1	m 8 Alexan dra Appart ments 41 Victori a Road	64, Collins Road Bidsto n	1	Flat C 68 Balls Road Oxton

15 Hoose Court Market Street, Hoylak e	1	Flat 2 20 King Street, Egremo nt	8 Carring ton Street, Birken head	1	88 Market Street Hoylak e	2 Plumer Street, Birken head	1	16 Patten Street Birkenh ead	Fernlei gh Resour ce Centre Twicke nham Drive, Leasow e	1	4 Marfor ds Avenue Bromb orough	35 Churc h Road, Tranm ere	1	18A St Anne Street Birkenh ead	Rock Bottom Kings Drive	1	122 Derby Road Tranm ere	307 Borough Road, Birkenhe ad
18 Hoose Court Market Street, Hoylak e	1	609 Woodc hurch Road, Prento n	14 Carring ton Street, Birken head	1	7 Ambles ide Avenue Moreto n	3 Plumer Street, Birken head	1	60 Moorla nd Road Tranme re	School House Prento n Park Road, Prento n	1	7 Rockvill e Street Rock Ferry	346 Laird Street, Birken head	1	75 Mount Road Tranme re	Heathe rcroft, 4 Hindert on Drive	1	2 Rake Lane Liscard	309 Borough Road, Birkenhe ad
28 Hoose Court Market Street, Hoylak e	1	42 Hindert on Road , Tranme re	24 Carring ton Street, Birken head	1	2A Alpha Drive Rock Ferry	4 Plumer Street, Birken head	1	47 Cross Hey Avenue Noctor um	85-89 King Street Seacom be	3	34 Demes ne Street Seacom be	356 Laird Street, Birken head	1	28 Greenvi Ile Close Bebingt on	12 Stokesa y	1	193 Pensb y Road Heswa II	321 Borough Road, Birkenhe ad
33-43 Hoose Court Market Street, Hoylak e	11	16 Solway Street , Birkenh ead	25 Carring ton Street, Birken head	1	Flat 2 21 Kingsla nd Road Oxton	4 Plumer Street, Birken head	1	9 Belmon t Road New Brighto n	2 Target Road, Heswall	1	Flat 28, The Grange 506 Old Chester Road Rock Ferry	504 Leaso we Road, Leaso we	1	95 Pensby Road Heswall	20 Castlefi elds Estate	1	Flat 9 1 Stanle y Road New Ferry	78 Dawston e Road
15 Pine Tree Grove, Moret on	1	153 Paterso n Street , Birkenh ead	30 Carring ton Street, Birken head	1	1 Thorbu rn Court Thorbu rn Road New Ferry	5 Plumer Street, Birken head	1		Flat 3 97 estbourne RAo1ad iirkenhead	16		Mana ger's flat, 59 Milner Road, Heswa Il	1	Flat 2 7 Queens Road Rock Ferry	6 Vyner Road South, Birkenh ead	1	49 Rappa rt Road Egrem ont	Newton House 18 WELL LANE
Sandb ourne Stavor dale Road, Moret on	84	91 Victoria Road , Tranme re	34 Carring ton Street, Birken head	1	34 Elderw ood Road Tranme re	6 Plumer Street, Birken head	1		9 Allerton Tranmere		136A Seaban k Road New Brighto n	17 Milner Street, Birken head	1	Flat 6 292 Laird Street Birkenh ead	21 BURDE N ROAD	1	29 Wright Street Egrem ont	7 Hope Street, Birkenhe ad

\GLOBALEUROPE\MANCHESTER\JOBS\270000\270539-00 WIRRAL PLANNING POLICY SUPPORT\03 EMPTY HOMES\TASK 2REPORT\TASK 2 REPORT DRAFT FOR ISSUE WITH APPENDICES ISSUE DOCX

Empty Homes Task 2 Report

	Tranm ere			
1	7	66,	1	20
	Salacre	Collins		Норе
	Terrac	Road		Street
	e	Bidsto		New
	Upton			Brighto
		n		n

1	13 Wellin gton Road Oxton	68, Collins Road Bidsto n	1	Gables End Cottage 1A West Close
1	32 Demes ne Street Seaco mbe	70, Collins Road Bidsto n	1	64 Winder mere Road Noctor um
1	96 Serpen tine Road Liscard	72, Collins Road Bidsto n	1	26 Sherwo od Road Meols
1	78A Trafalg ar Road Egrem ont	74, Collins Road Bidsto n	1	19 Priory Wharf Birkenh ead
1	7 Heywo od	76, Collins Road	1	27 Lyndale Avenue

неуwo	Collins	
od	Road	
Boulev	Bidsto	
ard	n	
Thingw		
all		

Eastha m

5 Stavor dale Road, Moret on	1	7 Oakdal e Road , Seacom be	16 Carring ton Street, Birken head	1	Flat 1 5 Stanley Road New Ferry	7 Plumer Street, Birken head	1	596A New Chester Road Rock Ferry	1 Wilton Road Rock Ferry	20 Milner Street, Birken head	1	2 Brentw ood Street Poulton	Dwellin g House, Calday Grange Gramm ar School Gramm ar School Lane	1	22 Fearnl ey Road Tranm ere	3 BARKER ROAD
23 Trafalg ar Road, Egrem ont	4	3 Arnold Street , Liscard	22 Carring ton Street, Birken head	1	1A Yelvert on Road Tranme re	7 Plumer Street, Birken head	1	22 Castle Street Birkenhead	211a Seavie w Road Liscard	24 Milner Street, Birken head	1	23 Birchw ood Avenue Birkenh ead	Dormy 100 BROOK HURST ROAD	1	8 Devon Avenu e Liscard	The Sundial, 61 CALDY ROAD
25/27 Trafalg ar Road, Egrem ont	1	5 Hill View Drive , Upton	28 Carring ton Street, Birken head	1	99 Palm Grove Oxton	8 Plumer Street, Birken head	1	18 Patten Street Birkenhead	14 St Marks Court Devons hire Road Oxton	32-34 Milner Street, Birken head	2	65 Sumner Road Claught on	77 PIPERS LANE	1	34 Westb ourne Road Birken head	Cedar Cottage, 10 CROFT DRIVE WEST
29/31 Trafalg ar Road, Egrem ont	1	2 Solway Street , Birkenh ead	2 Laird Street, Birken head	1	51 Lyming ton Road Liscard	9 Plumer Street, Birken head	1	61 Bridle Road Eastham	13 Cecil Road Liscard	13 Milner Street, Birken head	1	7 Mather Road Oxton		19	4 Rivers dale Court Meols Drive West Kirby	The Open Arms BIDSTO N AVENUE
33 Trafalg ar Road, Egrem ont	1	47 Guildfo rd Street , Egremo nt	256A Laird Street, Birken head	1	88A Bedfor d Road Rock Ferry	9 Plumer Street, Birken head	1	6 Melloncroft Drive Caldy	3 Clarenc e Road Seacom be	14 Milner Street, Birken head	1	261 Leasow e Road Leasow e			23 Ingleb y Road New Ferry	51 SOUTH PARADE
35 Trafalg ar Road, Egrem ont	1	12 Boulton Avenue , New Ferry	146 Laird Street, Birken head	1	Talbot Ridge 7A Fairclo ugh Lane Oxton	10 Plumer Street, Birken head	1	Flat 6 12 Forest Road Claughton	21 Wright Street Egremo nt	16 Milner Street, Birken head	1	Flat 7 Roselee Court New Chester RoaAd1 Rock Ferry			8A St Anne Street Birken head	9A, 9B, 11A, & 11B WEBSTE R AVENUE

Flat 1 3	1	78,	65	1
Sandclif		Collins	Grove	
fe Road		Road	Road	
Wallase		Bidsto	Wallas	
У		n	ey	
Village			Village	

1	2 Charles ville Court Charles ville Oxton	80, Collins Road Bidsto n	1	2 Mostyn Street Poulton
1	74 Daven ham Avenu e Oxton	41, Collins Road Bidsto n	1	4 Bower House Manors ide Close Upton
1	2 St Johns Road Eastha m	43, Collins Road Bidsto n	1	Flat B 46 Waterl 00 Road New Brighto n
1	76 East Float Quay Dock Road Seaco mbe	45, Collins Road Bidsto n	1	3 Hornby Court Croft Avenue
4	87 Prento n Road East Tranm ere	47, Collins Road Bidsto n	1	18 Hillcrof t Road Poulton

72 Borrow dale Road	1	29 York Road , Poulton	148 Laird Street, Birken head	1	24 Tudor Road Tranme re	11 Plumer Street, Birken head	1	59 Park Road East Birkenhead	Flat 3 70 Park Road SoAu1t h Birkenh ead	18 Milner Street, Birken head	1	63 Holt Road Tranme re	27 Dundo nald Street Birken head	43 Overchu rch Road
68 Town Meado w Lane, Moret	1	10 Newlin g Street , Birkenh ead	242 Laird Street, Birken head	1	2A Alpha Drive Rock Ferry	12 Plumer Street, Birken head	1	10 Birket Close Leasowe	5 Kinglak e Road Egremo nt	22 Milner Street, Birken head	1	26 Orchar d Road Moreto n	17B Beresf ord Road Oxton	16 GORSE LANE
on 11 St Kildas Road, Moret on	1	Flat 2 108 Victoria Road, New Brighto n	142 Laird Street, Birken head	1	2 Alpha Drive Rock Ferry	13 Plumer Street, Birken head	1	20 Pool Bank Port Sunlight	34 Parksto ne Road Tranme re	28 Milner Street, Birken head	1	Flat 4 19 Kingsla nd RoaAd1 Oxton	54 Moorl and Road Tranm ere	2a Ismay Drive
24 Chatha m Road, Rock Ferry	2	1 Middle wood Noctor um Road, Noctor um	134 Laird Street, Birken head	1	10 Shephe rd Close Greasb y	13 Plumer Street, Birken head	1	Home Farm 16 Mill Lane Greasby	10 Seymo ur Street Tranme re	11 Milner Street, Birken head	1	5 Chevert on Close Woodc hurch	Flat 2 26 Rudgr ave Square Egrem ont	2b Ismay Drive
474 New Cheste r Road, Rock Ferry	1	8 Vulcan Close , Claught on	136- 138 Laird Street, Birken head	1	92 New Ferry Road New Ferry	14 Plumer Street, Birken head	1	9 Winstanley Road New Ferry	49 Wether sfield Road Noctor um	30 Milner Street, Birken head	1	62 Westba nk Road Tranme re	83 Hinder ton Road Tranm ere	4a Ismay Drive
476 New Cheste r Road, Rock Ferry	1	Flat 2 32 Elm Grove, Tranme re	140 Laird Street, Birken head	1	Third Floor Flat 24 Hamilt on Square Birkenh	15 Plumer Street, Birken head	1	25 Ivydale Road Tranmere	5 Hartism ere Road Seacom be	36 Milner Street, Birken head	1	12 St Marks Court Devons hire Road Oxton	4 Sycam ore Avenu e Upton	4b Ismay Drive
3 Roches ter Road, Rock Ferry	1	27 Bracke ndale New Hey Road, Woodc hurch	246 Laird Street, Birken head	1	ead 40 Liscard Road Egremo nt	16 Plumer Street, Birken head	1	9 Arrowe Avenue Moreton	10 Allerto n Grove Tranme re	40 Milner Street, Birken head	1	14 Compa ss Court North Drive	28 Demes ne Street Seaco mbe	1a Cliff Drive

1	113 Market Street Hoylak e	49, Collins Road Bidsto n	1	3 Spursto w Close Oxton
1	11A Grosve nor Street Liscard	51, Collins Road Bidsto n	1	52 Parksid e Road Tranme re
1	7 Palatin e Road Seaco mbe	53, Collins Road Bidsto n	1	250 Bedfor d Road Rock Ferry
1	41 Macdo na Drive West Kirby	55, Collins Road Bidsto n	1	18 Ascot Drive Bebingt on
1	47 Albem arle Road Seaco mbe	57, Collins Road Bidsto n	1	94 Mayba nk Road Tranme re
1	5 Lambe th Court Queen s Road Hoylak	59, Collins Road Bidsto n	1	21 Larch Road Tranme re
1	e 17 Whites ide Close Upton	61, Collins Road Bidsto n	1	8 Legh Road New Ferry

7 Roches ter Road, Rock Ferry	1	48 Clover Drive , Bidston	250 Laird Street, Birken head	1	21 Napier Road New Ferry	17 Plumer Street, Birken head	1	24 Lucerne Road Seacombe	54 Poulton Road Seacom be	9 Milner Street, Birken head	1	2 Woodh ey Road Higher Bebingt on	9 Albem arle Road Seaco mbe	1b Cliff Drive
9 Roches ter Road, Rock Ferry	1	8 Wood burn Drive , Gayto n	23 Milner Street, Birken head	1	7 Dee View Road Heswall	17 Plumer Street, Birken head	1	523 Price Street Birkenhead	1 Castlew ay North Leasow e	26 Milner Street, Birken head	1	23 Hamlet Road Liscard	Flat 68 Oxton Road Birken head	2a Cliff Drive
11 Roche ster Road, Rock Ferry	1	15 Mulber ry Road , Rock Ferry	19 Milner Street, Birken head	1	Flat 1 56-58 Market StrAee 1t Birkenh ead	18 Plumer Street, Birken head	1	7 Liege House Manorside Close Upton	7 The Creek Wallase y Village	38 Milner Street, Birken head	1	6 Molyne ux Drive New Brighto n	17 The Woodl ands Upton	2b Cliff Drive
13 Roches ter Road, Rock Ferry	1	39 Howso n Street , Rock Ferry	25 Milner Street, Birken head	1	19 Hampd en Road Tranme re	19 Plumer Street, Birken head	1	4 Carrow Close Moreton	3 Rosedal e Road Tranme re	15 Milner Street, Birken head	1	5 Grange Place Birkenh ead	54 Harro wby Road Tranm ere	3a Cliff Drive
15 Roches ter Road, Rock Ferry	1	27 Onslow Road , New Ferry	29 Milner Street, Birken head	1	50 Craven Street Birkenh ead	19 Plumer Street, Birken head	1	Flat 2, 123 - 125 Grange Road Birkenhead	46 Patricia Avenue Bidston	Morge n Nocto rum Road, Nocto rum	1	73 Cliff Road Liscard	2 Prices Lane Oxton	3b Cliff Drive
17 Roche ster Road, Rock Ferry	1	575 Price Street , Birkenh ead	37 Milner Street, Birken head	1	14 King Street Egremo nt	20 Plumer Street, Birken head	1	Ground Floor Flat 7 Lincoln Drive Egremont	120 Elmswo od Road Tranme re	Belvid	1	7 The Summit Liscard	100 Kings Road Higher Bebing ton	4a Cliff Drive
19-23 Roches ter Road, Rock Ferry	3	Flat 3 631 Boroug h Road, Oxton	21 Milner Street, Birken head	1	Flat 14 140 Reeds Lane Leasow e	21 Plumer Street, Birken head	1	Flat 5 123 - 125 Grange Road West	4 Harrow by Road South Tranme re	Longvi ew, 271 Telegr aph Road, Heswa II	1	97 Fishers Lane Pensby	Flat 5 12 Alexan dra Road Birken head	4b Cliff Drive

1	37 Walker Street Hoylak e	63, Collins Road Bidsto n	1	1 Davent ree Road Liscard
1	17B Park Road West Kirby	65, Collins Road Bidsto n	1	100 Harrow by Road Tranme re
1	3 Fieldw ay Higher Bebing ton	67, Collins Road Bidsto n	1	149 Clevela nd Street Birkenh ead
1	21 Steven son Drive Spital	42, Naylor Road Bidsto n	1	39 Moorla nd Road Tranme re
1	84 Parksid e Road Tranm ere	44, Naylor Road Bidsto n	1	12 Wheatl and Lane Seacom be
1	26 Baysw ater Road Wallas ey Village	46, Naylor Road Bidsto n	1	16 Rose Mount Park Rose Mount ClosAe 1
1	9 Albert Road Oxton	48, Naylor Road Bidsto n	1	12 Beverle y Road New Ferry

25 Roches ter Road, Rock Ferry	1	1 Highfiel d Grove , Rock Ferry	27 Milner Street, Birken head	1	1 Graha m Road West Kirby	21 Plumer Street, Birken head	1	20 Whitfield Street Tranmere	2 Valeria n Road Claught on	296 Telegr aph Road, Heswa II	1	79 Victoria Road Tranme re	36 Curlen der Close Bidsto n	Axholme 76 THURST ASTON ROAD
35-37 Roches ter Road, Rock Ferry	2	Flat 1 83 Egerton Street, New Brighto n	31 Milner Street, Birken head	1	Flat 1 69 Poulton Road Seacom be	22 Plumer Street, Birken head	1	3 Sandringham Close New Ferry	42 Exeter Road Liscard	The Haven Blakel ey Road, Raby Mere	1	62 Brassey Street Birkenh ead	26 Mount Grove Oxton	Gayton House 46 WELL LANE
43 Roches ter Road, Rock Ferry	1	4 Welling ton Road, Oxton	48 Rundle Street, Birken head	1	553 New Chester Road Rock Ferry	22 Plumer Street, Birken head	1	160 Belvidere Road Liscard	19 Lingha m Lane Moreto n	6a Cunar d Avenu e	1	Ground Floor Flat, 165 Poulton RPoaud Iton	17 Elmtre e Court Birken head Road Hoylak e	Manage rs Flat, The Archers MARK RAKE
47 Roches ter Road, Rock Ferry	1	82 Wheatl and Lane, Seacom be	50 Rundle Street, Birken head	1	96 Hillbur n Drive Bidston	23 Plumer Street, Birken head	1	23 Larchwood Drive Higher Bebington	54 Fender View Road Moreto n	6b Cunar d Avenu e	1	49 Storeto n Road Oxton	54 Fairbr ook Drive Bidsto n	WHYTET HORNE 74 CALDY ROAD
51 Roches ter Road, Rock Ferry	1	377- 385 Boroug h Road (379), Oxton	41 Rundle Street, Birken head	1	48 Shore Drive New Ferry	24 Plumer Street, Birken head	1	9 Walby Close Woodchurch	39 Bennet ts Hill Oxton	8a Cunar d Avenu e	1	22 Harland Road Tranme re	39 Manor Road Liscard	56 Bebingt on Road
31-33 Roches ter Road, Rock Ferry	2	15 Curlend er Close , Bidston	4 Carring ton Street, Birken head	1	Flat 14 Rossco urt View Rock Park	25 Plumer Street, Birken head	1	101 Beaconsfield Road New Ferry	6 Victoria Parade New Brighto n	8b Cunar d Avenu e	1	9 Paterso n Street Birkenh ead	67 The Dell Rock Ferry	58 Bebingt on Road
45 Roches ter Road, Rock Ferry	1	298 Old Chester Road , Rock Ferry	6 Carring ton Street, Birken head	1	Flat 7 4 Devons hire PlaAc1 e Oxton	26 Plumer Street, Birken head	1	The Jade Garden 75 Market Street Hoylake	28 Buxton Road Rock Ferry	8 Green Lane, Wallas ey	1	56 Craven Street Birkenh ead	73 Seymo ur Street Tranm ere	60 Bebingt on Road
29 Roches ter	1	33 Parksid e Road	23 Carring ton	1	First Floor Flat 6	27 Plumer Street,	1	40 Stuart Avenue Moreton	140 Ganney s	13 Webst er	1	55 Rodney Street	24a Hoylak e Road	62 Bebingt on Road

\GLOBALEUROPE\MANCHESTER\JOBS\270000\270539-00 WIRRAL PLANNING POLICY SUPPORT\03 EMPTY HOMES\TASK 2REPORT\TASK 2 REPORT DRAFT FOR ISSUE WITH APPENDICES ISSUE DOCX

1	3 Heathe r Brow Claugh ton	50, Naylor Road Bidsto n	1	Flat 2 10 Westbo urne RAo1ad West Kirby
1	4 Alwyn Garden s Moret on	52, Naylor Road Bidsto n	1	7 Jarrow Close Oxton
1	2 Parksid e Road Tranm ere	54, Naylor Road Bidsto n	1	35 Wycliff e Street Rock Ferry

1	10 Grenvil le Drive Pensby	56, Naylor Road Bidsto n	1	Flat 2 3 Sandclif fe Road Wallase y Village
1	27 Chever ton Close Woodc hurch 9	58, Naylor Road Bidsto n	1	29 Mulber ry Road Rock Ferry 27
1	Norma n Road Seaco mbe	60, Naylor Road Bidsto n	1	Station Road Liscard
1	4 Falklan d Street Birken head	62, Naylor Road Bidsto n	1	11 Grove Road Hoylak e
1	Flat 66 New Cheste	64, Naylor Road	1	123 Prento n

Road,		,	Street,		King	Birken			Meado	Avenu		Tranme	Bidsto	
Rock Ferry		Tranme re	Birken		Street Egremo	head			w Road Woodc	е		re	n	
i city		ic	head		nt				hurch					
41	1	41	27	1	Flat 6 5	29	1	36 Kingsville Road	1	15	1	40	3	64
Roches	-	Howso	Carring	-	Stanley	Plumer	-	Higher Bebington	Clydesd	Webst	-	Lucern	Patten	Bebingt
ter		n	ton		Road	Street,		0 0	ale	er		e Road	Street	on Road
Road,		Street,	Street,		New	Birken			Road	Avenu		Seacom	Birken	on noud
Rock		Rock	Birken		Ferry	head			Egremo	e		be	head	
Ferry		Ferry	head			neau			nt	e				
27	1	21	42	1	28	29	1	5 Dee View Road	Flat 15,	17a	1	29	50	66
Roches		Rodney	Carring		Craven	Plumer		Heswall	Wepre	Webst		Woodvi	Frodsh	Bebingt
ter		Street ,	ton		Street	Street,			Court	er		lle	am	on Road
Road,		Tranme	Street,		Birkenh	Birken			43778	Avenu		Road	Street	
Rock		re	Birken		ead	head			Carolin	е		Oxton	Tranm	
Ferry			head						e PlaAc1				ere	
									e Oxton					
49	1	29	12	1	56	31	1	70 Woodchurch	7	17b	1	17	8	29
Roches	Ŧ	Hampd	Bray	Ŧ	Fairway	Plumer	T	Road Oxton	Warren	Webst	1	Wellesl	Snowd	Gramma
ter		en			North			noud Oxton	der			ey	en	r School
Road,		Road,	Street,		Bromb	Street,			Drive	er		Road	Road	
Rock		Tranme	Birken		orough	Birken			Birkenh	Avenu		Liscard	Moret	Lane
Ferry		re	head		•	head			ead	е			on	
5	1	377-	33	1	89	33	1	17 Oakridge Road	39	19a	1	87 The	89	106
Roches		385	Milner		Harrow	Plumer		Bromborough	Wentw	Webst		Woodla	Harro	ALLPORT
ter		Boroug	Street,		by	Street,			orth	er		nds	wby	ROAD
Road,		h Road	Birken		Road	Birken			Avenue	Avenu		Tranme	Road	
Rock		(385),	head		Tranme	head			New	e		re	Tranm	
Ferry		Oxton			re				Brighto	-			ere	
20		22	25			25	4	C Hammer has Dated	n	4.01		24	20	4.0
39 Dechos	1	23 Valanti	35	1	11 Mulber	35	1	6 Harrowby Road	20	19b	1	21 Falldan	28 Nowlin	18
Roches ter		Valenti a Road	Milner		ry Road	Plumer		Egremont	Lancely n Court	Webst		Falklan d	Newlin	BROOKFI
Road,			Street,		Rock	Street,			Mobbe	er		Street	g Street	ELD
Rock		, Hoylak	Birken		Ferry	Birken			rley	Avenu		Birkenh	Birken	GARDEN
Ferry		e	head		i en j	head			Way	е		ead	head	S
- 1		_							Spital					
26	2	Flat 1	14	1	33	37	1	81 Easton Road	23	46	1	49	10	Crafnant
Chatha		19	Bray		Paignto	Plumer		New Ferry	Rappar	Well		Shamro	Melbo	10
m		Westba	, Street,		n Road	Street,			t Road	Lane		ck Road	urne	CROFT
Road,		nk	Birken		Wallase	Birken			Egremo			Claught	Street	DRIVE
Rock		Road,	head		У	head			nt			on	New	
Ferry		Tranme	nead		Village	neuu							Bright	
		re											on	
The	1	14	10	1	Flat 5 5	39	1	28 St James Road	Jay	3	1	28	Flat 2	321a
Abbots		Ascot	Bray		Stanley	Plumer		New Brighton	Myers	Bradm		Croxtet	12	Borough
ford Hotal		Grove,	Street,		Road	Street,			15 Larch	an		h	Alexan	Road,
Hotel		Bebingt	Birken		New	Birken			Larch	Road,		Avenue	dra Poad	Birkenhe
New Cheste		on	head		Ferry	head			Road	Moret		Liscard	Road	ad
CICIC										on				

\GLOBAL\EUROPEMANCHESTERJOBS\270000\270539-00 WIRRAL PLANNING POLICY SUPPORT\03 EMPTY HOMES\TASK 2REPORT\TASK 2 REPORT DRAFT FOR ISSUE WITH APPENDICES ISSUE DOCX

1	r AR1oa d New Ferry 25 Victori a Road Tranm ere	Bidsto n 33, Naylor Road Bidsto n	1	Village Road Prento n 90A Wallase y Village Wallase y Village
1	16 Ash Grove New Brighto n	35, Naylor Road Bidsto n	1	4 Birket Close Leasow e
1	4 Violet Road Claugh ton	37, Naylor Road Bidsto n	1	11 Yew Tree Close Woodc hurch
1	24 Harcou rt Avenu e Seaco mbe	39, Naylor Road Bidsto n	1	Flat 34 Balls Road Oxton
1	42 Grassvi lle Road Tranm ere	41, Naylor Road Bidsto n	1	8 Kingsdo wn Street Tranme re
1	8 Wrenb ury Close Prento n	43, Naylor Road Bidsto n	1	4 Harland Road Tranme re
1	19 Thornt on Street Birken head	45, Naylor Road Bidsto n	1	Flat 1 225 Seavie w RoaAd1 Liscard

r Road, Rock Ferry									Tranme re		Birken head	
Seaco mbe Ferry Hotel Victori a Place, Seaco	1	58 King Street , Egremo nt	55 Rundle Street, Birken head	1	Flat 3 5 Stanley Road New Ferry	12 Rundle Street, Birken head	1	6 Wheatland Lane Seacombe	Flat 4 38 Kingsland RoaAd1 Oxton	52 85 Beresfo rd Road Oxton	270 Claugh ton Road Birken head	Highfield THE MOUNT, HESWAL L, CH60 4RD
mbe Odd Acre Montg omery Hill	1	200 Clevela nd Street , Birkenh ead	11 Belmo nt, Birken head	1	Flat 3 10 Rock Lane West Rock Ferry	14 Rundle Street, Birken head	1	6 Wilton Road Rock Ferry	9 Lowwood Road Tranmere	40 Laird Street Birkenh ead	21 Amble side Close Thing wall	Millhous e Pub 79 Millhous e Lane
46-53, Bridge Court Bridge Road, West Kirby	8	45 Sherloc k Lane , Poulton	14 Belmo nt <i>,</i> Birken head	1	551 New Chester Road Rock Ferry	14 Rundle Street, Birken head	1	28 Water Street Birkenhead	9 Ripon Street Tranmere	Bedsit 1 40 Laird Street Birkenh ead		Top Flat 8 rdale Road Oxton
Bedsits 1-27, Bridge Court Bridge Road, West Kirby	1	Railway 67 St Pauls Road, Rock Ferry	18 Belmo nt, Birken head	1	547 New Chester Road Rock Ferry	16 Rundle Street, Birken head	1	Flat 5 38 Kingsland RoaAd1 Oxton	24 Glover Street Oxton	Bedsit 2 40 Laird Street Birkenh ead		ndish Drive Rock Ferry
Newho Ime China Farm Lane, Newto n	1	105C Church Road , Tranme re	10 Belmo nt, Birken head	1	21 Bethan y Court Moss Hey Spital	18 Rundle Street, Birken head	1	3 Perrin Road Wallasey Village	119 Manor Road Liscard	6 Sycamo re Road Tranme re		Groveland ue Hoylake

\GLOBALEUROPE\MANCHESTER\JOBS\270000\270539-00 WIRRAL PLANNING POLICY SUPPORT\03 EMPTY HOMES\TASK 2REPORT\TASK 2 REPORT DRAFT FOR ISSUE WITH APPENDICES ISSUE DOCX

1	5 Barker Road Irby	47, Naylor Road Bidsto n	1	Flat 5 110 Egerton Park Rock Ferry
1	Wyle Cop 126 Caldy Road Caldy	Rosem ary Cottag e, 131A Milner Road Barnst on,	1	Flat 12 Bebingt on RoAad1 Tranme re CH42 6PU
56	Newho Ime 33 Thurst aston RAo1a d Irby	2, Target Road, Heswa II, Ch60 9Ld Heswa II	1	48 Portlan d Street Birkenh ead
	Flat C 70 Balls Road Oxton	Holly Bank, 53 Farr Hall Drive, Heswa II, Ch60 4Se Heswa	1	Flat C 46 Waterl oo RoaAd1 New Brighto n
	57A Osmas ton Road Prento n	ll Whistli Sands, 15 Dales way	1	34 Waterl oo Road New Brighto n

242	54	12	1	541	20	1	9 Gorsebank Street	41 Mossley Road	Flat 1	6A Grange Mount
	Poulton Road ,	Belmo		New Chester	Rundle		Poulton	Tranmere	Cygnet Court	Birkenhead
	Seacom	nt,		Road	Street,				Watson	
	be	Birken		Rock	Birken				Street	
		head		Ferry	head				Birkenh	
				- /					ead	
	72	16	1	Flat 1	22	1	25 South Parade	4 Rudgrave Place	Flat 2	27 Harrowby Road
	Craven	Belmo		176	Rundle		West Kirby	Egremont	Cygnet	Tranmere
	Street,	nt,		Poulton	Street,				Court	
	Birkenh	Birken		RoaAd1	Birken				Watson	
	ead	head		Poulton	head				Street	
									Birkenh	
									ead	
	48	17	1	66	24	1	30 Poole Road	16 Exeter Road	Flat 3	Middle Flat 9 Eaton
	Argyle	Belmo		Singlet	Rundle		Egremont	Liscard	Cygnet	Road Birkenhead
	Street	nt,		on	Street,				Court	
	South ,	Birken		Avenue	Birken				Watson Street	
	Tranme re	head		Prento	head				Birkenh	
	Te			n					ead	
									eau	
	30	15	1	63	26	1	30 Clifton Road	Flat 11 Somerset House	Flat 4	20 Easton Road
	Argyle	Belmo		Whetst	Rundle		Tranmere	New Chester RoaAd1 Rock	Cygnet	New Ferry
	Street	nt,		one	Street,			Ferry	Court	
	South,	Birken		Lane	Birken				Watson	
	Tranme	head		Tranme	head				Street	
	re			re					Birkenh	
									ead	
	441 Old	20	1	549	28	1	18 Nicola Court	Flat 12 Somerset House	Flat 5	58 Bedford Drive
	Chester	Belmo	_	New	Rundle	_	Penkett Road	New Chester RoaAd1 Rock	Cygnet	Rock Ferry
	Road,	nt,		Chester	Street,		Liscard	Ferry	Court	
	Rock	Birken		Road	Birken				Watson	
	Ferry	head		Rock	head				Street	
		ncau		Ferry	neau				Birkenh	
									ead	
	48	13	1	29	30	1	31 Northbrook	50 Malvern Road	Flat 6	10 Bramble Avenue
	Hindert	Belmo		Allerto	Rundle		Road Poulton	Wallasey Village	Cygnet	Claughton
	on	nt,		n Road	Street,				Court	-
	Road,	Birken		Tranme	Birken				Watson	
	Tranme	head		re	head				Street	
	re	neau			neau				Birkenh	
									ead	
	127	9	1	53	9 St	1	33 Sunfield Road	4 Withington	Flat 7	13 Percy Road
	Seavie	Belmo		Chesnu	Kildas		Moreton	Road Poulton	Cygnet	Seacombe
	w Road	nt,		t Grove	Road,				Court	
									Watson	

| ISSUE | 9 JANUARY 2020

	Heswa II		
14 Cecil Road New Ferry	Cherry Cottag e, Wallra ke Heswa II	1	6 Ingleby Road Liscard
21 Seaton Road Tranm ere	10, Branco te Road Oxton	2	43 Frodsh am Street Tranme re
1 Paters on Street Birken head	165, 167 & 169, Bedfor d Road Rock Ferry	4	14 Rathmo re Close Oxton
4 Cambri dge Road Prento n	45, Grang e Cross Lane Newto n	1	6 The Anzacs New Ferry
14 The Beeche S Highfie Id South Rock Ferry	22-80, Clifton Avenu e Eastha m	28	Flat 2 70 Banks Road West
81 Aspinal I Street Birken head	Glenb ank, 12 Mill Hill Road Irby	1	15 Tennys on Avenue Rock Ferry
96	Kingsway Liscard	93	Bracke n House 63

, Liscard	Birken head		Tranme re	Moret on				Street Birkenh ead		
62 Bracke ndale New Hey Road, Woodc hurch	49 Church Road, Tranm ere	1	70 Holt Road Tranme re	Pine Lodge, 4 Station Road, Heswal I	1	114 Harrowby Road Tranmere	Flat 214 Bebington RAod Rock Ferry	Flat 8 Cygnet Court Watson Street Birkenh ead	Rooklands Thornton Common Road Thornton Hough	76 Ro
103A Church Road , Tranme re	53 Church Road, Tranm ere	1	82 Buchan an Road Egremo nt	Thornri dge Stavor dale Road, Moret on	85	12 The Beeches Highfield South Rock Ferry	33 Upper Brassey Street Birkenhead	Flat 9 Cygnet Court Watson Street Birkenh ead	24 Lea Road Egremont	5 \ C Road
Flat 3 34 King Street, Egremo nt	51 Church Road, Tranm ere	1	18 Holmw ood Avenue Thingw all	10 The Ridge, Heswal	1	Flat 4 7 Salisbury Road New Brighton	Flat 2 70 Park Road SoAu1th Birkenhead	Flat 10 Cygnet Court Watson Street Birkenh ead	6 Well Lane Rock Ferry	20 Lea Wall
54 Holt Hill , Tranme re	Grays wood, 89 Pipers Lane, Heswal	1	543 New Chester Road Rock Ferry	1 Thorne ycroft Street, Birken head	1	42 Port Causeway Bromborough	19 Pelham Road Liscard	Flat 11 Cygnet Court Watson Street Birkenh ead	First Floor Flat 8 Sefton Road New Ferry	4 V C Road
20 Barncro ft Latchw ood Close, Pensby	37 Trafalg ar Road, Egrem ont	1	545 New Chester Road Rock Ferry	3 Thorne ycroft Street, Birken head	1	35 Greenwood Lane Egremont	30 Clee Hill Road Prenton	Flat 12 Cygnet Court Watson Street Birkenh ead	20 Knaresborough Road Liscard	7 \ C Road
92B Market Street , Hoylak e	88 Town Meado w Lane, Moret on	1	8 St Marys Street Liscard	4 Thorne ycroft Street, Birken head	1	Flat 9 1 Demesne StreeAt1 Seacombe	49 Newling Street Birkenhead	Flat 14 Cygnet Court Watson Street Birkenh ead	4a Shrewsbury Road West Kirby	9 N C Road
80 Shrews bury	77 Bermu da	1	Flat 3 32 Elm Grove	5 Thorne ycroft	1	Flat 8 1 Demesne StreeAt1 Seacombe	Flat 8 Royal Court Rock Lane West Rock Ferry	Flat 15 Cygnet Court	37 Rudgrave Square Egremont	

VIGLOBALEUROPEMANCHESTERJOBS/270000/270539-00 WIRRAL PLANNING POLICY SUPPORTIO3 EMPTY HOMES/TASK 2 REPORT/TASK 2 REPORT DRAFT FOR ISSUE WITH APPENDICES ISSUE DOCX

Empty Homes Task 2 Report

Caldy Road Caldy 288

76 Rodney Street Tranmere 288 Poulton Road Poulton

5 Walsingham	Flat 12
Court Liscard	Royal
Road Egremont	Court
	Rock
	Lane
	West
20 Leasowe Road	3
Wallasey Village	Hawtho
	rne
	Cottage
	s Dee
	View
	Road
4 Walsingham	72
Court Liscard	Earlsto
Road Egremont	n Road
	Liscard

39
Highfiel
d South
Rock
Ferry

9 Walsingham Court Liscard Road Egremont 77 Egerton Street New Brighto n

65 Lea Road12EgremontCholsey

Road , Oxton	Road, Moret on		Tranme re	Street, Birken head				Watson Street Birkenh ead	
34 Buxton Road , Rock Ferry	4 Laird Street, Birken head	1	33 Mount Grove Oxton	7 Thorne ycroft Street, Birken head	1	Flat 7 1 Demesne StreeAt1 Seacombe	1B Britannia Road Liscard	37 Ackers Road Woodc hurch	13 Picton Close Oxton
10 Olive Mount , Tranme re	212 Park Road North, Birken head	1	36 Patten Street Birkenh ead	8 Thorne ycroft Street, Birken head	1	Flat 6 1 Demesne StreeAt1 Seacombe	34 Millhouse Close Moreton	58 Laird Street Birkenh ead	100 Willmer Road Tranmere
Middle Flat 671 Boroug h Road, Tranme re	214 Park Road North, Birken head	1	18 Craven Street Birkenh ead	9 Thorne ycroft Street, Birken head	1	Flat 5 1 Demesne StreeAt1 Seacombe	152 Argyle Street South Tranmere	Bedsit 3 40 Laird Street Birkenh ead	364 Laird Street Birkenhead
26 Paterso n Street , Birkenh ead	19 Belmo nt, Birken head	1	32 Stanley Road New Ferry	11 Thorne ycroft Street, Birken head	1	Flat 4 1 Demesne StreeAt1 Seacombe	92 Harrowby Road Tranmere	Flat 2 The Village Bebingt on	31 Challis Street Bidston
34 Vincent Naught on Court Rodney Street, Tranme	Rose Cottag e Poulto n Road, Spital	1	151 Paterso n Street Birkenh ead	12 Thorne ycroft Street, Birken head	1	Flat 3 1 Demesne StreeAt1 Seacombe	1B Addington Street Seacombe	58 Norma n Street Birkenh ead	9 Larch Road Tranmere
re 25 Ilcheste r Road , Seacom be	Woodc ote, 25 Sandy Lane North, Irby	1	44 Worces ter Road Bidston	13 Thorne ycroft Street, Birken head	1	Kilburn House 33 Penkett Road Liscard	31 Tancred Road Liscard	324 Park Road North Birkenh ead	11 Percy Road Seacombe
53 Liscard Road , Egremo nt	Heathe rs, 14 Gayton Road, Gayton	1	Flat 1 10 Rock Lane West Rock Ferry	14 Thorne ycroft Street,	1	168 Rodney Street Tranmere	157a Laird Street Birkenhead	139 Withen s Lane Liscard	19 Napier Road New Ferry

Empty Homes Task 2 Report

> Close Upton

5 Haddon Drive Flat 3 3 Pensby Mount Pleasan At 1Road New 7 25A Bennetts Hill Oxton Kimberl ey Road Liscard 21 Charlotte 41 Road Egremont Stringh ey Road Egremo nt 67 Cliff Road 845 Liscard Corpor ation

23 Wallacre Road Wallasey Village

8 Fearnley Hall The Woodlands Tranmere

62 Frodsham Street Tranmere Flat D 61 Bidston Road Oxton

Road Birkenh ead

34a

Seavie w Road Liscard

12 Shakes peare Avenue Rock Ferry

Birken

head

3 Warrin gton Street , Tranme re	294 Telegr aph Road, Heswal I	1	8A Curzon Road Hoylak e	15 Thorne ycroft Street, Birken head	1	Flat 1 33 Penkett Road Liscard	41 Mount Road Tranmere	69 Oakdal e Avenue Seacom be	168a Borough Road Seacombe
32 Parksid e Road , Tranme re	19 Lang Lane, West Kirby	1	Flat 1 72 Park Road South Birkenh ead	17 Thorne ycroft Street, Birken head	1	Flat 2 33 Penkett Road Liscard	8 Manor Road Liscard	6 The Beeche s Highfiel d South Rock Ferry	10 Dundonald Street Birkenhead
Flat 1 13 Queens Road, Rock Ferry	41618 Carring ton Street, Birken head	2	23 Gulls Way Heswall	19 Thorne ycroft Street, Birken head	1	18 Thingwall Drive Irby	12 Gresford Avenue Newton	35 Wakefi eld Drive Leasow e	9 Percy Road Seacombe
Flat 3 38 Kingsla nd Road, Oxton	18-20 Carring ton Street, Birken head	2	14 Heathfi eld Road Oxton	20 Thorne ycroft Street, Birken head	1	28 The Summit Liscard	Flat 7 Regency Court Rock Lane West Rock Ferry	40 Newlin g Street Birkenh ead	Hamelin 7 Pipers Lane Heswall
51 A Column Road, Newto n	252 Laird Street, Birken head	2	Flat 1 9 Allerto n Road Tranme re	21 Thorne ycroft Street, Birken head	1	2 Mount Grove Oxton	22 St Marks Court Devonshire Road Oxton	24 Newlin g Street Birkenh ead	Flat 70 Martins Lane Liscard
55 Albema rle Road , Seacom be	1A-1B Richar d Chubb Drive, Egrem	2	Flat 8 4 Devons hire Place Oxton	23 Thorne ycroft Street, Birken head	1	27 Westdale Road Rock Ferry	39 Maybank Road Tranmere	Flat 5 Toront o Court Toront o Mews Seacom be	14 Cavendish Street Birkenhead
44 Priory Wharf , Birkenh ead	ont 165- 167 Bedfor d Road,	2	Flat 6 4 Devons hire Place Oxton	24 Thorne ycroft Street,	1	43 Maybank Road Tranmere	25 Ilford Avenue Poulton	119A Poulton Road Poulton	44 Hinderton Road Tranmere

| Issue | 9 January 2020

VIGLOBALEUROPEMANCHESTERJOBS/270000/270539-00 WIRRAL PLANNING POLICY SUPPORTIO3 EMPTY HOMES/TASK 2 REPORT/TASK 2 REPORT DRAFT FOR ISSUE WITH APPENDICES ISSUE DOCX

Empty Homes Task 2 Report

48 Frodsham Street Tranmere	10 Ecclesh all Road New Ferry
25 Harland Road Tranmere	Flat 2 13 Poulton Road Seacom be
49 Annesley Road Poulton	47 Derby Road Tranme re
8 Walsingham Court Liscard Road Egremont	4 Belgrav e Avenue Liscard
Flat 2 3 Lorne Road Oxton	Napps Croft 21 Downh am RoAad1 North
30 Boundary Road Newton	Heswall 41 Bermud a Road Moreto n
79 Tern Way	2 East

Moreton

2 East Way Moreto n

	Rock Ferry			Birken head					
115 Priory Wharf , Birkenh ead	36-40 Carring ton Street, Birken head	3	Flat 2 154 Falklan d Road Egremo nt	25 Thorne ycroft Street, Birken head	1	7 Sullivan Avenue Upton	5 Yew Tree Court Highfield South Rock Ferry	15 Howbe ck Court Bidston Road Oxton	88 Grassville Road Tranmere
24 Norwo od Road , Poulton	49-53 Rundle Street, Birken head	3	23 Devons hire Road Liscard	27 Thorne ycroft Street, Birken head	1	21 Clifford Street Birkenhead	35 lvy Lane Moreton	7 Hoyle Court Trinity Road Hoylak e	30A New Ferry Road New Ferry
179 Poulton Road , Poulton	43-47 Rundle Street, Birken head	3	3 Kinross Road Wallase y Village	29 Thorne ycroft Street, Birken head	1	3 Holt Avenue Moreton	64 Albemarle Road Seacombe	14 Litherla nd Avenue Moreto n	Elm Tree Cottage 12A Rocky Lane Heswall
14 Adelaid e Street , Poulton	72A & 86A Town Meado W Lane, Moret on	8	Flat 2 9 Allerto n Road Tranme re	31 Thorne ycroft Street, Birken head	1	Flat 3 7 Queens Road Rock Ferry	11 St Marks Court Devonshire Road Oxton	55A Woodc hurch Road Oxton	312 Upton Road Noctorum
26 Prospe ct Vale , Liscard	21-31A Webst er Avenu e, Egrem ont	12	Flat 1 4 Devons hire Place Oxton	33 Thorne ycroft Street, Birken head	1	77 Craven Street Birkenhead	54 Church Street Birkenhead	12 Silverb urn Avenue Moreto n	17 Valerian Road Claughton
157 Price Street , Birkenh ead	25-107 (odds only) Thors way, Rock Ferry	42	26 St Peters Mews Rock Ferry	35 Thorne ycroft Street, Birken head	1	8 Morley Road Poulton	8 Sidney Avenue New Brighton	447 Old Chester Road Rock Ferry	37 Alderley Road Hoylake
37 Wentw orth Drive ,	Melros e Stavor dale Road,	84	124 Elmswo od Road	37 Thorne ycroft Street,	1	40 Riviera Drive Rock Ferry	60 Wright Street Egremont	35 Grove Street New Ferry	4 Alton Court Alton Road Oxton

\GLOBALEUROPE\MANCHESTER\JOBS\270000\270539-00 WIRRAL PLANNING POLICY SUPPORT\03 EMPTY HOMES\TASK 2REPORT\TASK 2 REPORT DRAFT FOR ISSUE WITH APPENDICES ISSUE DOCX

Empty Homes Task 2 Report

60 Withens Lane Liscard	21C Osborn e Road Birkenh ead
60 Mill Lane Liscard	180 Mossla nds Drive Wallase
25 Sandy Lane West Kirby	y Village 107 Manor Road Liscard

62 Mill Lane	34
Liscard	Mavis
	Drive
	Woodc
	hurch

30 St Peters	20
Mews Rock Ferry	Browni
	ng
	Avenue
	Rock
	Ferry

16 Clive Road Oxton

Poulton

3 May

Avenue

101 Albany Road Rock Ferry

77 Burford Avenue Liscard

Bromb orough	Moret on		Tranme re	Birken head					
3 Thorbu rn Court Thorbu rn Road, New Ferry	Flamba rds New Hey Road, Woodc hurch	103	39 Cross Hey Avenue Noctor um	38 Thorne ycroft Street, Birken head	1	1 Lloyd Avenue Birkenhead	94 Harrowby Road Tranmere	71 Bermu da Road Moreto n	30 New Ferry Road New Ferry
4 Thorbu rn Court Thorbu rn Road, New Ferry	42 Sea Road	1	52A Liscard Road Egremo nt	39 Thorne ycroft Street, Birken head	1	Redcroft 18 Meols Drive Hoylake	11 Manor Hill Claughton	20 Newlan d Drive Liscard	33 Grove Road Hoylake
5 Thorbu rn Court Thorbu rn Road, New Ferry	Wishin g Gate Mount Road, Higher Bebing ton	1	Flat 2 10 Rock Lane West Rock Ferry	40 Thorne ycroft Street, Birken head	1	10 Rufford Road Poulton	73 Northbrook Road Poulton	2B Devera ux Drive Poulton	143 Home Farm Road Woodchurch
6 Thorbu rn Court Thorbu rn Road, New Ferry	92 Oldfiel d Road	1	8 Seaban k Avenue Egremo nt	42 Thorne ycroft Street, Birken head	1	6 Castlerigg Court Prospect Road Prenton	12 Wheatland Lane Seacombe	Flat B 68 Balls Road Oxton	12 Mereheath Moreton Wirral
9 Thorbu rn Court Thorbu rn Road, New Ferry	9 Irbysid e Road	1	Flat 2 72 Park Road South Birkenh ead	44 Thorne ycroft Street, Birken head	1	22 Kings Court Hoylake	36 Westbourne Road Birkenhead	11 Somerv ille Close Bromb orough	General Trading Store 90 Bidston Avenue Claughton
10 Thorbu rn Court Thorbu	16 Sandy Lane North	1	24 Leomin ster Road Liscard	23 Vyner Road South,	1	21 Seabank Road Egremont	10 Lever Avenue Seacombe	11 Salisbur y Drive New Ferry	8 The Groves Beresford Road Oxton

\GLOBALEUROPE\MANCHESTER\JOBS\270000\270539-00 WIRRAL PLANNING POLICY SUPPORT\03 EMPTY HOMES\TASK 2REPORT\TASK 2 REPORT DRAFT FOR ISSUE WITH APPENDICES ISSUE DOCX

7 Woodchurch	Flat 15
Lane Prenton	12 Balls
	Road
	Oxton

Flat 7 32	Flat 1
Christchurch	60
RAo1ad Oxton	Market
	Street
	Birkenh
	ead

Flat D 70 Balls	Flat 1
Road Oxton	12 Balls
	Road
	Oxton

24 Rice Lane	71
Egremont	Mayba
	nk
	Road
	Tranme
	re

56 Birkenhead	Flat 14
Road Seacombe	12 Balls
	Road
	Oxton

Brockenhurst	34
Dale End Road	Homes
Barnston	pray
	House
	8

rn Road, New Ferry			Bidsto n					
Apartm ent 22 Pier House Tower Promen ade, New Brighto	21 Farr Hall Drive	1	107 New Chester Road New Ferry	181	Ground Floor 69 Woodchurch LAne Prenton	43A Arrowe Park Road Upton	2 Brother ton Close Bromb orough	9 Bankville Road Tranmere
n 1 Mumsf ord Grove , Meols	104 Vyner Road South	1	98 Whitfield Lane Barnston		First Floor 69 Woodchurch LAne Prenton	31 Woodville Road Oxton	15 Hilton Grove West Kirby	10 Challis Street Bidston
6 Egan Court Price Street, Birkenh	Grange Cottag e Pinetre e Drive	1	14A Market Street Hoylake		39 Saltburn Road Wallasey Village	1 Connaught Way Birkenhead	2 Richmo nd Way Thingw all	30 Patricia Avenue Bidston
ead 152 Rodney Street , Tranme re		355	50 Laird Street Birkenhead		35 Brentwood Street Poulton	3 Woodville Road Oxton	52 Westbo urne Road West Kirby	North Star Public House 294 Laird Street Birkenhead
3 Egan Court Price Street, Birkenh ead			24 Sherlock Lane Poulton		8 Hinderton Road Tranmere	Flat 3 10 King Street Egremont	98 Thorns Drive Greasb y	38 Hornby Avenue Bromborough
257 A Poulton Road, Poulton			58 Westbank Road Tranmere		2 Rice Hey Road Egremont	9 Kingsway Higher Bebington	Apartm ent 7 Pier House Tower Promen ade	29 Portland Street Birkenhead
51 The Meado w ,			49 Grove Road Hoylake		Top Flat 161 Laird Street Birkenhead	82 Rock Lane East Rock Ferry	11 Liddell Court	6 Duncan Drive Greasby

Empty Homes Task 2 Report

Riversd ale RoaAd1 West Flat 7, Somerset First House New Floor Chester Road Flat 8 Rock Ferry Kings Mount

7 Brockley Avenue New Brighton	12 Balmor al Garden s Prento n Hall RoaAd1 Prento
14 Larcombe Avenue Upton	n 62 Trinity Road Hoylak e
3 Westwood Court Waterford Road Oxton	47 Bridle Close Beechw ood
12 Windsor Street New Brighton	Flat 4 5 Palm Grove Claught on
5A Tynwald Road West Kirby	16 Village Mews Wallase y Village
5 Oakland Vale New Brighton	182 Plymya rd

Woodc hurch				Cross Lane	
				Wallase	
				У	
				Village	
Willow Farm	73 Paterson Street Birkenhead	Flat 167 Laird Street Birkenhead	84 Rock Lane East Rock Ferry	1 Lichfiel	83 Inglemere Road Rock Ferry
Thornt	Birkenneau	Street Birkenneau	ROCK FEITY	d	Rock Perry
on				Street	
Commo				New	
n Road,				Brighto	
Thornt				n	
on					
Hough					
34	46 Woodville	FLAT 2 Flat 2	86 Rock Lane East	4 22	129 Priory Wharf
Lancely	Road Oxton	Grosvenor Road	Rock Ferry	Oak	Birkenhead
n Court				Bank	
Mobbe rley				Church Road	
Way,				Nodu	
Spital					
77	Flat 3 72 Park	86 Raffles Road	88 Rock Lane East	38	32 Sandbrook
Alderle	Road South	Tranmere	Rock Ferry	Osborn	Court Sandbrook
y Road	Birkenhead		-	e Court	Lane Moreton
,				Central	
Hoylak				Road	
e				Port	
				Sunligh	
21			00 Deals Lana Fast	t	
21 Roches	Flat 6 72 Park Road South	Flat 3 3 Grosvenor RoaAd1	90 Rock Lane East Rock Ferry	5 Flower	53 Priory Wharf Birkenhead
ter	Birkenhead	Birkenhead	NockTerry	mead	Birkeimeau
Road ,	birkennedd	Dirkennedd		Close	
Rock				Meols	
Ferry					
17	72 Poulton Road	25 Oakmere Close	92 Rock Lane East	The	Flat 2 98 Oakdale
Roches	Seacombe	Leasowe	Rock Ferry	Coach	Road Seacombe
ter				House	
Road,				4	
Rock				Blakele	
Ferry				y Dell Baby	
				Raby Mere	
11	Flat 1 3 Grosvenor	32 Briardale Road	94 Rock Lane East	Flat 7	15 Rectory Close
Roches	Road Birkenhead	Higher Bebington	Rock Ferry	52	Tranmere
ter		00	,	Talbot	
Road,				House	
Rock				Mather	
				Road	
Ferry 7	Flat 5 72 Park	53A Eltham Green	96 Rock Lane East	Manor	14 Westbourne
, Thorbu	Road South	Woodchurch	Rock Ferry	Farm	Road Birkenhead
rn	Birkenhead			Barnsto	

VIGLOBALLEUROPEMANCHESTERJOBS/270000/270539-00 WIRRAL PLANNING POLICY SUPPORTIO3 EMPTY HOMES/ITASK 2 REPORT/TASK 2 REPORT DRAFT FOR ISSUE WITH APPENDICES ISSUE DOCX

Empty Homes Task 2 Report

Avenue Eastha m

49 Parkside Road Tranmere 20 Hanove r Close Claught on

5 Meadway	2
Liscard	Woodfi
	eld
	Avenue
	Higher
	Bebingt
	on
65 Cleveley Road	120A
Meols	Market
	Street
	Hoylak
	e

1 Torrington Road Liscard 88 Market Street Hoylak e

14 Royden House2 ElmPark Road NorthGroveBirkenheadTranmere

Flat A 70 Balls Road Oxton 4 Sussex Close Pensby

33 Guildford Street Egremont 35 Denton Drive

Court				n Road	
Thorbu				Barnsto	
rn				n	
Road,					
New					
Ferry					
26	20 Patten Street	51A Eltham Green	581 Old Chester	3	62 Manor Drive
Grosve	Birkenhead	Woodchurch	Road Higher	Wroxha	Upton
nor			Bebington	m Close	
Road,				Upton	
Birkenh					
ead					
7	21 Gainsborough	82 Holt Road	583 Old Chester	Flat,	8 Riverside West
Gautby	Road Upton	Tranmere	Road Higher	217	Kirby
Road,			Bebington	Seaban	
Bidston				k Road	
				New	
				Brighto	
				n	
45A	Flat 2 97	Flat 3 15 Douglas	10 Fairfield Road	33	51 Prenton Road
Arrowe	Westbourne Road	StreeEtP01	Tranmere	Rowso	East Tranmere
Park	Birkenhead	Birkenhead		n	
Road,				Street	
Upton				New	
				Brighto	
				n	
Flat A	364 Park Road	Flat 1 123 - 125	5 Brinsworth	1	22 Townsend
34	North Birkenhead	Grange Road West	House Grosvenor	Homeb	Street Bidston
Liscard		C	Road Claughton	ank	
Road,			0	House	
Egremo				Bidston	
nt				Road	
				Oxton	
49	24 Patten Street	7 Harrington View	24/26 King Street	Flat 15	Flat 1, Ground
Merton	Birkenhead	Seabank Road	Egremont	The	Floor Flat 24
Road,		Egremont	0	Pavilion	Village Road
Liscard		5		S	Heswall
				Talbot	
				Road	
63	30 Patten Street	28 Lucerne Road	374 Old Chester	Flat 8	46 Albemarle Road
Albany	Birkenhead	Seacombe	Road Rock Ferry	The	Seacombe
Road				Pavilion	
(First				S	
Floor				Talbot	
Flat) ,				Road	
Rock					
Ferry					
47	41 Claughton	52 Church Street	Flat 1 18 Queens	15	2C Queens Court
Poulton	Drive Poulton	Birkenhead	Road Rock Ferry	Swan	Queens Road
Road ,				Court	Hoylake
/				Woodc	,

Empty Homes Task 2 Report

Egremo nt

23 Fender Court New Hey Road 180 Birkenhead Road Meols	16 Mossy Bank Road Egremo nt 41 Rathmo re Road Oxton
46 Heathbank Avenue Irby	14 Arno Road Oxton
7 Birket Close Leasowe	5 Marksw ay Pensby
16 Lower Green Woodchurch	37 Rakersfi eld Road New Brighto
100 Claughton Road Birkenhead	n 45 Rocklan ds Avenue Higher Bebingt on

63 Forest Road First Meols Floor Flat 8 Windso

Seacom be				hurch RoaAd1 Prento n	
12 Cumbe rland Road (Flat 4) , New Brighto	Flat 2 56 Saughall Road Saughall Massie	4 Grange Mount Birkenhead	16 Dinmore Road Liscard	101 Buchan an Road Egremo nt	Sylvandale 191 Spital Road Bromborough
n 8 Thorbu rn Court Thorbu rn Road, New	19 Lathom Avenue Liscard	128 Price Street Birkenhead	22 Cotswold Road Prenton	84 Littleda le Road Egremo nt	17 Boswell Road Prenton
Ferry 9 Mayba nk Road , Tranme re	43A Poulton Road Seacombe	15 Harrowby Road Tranmere	75 Woodchurch Lane Prenton	2 Rosebe ry Court Rosebe ry Avenue Liscard	146 New Hey Road Woodchurch
34 King Street (Flat 1) , Egremo	Flat 4 72 Park Road South Birkenhead	75 Harrowby Road Tranmere	26 Quigley Street Tranmere	4 Wobur n Road Liscard	Flat 2 1 Virginia Road New Brighton
nt 8 Crosfiel d Road , Poulton	64 Rodney Street Tranmere	Flat, 50 Liscard Road Egremont	32 Patten Street Birkenhead	Flat 3 2 Ash Road Tranme re	2 Sandhey Road Meols
16 Hawtho rn Lane , Bromb orough	4 Sussex Close Pensby	2 Kingsmead Road South Oxton	48 Westbourne Road Birkenhead	14 Mallab y Street Birkenh ead	61 Lea Road Egremont
Flat 3 Sandba nks The	77 Pasture Avenue Moreton	65 Brassey Street Birkenhead	60 Littledale Road Egremont	40 Oakwo od	18 Richmond Street New Brighton

| ISSUE | 9 JANUARY 2020

Empty Homes Task 2 Report

	r Close Greasb y
35 Kale Close West Kirby	8 Pinfold Pinfold Lane West Kirby
65 Parkside Road Bebington	65 Whitfiel d Lane Heswall
33 Mulberry Road Rock Ferry	50 Livingst one Road Leasow e
96 Slingsby Drive Upton	11 Poulton Road Seacom be
19 Dawson	4
Avenue Birkenhead	Beechw ood Avenue Wallase y Village
5 Poplar Terrace New Brighton	4A Beechw ood Avenue Wallase y Village
Flat B 1 Grange Mount	14 Francis
Birkenhead	Avenue

Kings				Drive	
Gap,				Bidston	
Hoylak				Didston	
e					
43	56 Gorsefield	12 Patten Street	163 East Float	12	33 Raffles Road
Elmswo	Road Oxton	Birkenhead	Quay Dock Road	Mulber	Tranmere
od	Nodu Oxton	Dirketifiedd	Seacombe	ry Road	humere
Road,			Scacombe	Rock	
Tranme				Ferry	
re				leny	
3	111 Craven Street	242 Claughton	89 Grasswood	41	First Floor Flat 55
Moorla	Birkenhead	Road Birkenhead	Road	Town	Malpas Road
nd			Woodchurch	Lane	Liscard
Road,				Higher	
Tranme				Bebingt	
re				on	
Shop	8 Exeter Road	Flat 2 15 Douglas	Flat 4 292 Laird	2	22 Rose Mount
47A	Liscard	StreeEtP03	Street	Orchar	Park Rose Mount
Arrowe		Birkenhead	Birkenhead	d Place	Close Oxton
Park				Bromb	
Road,				orough	
Upton					
. 4	53 Willmer Road	Flat 1 31	78 Town Road	4	Flat B 101 Rowson
Mersey	Tranmere	Devonshire	Tranmere	Bexley	Street New
view ,		REoaPd03 Oxton		Court	Brighton
Higher				Chetwy	5
Bebingt				nd	
on				Road	
				Oxton	
31	Flat 1 34	29 Brunswick	Flat 2 292 Laird	11	1 Roxburgh Avenue
Tudor	Sandstone Drive	Mews Birkenhead	Street	Dawpo	Tranmere
Road,	Newton		Birkenhead	ol	
Tranme				Cottage	
re				S	
				Telegra	
				ph	
				Road	
				Caldy	
Flat 2	18 Haydock Road	539 Price Street	Flat 1 97	5	3 Victoria Drive
34 King	Egremont	Birkenhead	Westbourne	Dunrav	West Kirby
Street,			RAo1ad	en	
Egremo			Birkenhead	Road	
nt				West	
				Kirby	
11	13 The Wiend	89 Bedford Road	40 Clarence Road	7A	1 Darmonds Green
Seafiel	Tranmere	Rock Ferry	Seacombe	Hilbre	West Kirby
d Road				Road	
, New				West	
Ferry				Kirby	
Flat 1A	301 Spital Road	17 Holt Hill Terrace	Flat 2 3 Waterloo	91	30 Rufford Road
18	Bromborough	Tranmere	Road New	Arrowe	Poulton
Bidston			Brighton	Park	

| Issue | 9 January 2020 \GLOBAL\EUROPE\MANCHESTER\JOBS\2700001270539-00 WIRRAL PLANNING POLICY SUPPORTI03 EMPTY HOMES\TASK 2/REPORT\TASK 2 REPORT DRAFT FOR ISSUE WITH APPENDICES ISSUE DOCX Empty Homes Task 2 Report

Moreto n

3 Linden Grove 40 New Brighton Stuart Avenue Moreto n 16 Victoria Road 31 Tranmere South Road West Kirby 94-94A Bidston 51 Avenue Derby Claughton Road Tranme re The Wilderness 78 32 Quarry Road Gautby AE1ast Heswall Road Bidston 3 Kingsdale 15

Avenue Rock Patricia Ferry Avenue Bidston

10 4 Springfield Avenue Newton Portlan d Street Birkenh 10 Norton Road 5 Brow West Kirby

Flat B 70 Balls Road Oxton ead

Road Bidston

12 Gordon Road

Road, Oxton				Road Upton	
2 Thorbu rn Court Thorbu rn Road,	Flat 2 4 Devonshire Place Oxton	91 Bedford Road Rock Ferry	34 Belmont Drive Pensby	11 The Beacon s South Drive Gayton	171 Seabank Road New Brighton
New Ferry GFF 63 albany Road, Rock Ferry	28 Patten Street Birkenhead	93 Bedford Road Rock Ferry	Greenacre Court Residential Ho8m Meeols Drive Hoylake	2 The Village Bebingt on	38 Charlotte Road Egremont
2 Glyn Road , Liscard	7 Mossy Bank Road Egremont	4 Cresson Bidston Road Oxton	52 Broadway Greasby	2 The Village Bebingt on	239 Leasowe Road Leasowe
77 Grove Road , Rock Ferry	199 Beckwith Street Birkenhead	58 Faversham Way Rock Ferry	26 Rappart Road Egremont	2 The Village Bebingt on	Flat 3 15 Lawrence Court Highfield South
13 Victoria Road , Tranme	Flat 2 12 Alexandra Road Birkenhead	60 Faversham Way Rock Ferry	74 Derby Road Tranmere	2 The Village Bebingt on	Flat 15A Broadway Higher Bebington
re 12 Thorbu rn Court Thorbu rn Road, New	Flat 9 137 Borough Road Seacombe	34 Windsor Street New Brighton	Flat 8 Somerset House New Chester RoaAd1 Rock Ferry	2 The Village Bebingt on	7C Holland Road Egremont
Ferry 17 Queens wood Avenue , Higher Bebingt on	2B Briardale Road Seacombe	240 Claughton Road Birkenhead	34 Bishop Road Poulton	11 Banff Avenue Eastha m	107 Liscard Road Liscard

VIGLOBALEUROPEMANCHESTERJOBS/270000/270539-00 WIRRAL PLANNING POLICY SUPPORTIO3 EMPTY HOMES/TASK 2 REPORT/TASK 2 REPORT DRAFT FOR ISSUE WITH APPENDICES ISSUE DOCX

Empty Homes Task 2 Report

New

	Brighto
	n
48 Burford	52 Park
Avenue Liscard	Road
	North
	Birkenh
	ead

66 Durley Drive	Flat 1 5
Prenton	Palm
	Grove
	Claught
	on
89 Cheviot Road	1
Prenton	Ingleby
	Road
	Liscard
30 Radley Road	10 Clive
Liscard	Road
	Oxton

184 Tollemache Road Birkenhead

6 Edenhurst Avenue Egremont

47 Gilroy Road Newton 44 Highgre en Road Oxton Flat 58 Argyle Street AS1out h Tranme re

12 Ashfiel d Crescen t Bromb orough

539 New Chester Road , Bromb orough	51B Poulton Road Seacombe	39 Edith Road Seacombe	6 Lever Avenue Seacombe	55 Wheatl and Lane Seacom be	7 Seaview Avenue Liscard
	Flat 1 15 Douglas Street Birkenhead	3 Clifton Road Tranmere	83 Grosvenor Road Claughton	3 Witley Close Moreto n	42 Cedar Avenue Higher Bebington
	108A Argyle Street Birkenhead	35 Hinderton Road Tranmere	40 Harrowby Road Tranmere	Ground Floor Flat, 5 Meols DriveH oylake	70 Royden Road Upton
	Flat A, 23 Hamilton Square Birkenhead	15 Kings Court Kings Mount Oxton	25 Brentwood Street Poulton	26 Crofton Road Tranme	105 Fishers Lane Pensby
	Flat 4 15 Douglas Street Birkenhead	Flat 2 43 Brougham Road Seacombe	Flat 1 82 Birkenhead RAod Seacombe	re 15 Charlot te Road Egremo nt	2 Sandridge Road Pensby
	Flat D 23 Hamilton Square Birkenhead	3 Richmond Street New Brighton	Ballynanty Court Residential Ho1m Heertford Drive Egremont	Premie r Care Ltd 43683 Clifton Crescen t	Ground Floor Flat 2 5 Euston Grove Birkenhead
	204 Cleveland Street Birkenhead	495 Old Chester Road Rock Ferry	58 Bridle Road Eastham	10 Gordon Road New Brighto n	206 Cleveland Street Birkenhead
	34 The Grove Poulton	Flat 46 King Street Egremont	10 Paterson Street Birkenhead	30 Portlan d Street Birkenh ead	9 Frankby Road Meols

33 Ridgemere Maison Road Pensby ette 225 Seavie w RoaAd1 Liscard CH45 4PD 87 Flat 3 53 Grange MounAt 1 Downh Birkenhead am Road Tranme re 129 Brimstage 24 **Road Barnston** Briardal e Road Oxton 3 68 Church Road Tranmere Pasture Road Moreto n 73 Brookhurst 50 Avenue Mossla Bromborough nds Drive Wallase у Village 9 Tilston Road 30 Liscard Winche ster Drive Liscard 9 Heys Avenue 35 Bromborough Sudwor th Road New Brighto n

7 Grampian Avenue Moreton 106

Laird Street Birkenh ead

26 Harrowby Road Tranmere	20 Sherlock Lane Poulton	41A Arrowe Park Road Upton	24 Aylsha m Drive Upton	5 Stonehill Avenue Bebington
First Floor Flat 8 Lorne Road Oxton	19 Frodsham Street Tranmere	Flat 15 Somerset House New Chester RoaAd1 Rock Ferry	West	30 Rocklands Avenue Higher Bebington
27 Buccleuch Street Birkenhead		38 Larch Road Tranmere	Gayto n House 46 Well Lane Gayto n	Stone Court Ingestre Road Oxton
18 Avon Street Birkenhead		10 Churchill Avenue Birkenhead	34 Nursery Close Oxton	20 Alfred Road Oxton
43 Menai Street Birkenhead		103 Harrowby Road Tranmere	Flat 1 2 Ash Road Tranme re	7 Alexandra Road Birkenhead
30 Paterson Street Birkenhead		10 Mersey Walk Tranmere	2 Rose Mount Park Rose Mount ClosAe 1 Oxton	37 Rivington Road Poulton
38 Lincoln Street Birkenhead		Flat 1 292 Laird Street Birkenhead	Flat 4 6 Hamilt on SquaEr Birkenh ead	Flat 3 132 Mill Lane Liscard
208 Cleveland Street Birkenhead		48 Gautby Road Bidston	14 Willme r Road Tranme re	21 Prospect Vale Liscard

| Issue | 9 January 2020 VIGLOBALEUROPEMANCHESTERJOBS/270000/270539-00 WIRRAL PLANNING POLICY SUPPORTIO3 EMPTY HOMES/TASK 2 REPORT/TASK 2 REPORT DRAFT FOR ISSUE WITH APPENDICES ISSUE DOCX

114 Parksid e Road Bebingt on	5 Spencer Avenue Moreton
14 Beech Road Higher	Flat 3 Broadway Higher BebingtonCH63
Bebingt on 21	28A Bebington
Gothic Street Rock Ferry	Road Tranmere
Flat 2 112 Rodney StreAet 1	12 Newling Street Birkenhead
Tranme re Flat 2 26 Hampd	61A Seaview Road Liscard
en RoaAd1 Tranme re	
4 Rowson Street New Brighto n	8E North Drive New Brighton
3 William Street Seacom be	53 Oakleigh Grove Bebington
52 Primros e Road Claught	155 Leasowe Road Wallasey Village

Claught on

14 Kenilworth Road Egremont	16 Malvern Road Wallasey Village	34 Gothic Street Rock Ferry	57 Murrayfield Drive Leasowe
53 Wright Street Egremont	Flat 4 8 Caroline Place Oxton	Flat 4 11 Ashville Road Birkenh ead	Underhill Hill Top Lane Gayton
40 Kenilworth Road Egremont	10 Grosvenor Place Claughton	Flat 3 83 Egerton StreeEt P03 New Brighto n	72 Derby Road Tranmere
2 Kinglake Road Egremont	75 Holt Hill Tranmere	Flat 1 59 Wright Street Egremo nt	Flat 3 26 Park Road South Birkenhead
80 Greenwood Lane Egremont	Flat 1 102 Victoria RoaAd1 Tranmere	47 Whitfor d Road Tranme re	19 Carlton Road Oxton
Top Floor Flat 20 Crescent Road Egremont	148 East Float Quay Dock Road Seacombe	53 Whitfor d Road Tranme re	18 Albemarle Road Seacombe
6 Ripon Street Tranmere	138 East Float Quay Dock Road Seacombe	54 Fountai n Street Tranme re	Flat 20 Royal Court Rock Lane West Rock Ferry
38 Hampden Road Tranmere	41 Priory Wharf Birkenhead	8 Alvanle y Place Birkenh ead	91 Briardale Road Oxton
17 Westbank Road Tranmere	9 Ilchester Road Seacombe	1 Clarenc e Road	The Shieling 60 Pipers Lane Heswall

| ISSUE | 9 JANUARY 2020

40 Kirkland 96 Avenue Home Tranmere Farm Road Woodc hurch 28 76 New Ferry Road New Ferry Castle Street Birkenh ead 69 Corniche Road 7 Port Sunlight Pasture Road Moreto n 3 Shaw Street 19 Wycliff Hoylake e Street Rock Ferry 6 Anstey Close 121 Moreton Gorsefi eld Road Oxton 22 Kingsmead 105 Road South Temple Oxton Road Prento n 109 Mark Rake Flat 2 5 Bromborough Palm Grove Claught on Flat 12 Village 23 Court Village Yelvert Road on Road Tranme re 13B Kings Mount 15 Oxton Downh am Road

	Seacom be	
07 Datarson	Flat 4	The Derch Baby
97 Paterson	Flat 4,	The Porch Raby
Street Birkenhead	140	Road Thornton
	Whetst	Hough
	one	
	Lane	
	Tranme	
	re	
143 East Float	Flat 4 5	Flat 2 18 Queens
Quay Dock Road	Cearns	Road Rock Ferry
Seacombe	Road	noud nook reny
Jeacombe	Oxton	
	Oxton	
23 Kenilworth	62	44 Harrowby Road
Road Egremont	Westbo	Tranmere
	urne	
	Road	
	Birkenh	
	ead	
Flat, 102 Vittoria	Flat 2	105 St David Road
Street	37	Eastham
Birkenhead	Grange	Eastham
Dirkeimedu	MounE	
	t PO4	
	Birkenh	
	ead	
71 Poulton Road	35	32 Berwick Avenue
Seacombe	Edith	Eastham
	Road	
	Seacom	
	be	
Flat 5 Royal Court	63A	32 Rowson Street
Rock Lane West	Poulton	New Brighton
		New Bilgiton
Rock Ferry	Road	
	Seacom	
	be	
20 Sunfield Road	380	Flat 6 45 Bidston
Moreton	Laird	Road Oxton
	Street	
	Birkenh	
	ead	
62 Faversham	Flat 5	Flat 11 The Kings
Way Rock Ferry	22	Gap Hoylake
way nock i city	Tapestr	Gap Hoylake
	y CordEo	
	GardEe	
	PnOs5	
	Birkenh	
	ead	

\GLOBAL\EUROPE\MANCHESTER\JOBS\2700001270539-00 WIRRAL PLANNING POLICY SUPPORTI03 EMPTY HOMES\TASK 2/REPORT\TASK 2 REPORT DRAFT FOR ISSUE WITH APPENDICES ISSUE DOCX

Tranme re 7 Sandcliffe Road 11 Wallasey Village Brambl ewood Close Noctor um Flat B 7 Alpha 46 Drive Rock Woodvi lle Road Oxton 84A Seabank Flat A 66 Road Egremont Balls Road 14 Felicity Grove 114 Moreton Telegra ph Road Heswall First 16c Cumberland Road New Floor Brighton Flat, 12 Slatey Road Oxton 12 Oakridge Road Flat 2 Bromborough 55 The Woodla ndAs1 Tranme re First Floor Flat 2 1 Beresford Road Willmer Oxton Road Tranme re 33 Highfield 45 Grove Rock Ferry Welling ton Road New Brighto n

Flat 4 43	130	151 New Chester
Brougham	Conwa	Road New Ferry
RoEaPd03	y Street	
Seacombe	Birkenh	
	ead	
Top Flat, 14	Bedsit	52 Frobisher Road
Wellington Road	1 130	Leasowe
Oxton	Conwa	
	у	
	StreEeP	
	t 5	
	Birkenh	
	ead	
6 Brinsworth	Bedsit	13 Elm Terrace
House Grosvenor	2 130	Hoylake
Road Claughton	Conwa	
	У	
	StreEeP	
	t 5	
	Birkenh	
Elat A 22 King	ead Bedsit	36 Elm Avenue
Flat A 22 King Street Egremont	3 130	Upton
Street Egremont	Conwa	opton
	y	
	StreEeP	
	t 5	
	Birkenh	
	ead	
34 Rudgrave	Bedsit	26 Arkwood Close
Square Egremont	4 130	Bromborough
	Conwa	
	y Chuo Eo D	
	StreEeP t 5	
	Birkenh	
	ead	
115 Priory Wharf	Bedsit	7 Priory Wharf
Birkenhead	5 130	Birkenhead
	Conwa	
	У	
	StreEeP	
	t 5	
	Birkenh	
	ead	
9 Lever Avenue	128	18 School Lane
Seacombe	Hindert	Meols
	on	
	Road	
	Tranme	
	re	

VIGLOBALEUROPEMANCHESTERJOBS/270000/270539-00 WIRRAL PLANNING POLICY SUPPORTIO3 EMPTY HOMES/TASK 2 REPORT/TASK 2 REPORT DRAFT FOR ISSUE WITH APPENDICES ISSUE DOCX

1 Longfield Close	Flat 1
Greasby	Holmes
	Court
	MeAr1li
	n Road
	Oxton
8 Ferndale	38
Avenue Frankby	Kirkway
	Greasb
	У

89 Briardale Road	Hillview
Oxton	10
	Broad
	Lane
	Heswall

25 Priory Road	8 Steel
Seacombe	Avenue
	Liscard

34 Guildford	19a
Street Egremont	Upton
	Road
	Moreto
	2

3 Hilton Grove	8
West Kirby	Dundon
	ald
	Street
	Birkenh
	ead

Flat B
64 Balls
Road
Oxton

n

319 Wheatland	174	14 Dawson Avenue
Lane Seacombe	Rodney	Birkenhead
	Street	
	Tranme	
	re	
26 Patten Street	12	52 Sandridge Road
Birkenhead	Napier	New Brighton
	Road	
	New	
	Ferry	
Flat 1 43	Flat 3	120 Norwood Road
Brougham	33	Poulton
RoEaPd03	Hamilt	
Seacombe	on	
	SquEar	
	Pe05	
	Birkenh	
47 Abuse Starst	ead	12 Cambridge Deed
17 Alwen Street Birkenhead	30 Larch	13 Cambridge Road
Birkenneau	Grove	Bromborough
	Bidston	
	Blaston	
Flat 2 1 John	1	Barnston Towers
Street	Bedfor	Mansion Flat 5 10
Birkenhead	d	Barnston
	Avenue	ToweCrsH
	Rock	
First Floor Flat, 14	Ferry Flat 2	50 Derwent Road
Wellington	175	Higher Bebington
RoOaxdton	Bedfor	inglier Debington
	d	
	RoaEdP	
	05 Rock	
	Ferry	
Flat 3 7 Euston	5	91 Quarry Avenue
Grove	Watson	Bebington
Birkenhead	Court	
	Argyle	
	Street	
	Birkenh	
62 Priory Wharf	ead 56 Holt	56 Dalmorton Road
Birkenhead	Road	New Brighton
Birkennedu	Tranme	New Brighton
	re	

95 Beaconsfield Dromor Road New Ferry e Fleck Lane Newton CH48 1LB 18 4 Acuba Grove Tranmere Clarem ont Road West Kirby Flat 3, The 88 Grange, 506 Old Rodney Chester Road, Street Rock Ferry Tranme re Ganilly 9 Gayton 92 ParkwaAy1 Church Gayton Road Bebingt on Bergblick Cottage 94 Drive EaAs1t Gorsefi Gayton eld Road Oxton 1 The Beeches 6 High **Highfield South** Mount Rock Mount Avenue Heswall 839 Borough Flat 3A Road Tranmere 13 Alexan dra RoAad1 Birkenh ead 40 Heathdale Somerv Manor Heath ille The Road Bebington Moorin gs Heswall CH60 9JU

10 Brimstage	13	30 Vicarage Grove
Street Oxton	Lever	Egremont
	Terrace	
	Tranme	
	re	
42 Mulberry Road	23 Park	53 Lea Road
Rock Ferry	Road	Egremont
	Poulton	
	HMP1	
Flat 3 44	St	Flat 1 1B Sandon
Waterloo	Margar	Road Egremont
RoaEdP03 New	ets	
Brighton	Sisters	
	Of	
	Charity	
	Mersey	
	Lane	
Flat 2 44	South 29	Flat 2.19 Oueons
Waterloo	Liversid	Flat 3 18 Queens Road Rock Ferry
RoaEdP03 New	ge	Road Rock Ferry
Brighton	Road	
Brighton	Tranme	
	re	
	HMT1	
Flat 1 44	18a	52 King Street
Waterloo	Grange	Egremont
RoaEdP03 New	Mount	-
Brighton	Birkenh	
	ead	
	SL01	
Ground Floor	20	9 Parkbridge Road
Front, 14	Shaw	Tranmere
Wellington Road	Street	
Oxton	Tranme	
	re SL01	
Ground Floor	6 The	73 Circular Drive
Rear, 14	Lindens	Greasby
Wellington Road	Alfred	
Oxton	Road	
	SL01	
	Oxton	
9 St Elmo Road	117	Ground Floor Flat 1
Egremont	Grange	South Road West
	Road	Kirby
	West	
	Birkenh	
	ead	
	SL01	

170 Leasowe 2A Road Wallasey Woodfi Village eld Road Bebingt on 457 Woodchurch 31 **Road Prenton** Rathmo re Road Oxton 4 Crosfield Road Flat 1 Poulton 78 Victoria Road New Brighto n 52 Geneva Road Flat 2 Seacombe 78 Victoria Road New Brighto n 103 Paterson 146 Street Mill Birkenhead Park Drive Eastha m 4 Claughton Place Flat 5 Birkenhead 55 The Woodla ndAs1 Tranme re Flat 184 Borough 7 RoaEdP04 Grange Seacombe Place Birkenh ead 57 Harrowby Greenfi Road Tranmere elds West Grove Heswall CH60 0DR

36C Liscard Road	Flat 5 3	First Floor Flat 1
Egremont	Alexan	South Road West
	dra	Kirby
	RoaSdL	
	01	
	Birkenh	
	ead	
Flat 1 2 Hinderton	82	72 Acre Lane
Road Tranmere	Westbo	Bromborough
	urne	
	Road	
	Birkenh	
	ead	
	SL01	
Flat 3 2 Hinderton	Flat 7,	142 Rodney Street
Road Tranmere	140	Tranmere
	Whetst	
	one	
	Lane	
	Tranme	
	re SL01	
29 Townsend	71	141 Hinderton
Street Bidston	Whitfor	Road Tranmere
	d Road	
	Tranme	
	re SL02	
68 Bidston Road	6	3 Aigburth Grove
Oxton	Harrow	Moreton
Children -	by	
	Road	
	Tranme	
	re SL02	
Flat 4 31	7 Hood	Flat 3 6 Salisbury
Devonshire	Street	Road New Brighton
REoaPd03 Oxton	Poulton	Nous New Digition
	SL03	
	5205	
17 Ethel Road	14	4b Shrewsbury
Seacombe	Liscard	Road West Kirby
	Road	,
	Seacom	
	be SL03	
17 Cole Street	Flat 1	Flat 20, The Links
Birkenhead	18 King	Howbeck Road
	Street	Oxton
	SL04	
	Egremo	
	nt	

52 Harrowby Road Tranmere	Flat 2 14 Rock Lane WAes1t Rock
5 Dundonald Street Birkenhead	Flat 3 14 Rock Lane WAes1t Rock
34 Water Street Birkenhead	Flat 1 14 Rock Lane WAes1t Rock
44 Argyle Street South Tranmere	142 Bounda ry Road Bidston
Flat 4 56-58 Market StrEeePt05 Birkenhead	23 Felicity Grove Moreto n
54 Holt Hill Tranmere	Pisces Takeaw ay 35- 37 Milner RoaAd1 Heswall
Flat 3 56-58 Market StrEeePt05 Birkenhead	70 Charlot te Road Egremo nt
16 Water Street Birkenhead	18 Carnsd ale Road Moreto n

Flat 3 43 Brougham RoEaPd03 Seacombe	7 St Elmo Road Egremo nt SLO4	12 Lea Road Egremont
34 Patten Street	22	27A Egremont
Birkenhead	Church	Promenade
	Garden	Egremont
	S	ç
	Egremo	
	nt SL04	
19 Wycliffe Street	9 St	Flat 4 17 Alexandra
Rock Ferry	Lucia	Road Birkenhead
	Road	
	Egremo	
	nt SL04	
25 Jessamine	111 5204	Flat 6 17 Alexandra
Road Tranmere		Road Birkenhead
Noud Hummere		Node Birkelmede

20 Elmswood Road Tranmere

19 Brownlow Road New Ferry

> 8 Osborne Road New Brighton

25 Morley Avenue

Birkenhead

Vacant Shop 63

94 Craven Street

Birkenhead

StreeHtMB1 Birkenhead

Brassey

18 Trentham Road Poulton 169 Berkeley Court Childwall Green Woodchurch

28 Rockville Street Rock Ferry

57 Palatine Road Seacombe

| Issue | 9 January 2020

\GLOBAL\EUROPE\MANCHESTER\JOBS\270000\270539-00 WIRRAL PLANNING POLICY SUPPORT\03 EMPTY HOMES\TASK 2REPORT\TASK 2 REPORT DRAFT FOR ISSUE WITH APPENDICES ISSUE DOCX

1 Water Street	63A
Birkenhead	Welling
	ton
	Road
	New
	Brighto
	n
37 Napier Road	34
New Ferry	Agnes
	Grove
	Liscard
22 Caerwys	Flat 1
, Grove Tranmere	12
	Kings
	Mount
	Oxton
12 Hawarden	131
Avenue	Elmswo
Birkenhead	od
	Road
	Tranme
	re
11 Radnor Place	863
Birkenhead	Corpor
	ation
	Road
	Birkenh
	ead
Flat 122 Oxton	27
RoadSL01	Falklan
Birkenhead	d Road
	Egremo
	nt
43 Grange Mount	96A
Birkenhead	Grange
	Road
	West
	Birkenh
	ead
	SL01
Flat 1 17	Flat 1
Alexandra	37
RoSadL01	Oxton
Birkenhead	Road
	SL01
	Birkenh
	ead
Flat 11 Grange	Flat 6
MounSt	123 -
Birkenhead	125

376 Laird Street Birkenhead

12A King Street Egremont

> 29 Bayswater Road Wallasey Village

1 Holborn Hill Tranmere

> 539 Price Street Birkenhead

9 Harlech Street Seacombe

4 Carr House Lane Moreton

> 2A Grove Road Hoylake

3 Mostyn Street Poulton

Flat 15, Dures Court 8 Park Road West Claughton

2 Compass Court North Drive

| Issue | 9 January 2020

\GLOBALEUROPE\MANCHESTERUOBS\270000\270539-00 WIRRAL PLANNING POLICY SUPPORT\03 EMPTY HOMES\TASK 2REPORT\TASK 2REPORT\TASK

	SL01
	Grange
	2
104 Harrowby	17
Road Tranmere	Harrow
	by
	Road
	South
	Tranme
	re SLO2
31 Walker Place	53
Tranmere	Harrow
	by
	Road Tranme
	re SL02
106 Harrowby	62
Road Tranmere	Church
Nodu Hammere	Road
	Tranme
	re SL02
115 Elmswood	8
Road Tranmere	Harrow
	by
	Road
	Tranme
	re SL02
41 Fountain	107
Street Tranmere	Elmswo
	od
	Road
	Tranme
	re SLO2
142 Harrowby	75
Road Tranmere	Harrow
	by Road
	Tranme
	re SLO2
58 Harrowby	61
Road Tranmere	Harrow
	by
	Road
	Tranme
	re SL02
43 Whitford Road	97 Bell
Tranmere	Road
	Egremo
	nt SL03
70 Harrowby	96 Bell
Road Tranmere	Road

14A Claughton Firs Oxton

12 Howbeck Close Oxton

> 56 Birch Road Oxton

126 Harrowby Road Tranmere

69 Gotham Road Spital Flat 5 17 Alexandra Road Birkenhead 38 Nursery Close Oxton 26 Anderson Close Irby Flat 1 Dures Court Park Road West 23 Bertram Drive Meols 263 Spital Road Bromborough 42 St Andrews **Road Bebington** 41 Lower Green Woodchurch 73 Harrowby Road Tranmere 47 Talbot Court Village Road Oxton Flat 11 15 Lawrence Court **Highfield South**

| Issue | 9 January 2020

\GLOBAL\EUROPE\MANCHESTER\JOBS\2700001270539-00 WIRRAL PLANNING POLICY SUPPORTI03 EMPTY HOMES\TASK 2/REPORT\TASK 2 REPORT DRAFT FOR ISSUE WITH APPENDICES ISSUE DOCX

	Egremo
	nt SL03
116 Harrowby	53
Road Tranmere	Brough
	am
	Road
	Seacom
	be SL03
117 Elmswood	Flat 2
Road Tranmere	59
	Wright
	StreetS
	L04
	Egremo
	nt
124 Derby Road	15A
Tranmere	Kinglak
	e Road
	Egremo
	nt SLO4
56 Harrowby	Flat 34
Road Tranmere	Derby
	Road
	T1
	Tranme
	re
20 Florence Road	
Seacombe	

65A Poulton Road Seacombe Flat 1 1 Hood Street Poulton 33 Florence Road Seacombe 41 Edith Road Seacombe 49A Poulton Road Seacombe 75 Brougham Road Seacombe 36 Ilchester Road Seacombe 35 Mainwaring Road Seacombe 78 Trafalgar Road Egremont Flat 1 70 King Street Egremont 24 Wright Street Egremont

Appendix E

Future Housing Trajectory Potential for Double Counting Analysis

2020 to 2035

E1 Double Counting Analysis on Future Housing Trajectory

	0 -5 Years		6 - 10 Y	ears	10 - 15	Years		
Housing Trajectory	General Housing Wirral Waters - Legacy (SHLAA 2081)	Empty Homes X	General Housing SHLAA 0753 Wirral Waters - Marina View	Empty Homes X	General Housing SHLAA 0755 Wirral Waters - Vittoria Studios	Empty Homes X	Key:	Potential for Empty Homes overla
	Wirral Waters - Tower Road Roundabout (SHLAA 2080)		SHLAA 0755 Wirral Waters - Vittoria Studios		SHLAA 0753 Wirral Waters - Marina View		x	Empty Homes locations cannot be future, therefore considerations to ensure no double counting in t
	Wirral Waters - Belong (SHLAA 2079)		Wirral Waters - Legacy (SHLAA 2081)		SHLAA 0754 Wirral Waters - Sky City			
	Wirral Waters - Urban Splash (SHLAA 2078 - Phase 1)		Wirral Waters - Tower Road Roundabout (SHLAA 2080)		SHLAA 1620 Car Park, West of 22 Lorn Street, Birkenehad			
	Wirral Waters - Urban Splash (SHLAA 2078 - Phases 2 to 4)		Wirral Waters - Urban Splash (SHLAA 2078 - Phases 2 to 4)		SHLAA 2002 Duncan Street Car Park, Hamilton Square, Birkenhead			
	Wirral Waters - Urban Splash (SHLAA 2082)		Wirral Waters - Urban Splash (SHLAA 2082)		SHLAA 2014 Conway Building, Conway Street, Birkenhead			
	SHLAA 0424 Europa Boulevard Car Park, Birkenhead		SHLAA 0754 Wirral Waters - Sky City		SHLAA 2013 Hamilton Building, Conway Street, Birkenhead			
	SHLAA 1827 Foxfield School, Moreton		SHLAA xxxx Europa Pools		SHLAA 4078 Hind Street, Tranmere			
	SHLAA 1610 Land at Civic Way, Bebington		SHLAA xxxx Vue Cinema		SHLAA 0752 Land at Woodside, Chester Street, Birkenhead	-		

erlap

t be allocated in the ns will have to be made in the future **SHLAA 2008 Moreton Family** Centre, Pasture Road SHLAA 2007 Pasture Road, Moreton SHLAA 1974 Eastham Youth Centre, Lyndale Avenue SHLAA 2023 Wallasey Town Hall South Annexe, Egremont SHLAA 2022 Wallasey Town Hall North Annexe, Egremont SHLAA 1864 Municipal Offices, Liscard **SHLAA 2010** Knutsford Road, Moreton SHLAA 1665 Former Rock Ferry High School, Ravenswood Avenue SHLAA 0475 South of 6 to 36 New Street, Seacombe

SHLAA 1472 Former Fernleigh Care Home, Leasowe SHLAA 0424 Europa Boulevard Car Park SHLAA 2026 Treasury Building, Cleveland Street, Birkenhead SHLAA 0956 West of The Crown PH, Europa Boulevard SHLAA 0957 South of Conway Park, Europa Boulevard SHLAA 2023 Wallasey Town Hall South Annexe, Egremont SHLAA 2036 Elgin Way Car Park, Birkenhead SHLAA 2008 Moreton Family Centre, Pasture Road SHLAA 2007 Pasture Road, Moreton SHLAA 2069 Hinson Street Car Park SHLAA xxxx Pilgrim Street Arts

and Drama

Birkenhead

Centre,

| Issue | 9 January 2020

SHLAA 1850 Former Lyndale School, Eastham

SHLAA 2034 Land at Delamere Avenue, Eastham

SHLAA 2035 Rear of Paton Close, West Kirby

SHLAA 0766

Former Greenacres Court, Beechwood SHLAA 0557 Land at Beaufort Road, Birkenhead

SHLAA 2068 East of Typhoo, Moreton

SHLAA 2006 Rear of Gibson House, Maddock Road, Egremont

SHLAA 0744

Fender Farm, Moreton

SHLAA 3095 Greenfield Estate, Grange Road, West Kirby

SHLAA 2005 Gibson House, Seabank Road, Egremont SHLAA 2016 Wilbraham Street Public Car Park, Birkenhead SHLAA 1908 Arrowe Hill Primary School, Woodchurch SHLAA 1665 Former Rock Ferry High School, Ravenswood Avenue SHLAA 1472 Former Fernleigh Care Home, Leasowe SHLAA 4079 Woodhead Street Public Car Park, New Ferry SHLAA 4080 Former 56 to 66 Bebington Road and Olinda Street Public Car Park, New Ferry SHLAA 1833 43 Bebington Road, New Ferry SHLAA 4078 Hind Street Regeneration Area, Tranmere SHLAA 0752

Woodside Regeneration Area, Chester Street, Birkenhead SHLAA 0478 Former Rose Brae, Church Street, Birkenhead

| Issue | 9 January 2020

SHLAA 4072 Trafalgar Garage Service Station, Gardens Road, Bebington

SHLAA 1832 Rock Station PH, 9-11 Highfield Road, Rock Ferry

SHLAA 0916 Land at Grange Hill Farm, West Kirby

SHLAA 4074 Pensby Hall Residential Home, Pensby Road, Pensby

SHLAA 4014 Stirrup PH, Upton

SHLAA 0725 William Dodds Builders Merchants, Bermuda Road, Moreton

SHLAA 0689 Gladstone Liberals, Dial Road, Tranmere

SHLAA 1171 Egerton Street Playground, New Brighton SHLAA 2042 1 to 11 Ashton Court, West Kirby

SHLAA 2043 12 to 22 Ashton Court, West Kirby SHLAA 2068 East of Typhoo, Moreton

SHLAA 0744 Fender Farm, Moreton

SHLAA 3095 Greenfield Estate, Grange Road, West Kirby SHLAA 0557 Land at Beaufort Road, Birkenhead

SHLAA 4071 Kingsmead School, Meols

SHLAA 2047 215 to 223 Wallasey Village

SHLAA 0651 Rear of The Lighthouse PH, Wallasey Village

SHLAA 3042 Rear of Majestic Wine, Column Road, West Kirby

SHLAA 1109 274 Irby Road, Irby

Wirral Business Park, Arrowe Brook Road, Upton (Bellway)

| Issue | 9 January 2020

VIGLOBALLEUROPEIMANCHESTERVOOBS/270000/270539-00 WIRRAL PLANNING POLICY SUPPORT/03 EMPTY HOMES/TASK 2REPORT/TASK 2 REPORT DRAFT FOR ISSUE WITH APPENDICES ISSUE.DOCX

SHLAA 3029 SHLAA 2050 Silverdale Medical Clatterbridge Centre, Heswall SHLAA 0218 Former 65 to 67, Woodchurch Road, Prenton SHLAA 1301 Adjacent 1 Cholmondeley Road, West Kirby SHLAA 1409 22A Shaw Street, Hoylake Wirral Business Park, Arrowe Brook Road, Upton (Bellway) SHLAA 2050 Clatterbridge Hospital SHLAA 2072 Vacant Land at Croda, Bromborough SHLAA 0756 Former Northern Case Supplies, Birkenhead Road, Seacombe SHLAA 0769 Land at Kelvin Road, Seacombe

Hospital SHLAA 2072 Vacant Land at Croda, Bromborough SHLAA 0756 Former Northern Case Supplies, Birkenhead Road, Seacombe SHLAA 0769 Land at Kelvin Road, Seacombe

| Issue | 9 January 2020

VIGLOBALEUROPE/MANCHESTERJOBS/270000/270539-00 WIRRAL PLANNING POLICY SUPPORTI03 EMPTY HOMES/TASK 2/REPORT/TASK 2 REPORT DRAFT FOR ISSUE WITH APPENDICES ISSUE.DOCX