

Areas affected by coastal

Flood zone 3 Flood zone 2

change

Source protection zone

Core theme 4. Historic

importance

Cheshire historic

characterisation

Scheduled monument

Site of archaeological

Conservation area

Ancient Fieldscapes

C20th Fieldscapes

Communications

Non-improved Land

Industry

Ornamental

Recreation

Settlement

Woodland

Water Bodies

Core theme 5. Greenspace

--- Public Right of Way

Open country

Open space

Golf course

Registered common land

Broadleaved woodland

Arable and horticulture

Supra-littoral sediment

Improved grassland

Neutral grassland

Acid grassland

Heather

Saltwater

Freshwater

Littoral rock

Saltmarsh

Suburban

Urban

Littoral sediment

Country park

storage

**Core Theme 6. Carbon** 

Post Medieval Fieldscapes

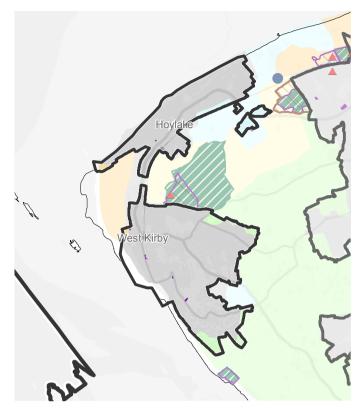
Listed building

River Waterbody

2

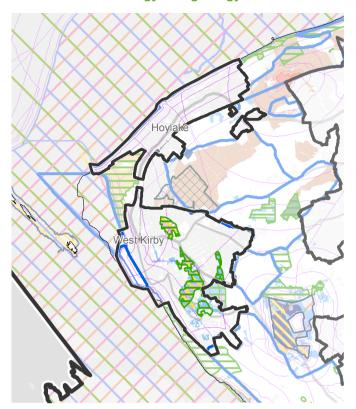
3

Core Theme 1. Land, soils, minerals and waste sites



Core Theme 4. Landscape and cultural heritage assets

Core Theme 2. Ecology and geology assets



Core Theme 3. Water and coastal environment assets

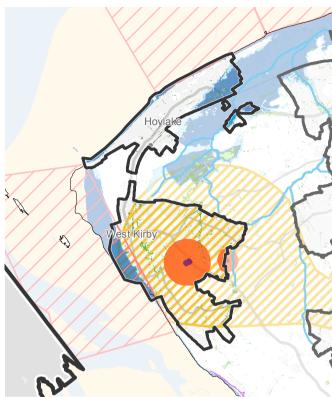
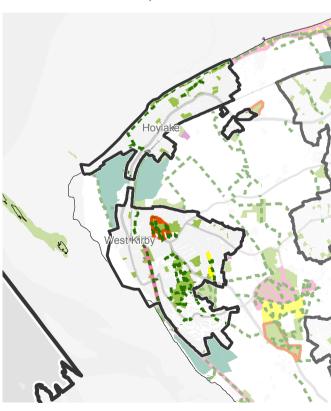


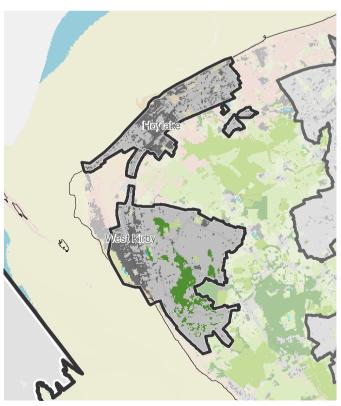
Figure 13.9 Environmental constraints around



Core Theme 5. Green space and recreation assets



Core Theme 6. Carbon storage assets




Local Nature Reserve Local Wildlife Site Potential Local Wildlife Site Local Geological Site Ramsar Special Area of Conservation Special Protection Area Site of Special Scientific Interest SSSI Impact Risk Zone -Residential Open mosaic habitat **Priority Habitat Inventory (PHI)** Coastal and floodplain grazing marsh Coastal saltmarsh Coastal sand dunes Deciduous woodland Good quality semi-improved grassland Lowland dry acid grassland Lowland heathland Lowland meadows

Core theme 3. Water

Bathing water

water (3.3%)

Risk of flooding from surface



Map scale 1:79,500 @ A3