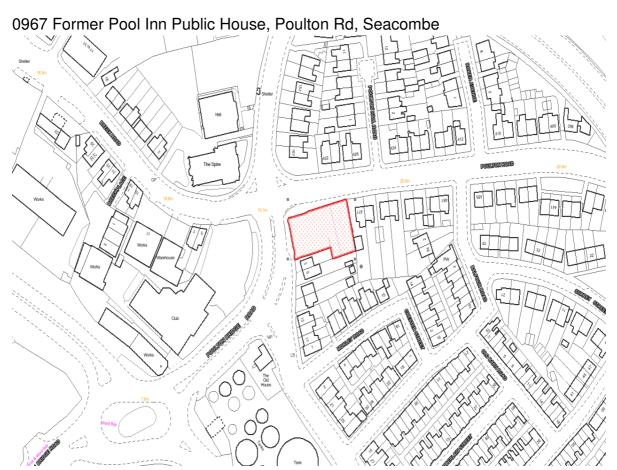
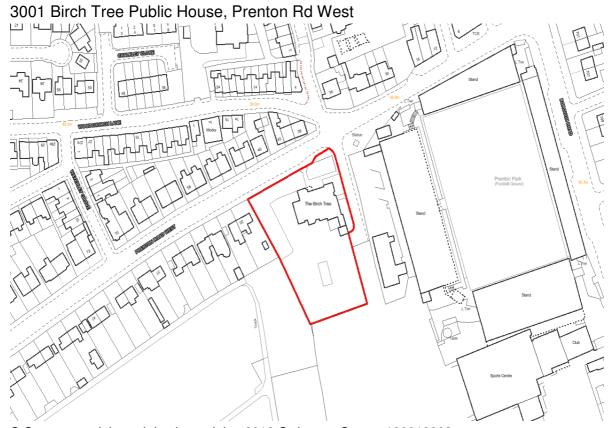
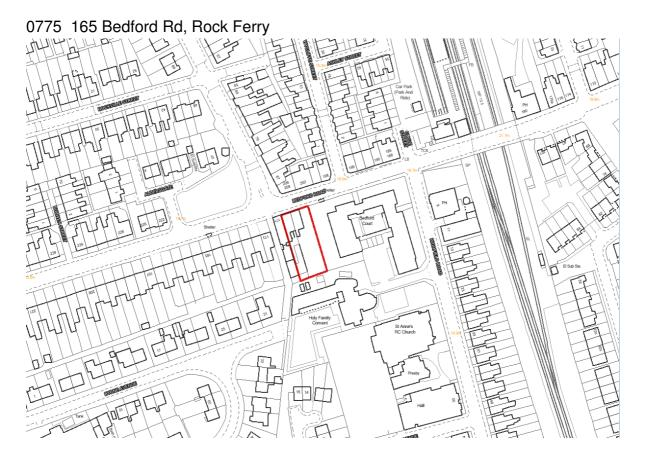
Title	Site Area ha	Min Net Dwellings	Easting	Northing
0967 Former Pool Inn Public House, Poulton Rd, Seacombe	0.09	5	330227.55	391086.73
3001 Birch Tree Public House, Prenton Rd West	0.43	8	331282.92	386786.97
0775 165 Bedford Rd, Rock Ferry	0.7	14	332762.47	386559.93
3035 Former Car Park, adj 1 Rock Close, Rock Ferry	0.11	4	332848.03	386922.37
0898 Builders Merchant, 8 Berwyn Drive, Pensby and Thingwall	0.42	11	327026.16	382922.05
3047 Woodville, Raby Rd, Clatterbridge	0.84	8	330692.67	380617.9
3048 Former Victoria Lodge Public House, 81-83 Victoria Rd	0.11	5	331533.33	387822.17
2801 Wirral Waters Legacy, Dock Rd, Seacombe	2.49	536	331434.16	390330.96
2802 Wirral Waters Urban Splash, Dock Rd, Seacombe	1.6	227	331,580.45	390,355.90



© Crown copyright and database rights 2018 Ordnance Survey 100019803



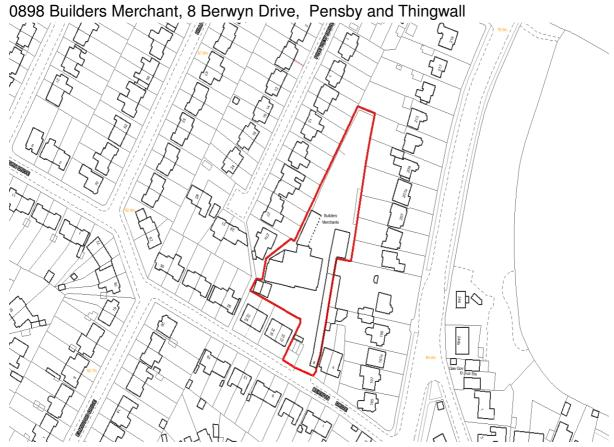
© Crown copyright and database rights 2018 Ordnance Survey 100019803



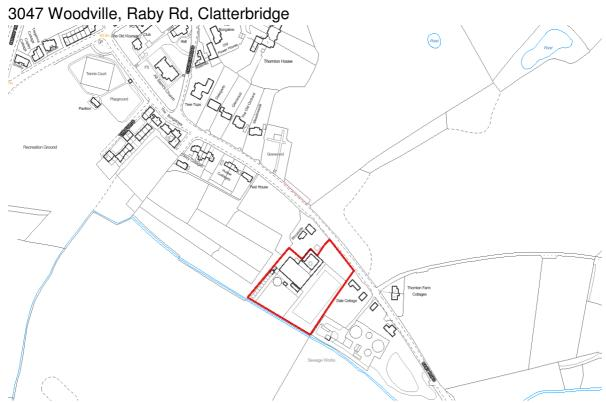
© Crown copyright and database rights 2018 Ordnance Survey 100019803 3035 Former Car Park, adj 1 Rock Close, Rock Ferry



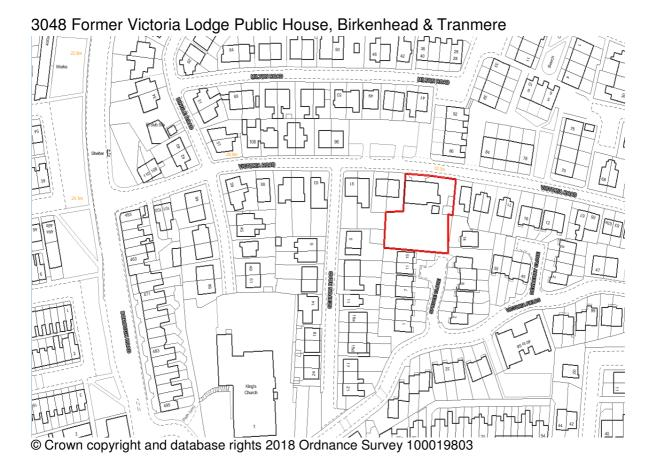
© Crown copyright and database rights 2018 Ordnance Survey 100019803



© Crown copyright and database rights 2018 Ordnance Survey 100019803



© Crown copyright and database rights 2018 Ordnance Survey 100019803



2801 Wirral Waters Legacy, Dock Rd, Seacombe & 2802 Wirral Waters Urban Splash, Dock Rd, Seacombe

