

APPENDIX D – HISTORIC MAPS Donald Insall Associates Ltd, 2009

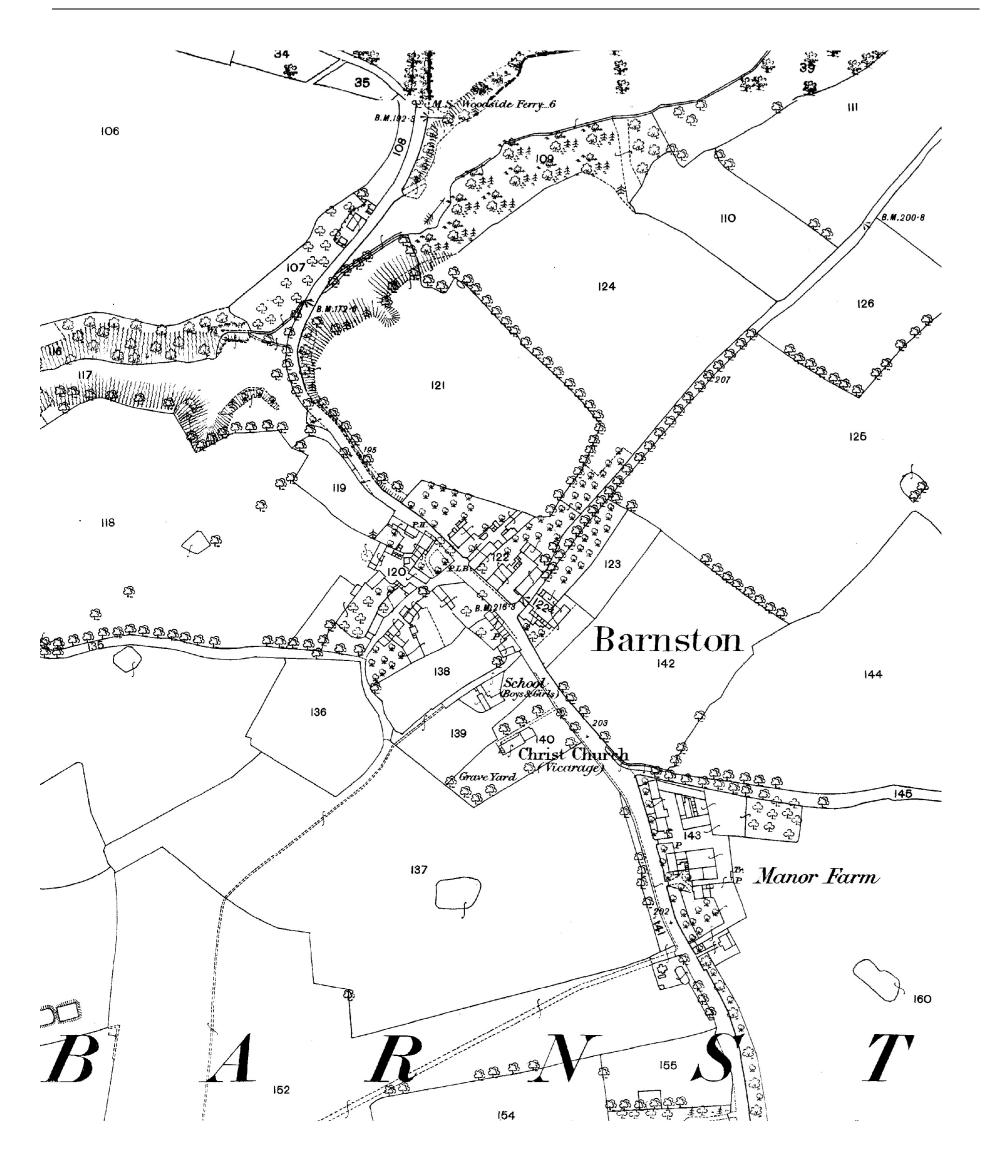
Donald Insall Associates Ltd

Page 6 of 15



### BARNSTON VILLAGE CONSERVATION AREA APPRAISAL AND MANAGEMENT PLAN

APPENDIX D – HISTORIC MAPS – TITHE MAP C. 1840S Donald Insall Associates Ltd, 2007 – Wirral Council 2009

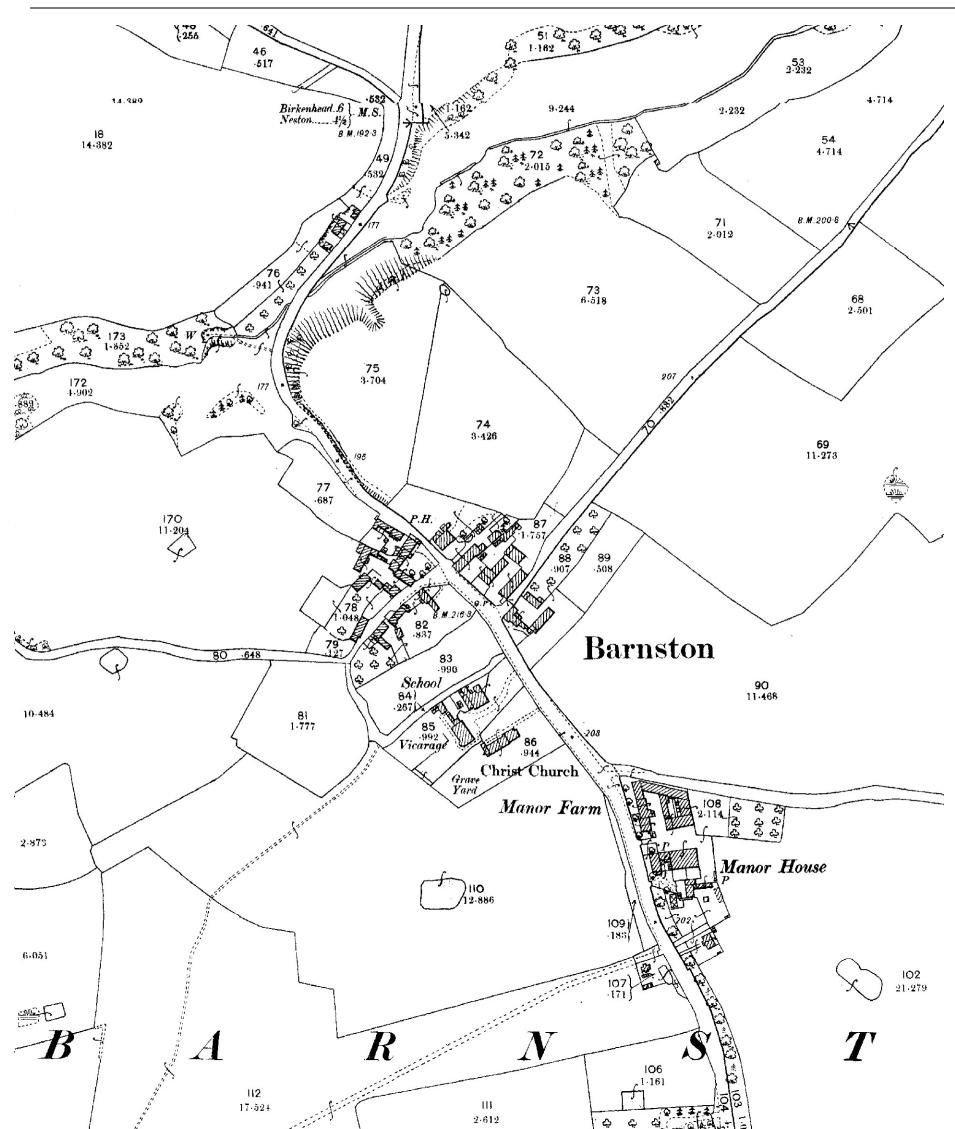


APPENDIX D – HISTORIC MAPS – OS MAP C.1870s Donald Insall Associates Ltd, 2007 – Wirral Council 2009

Donald Insall Associates Ltd

Page 8 of 15

BARNSTON VILLAGE CONSERVATION AREA APPRAISAL & MANAGEMENT PLAN



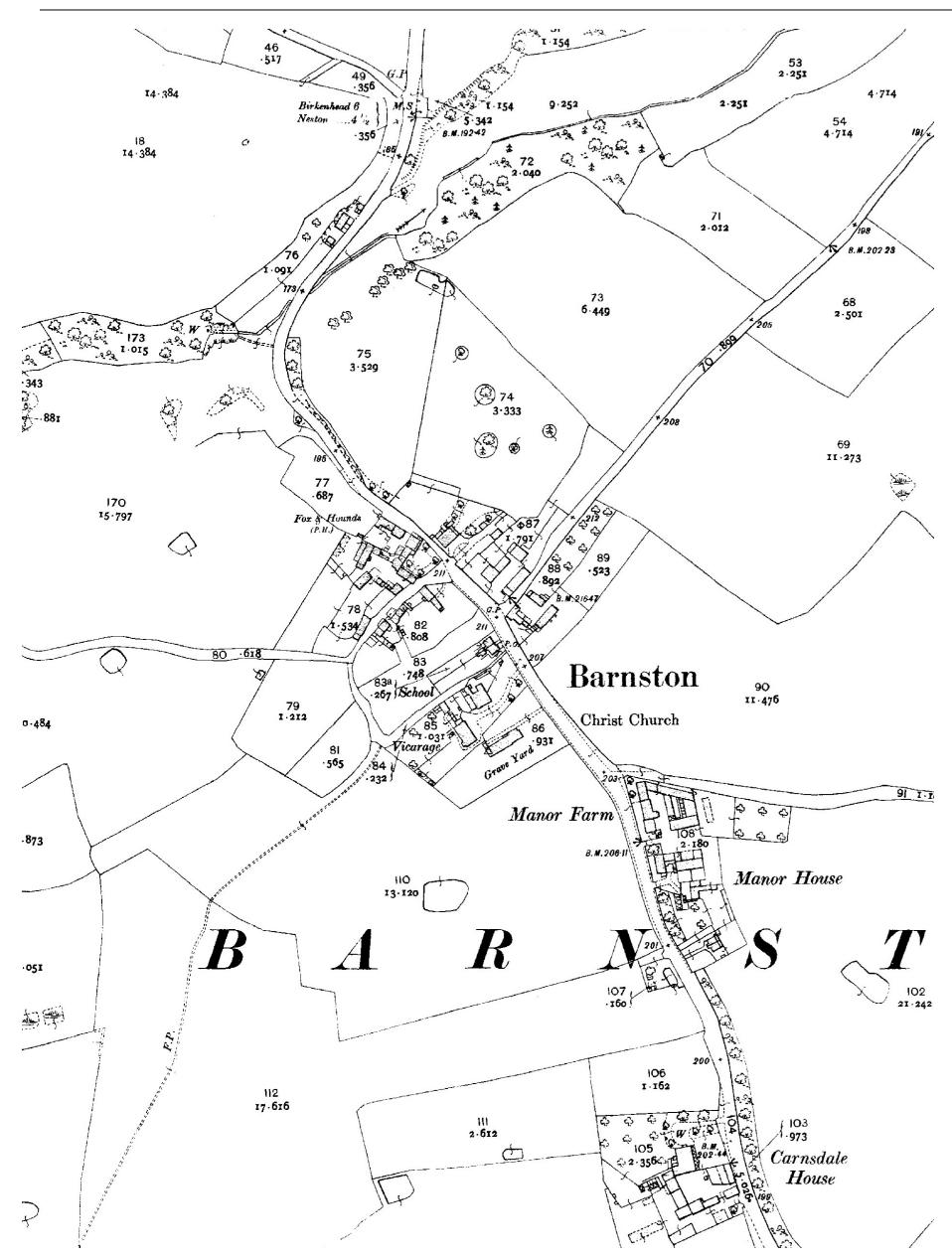


APPENDIX D – HISTORIC MAPS – OS MAP C. 1890S Donald Insall Associates Ltd, 2007 - Wirral Council 2009

Donald Insall Associates Ltd

Page 9 of 15

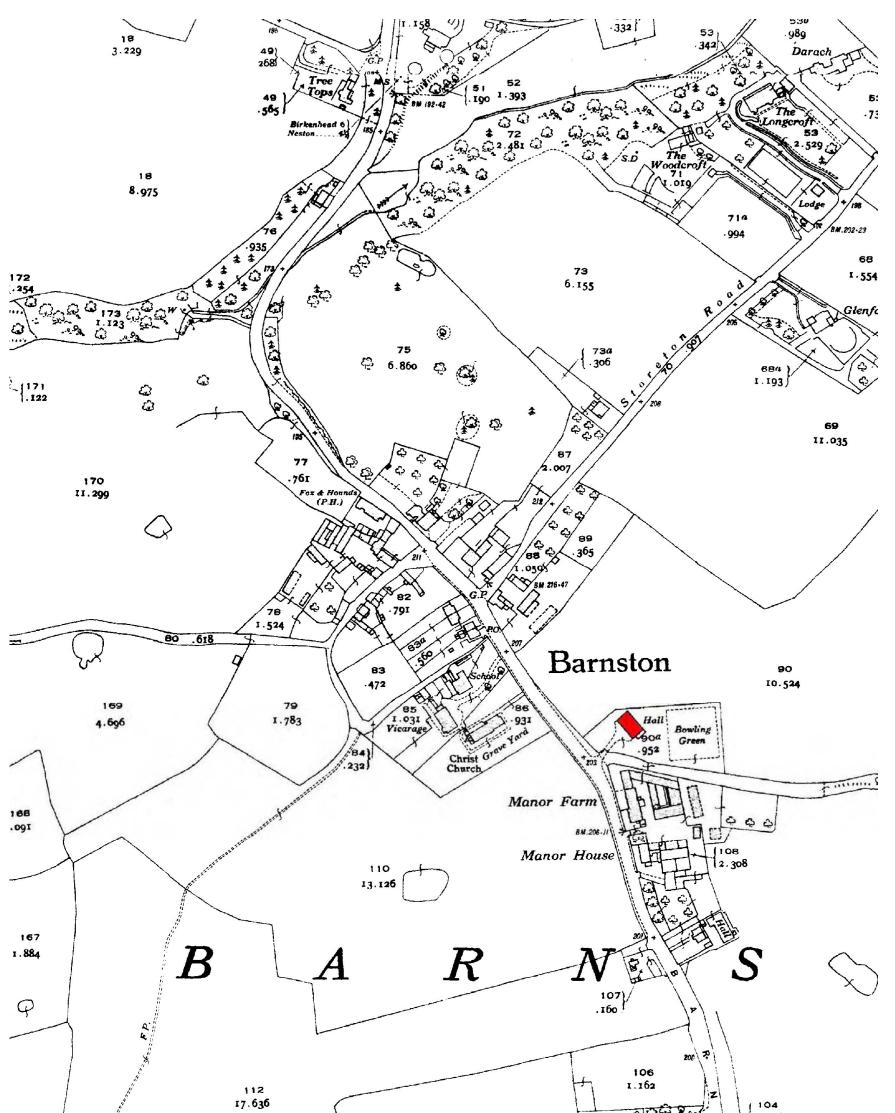
BARNSTON VILLAGE CONSERVATION AREA APPRAISAL & MANAGEMENT PLAN



APPENDIX D – HISTORIC MAPS – OS MAP C. 1910s Donald Insall Associates Ltd, 2007 – Wirral Council 2009

Donald Insall Associates Ltd

Page 10 of 15





APPENDIX D – HISTORIC MAPS – OS MAP C. 1930S Donald Insall Associates Ltd, 2007 - Wirral Council 2009

Donald Insall Associates Ltd

Page 11 of 15